

- Surface Management Source: Bureau of Land Management 2012

Location: U.S.D.A. Forest Service, Southwestern Region, Tonto National Forest, Phoenix, Arizona
 Copies of this map are on file in the office of the Regional Forester, Southwestern Region, Lands, Albuquerque, New Mexico

- Disclaimer: Pending legal description verification

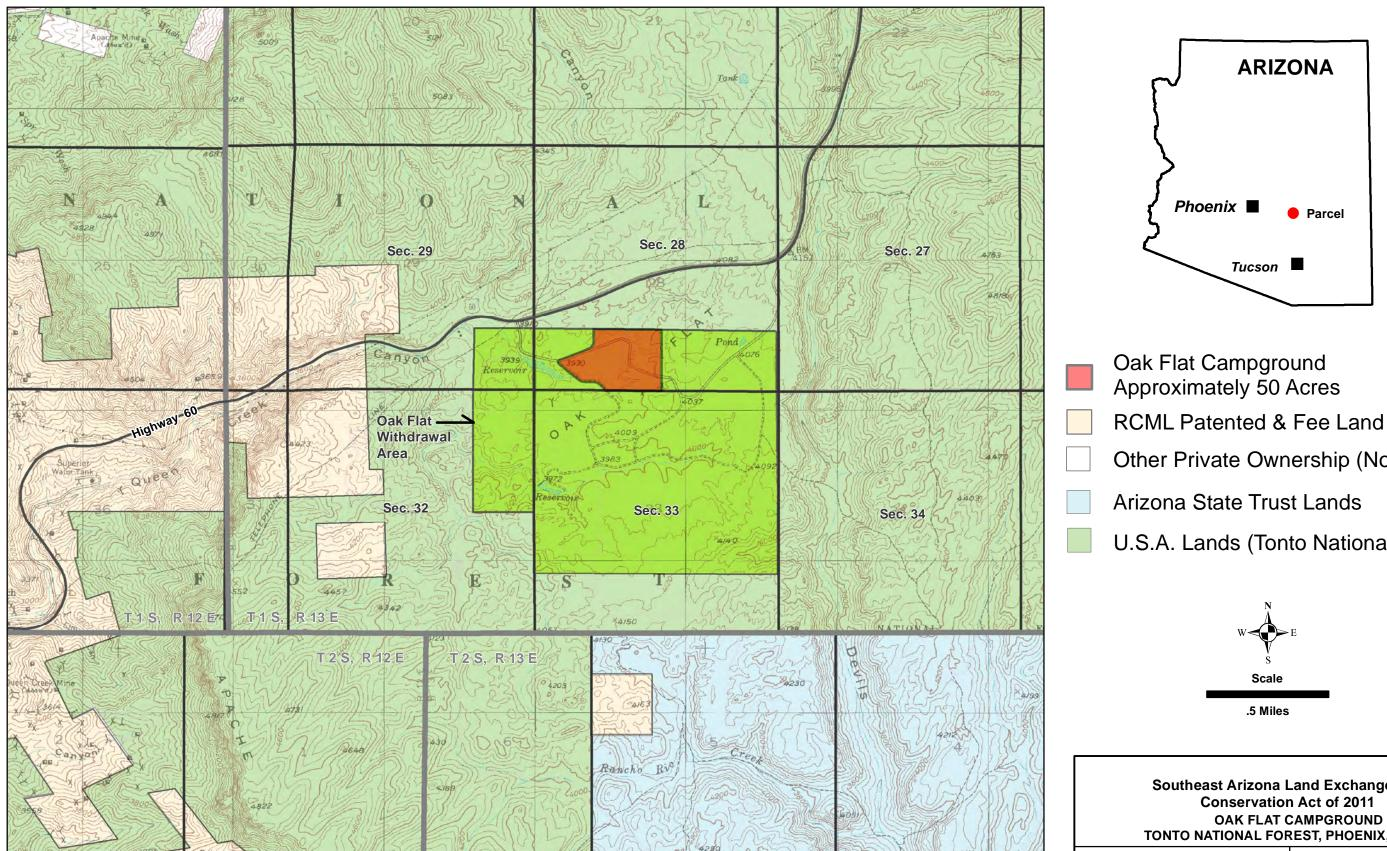
County: PI

USGS 7.5' PICKETPO Page 6 of 12

- Other Private Ownership (No Color)
- U.S.A. Lands (Tonto National Forest)



Southeast Arizona Land Exchange and Conservation Act of 2011 FEDERAL PARCEL - OAK FLAT TONTO NATIONAL FOREST, PHOENIX, ARIZONA	
PINAL	Location: T1S, R13E, Portion of Secs. 28, 29, 31, 32 & Sec. 33; T2S, R12E, Portion of Sec. 1; T2S, R13E, Sec. 6 and Portion of Sec. 7.



- Surface Management Source: Bureau of Land Management 2012

Location: U.S.D.A. Forest Service, Southwestern Region, Tonto National Forest, Phoenix, Arizona
 Copies of this map are on file in the office of the Regional Forester, Southwestern Region, Lands, Albuquerque, New Mexico

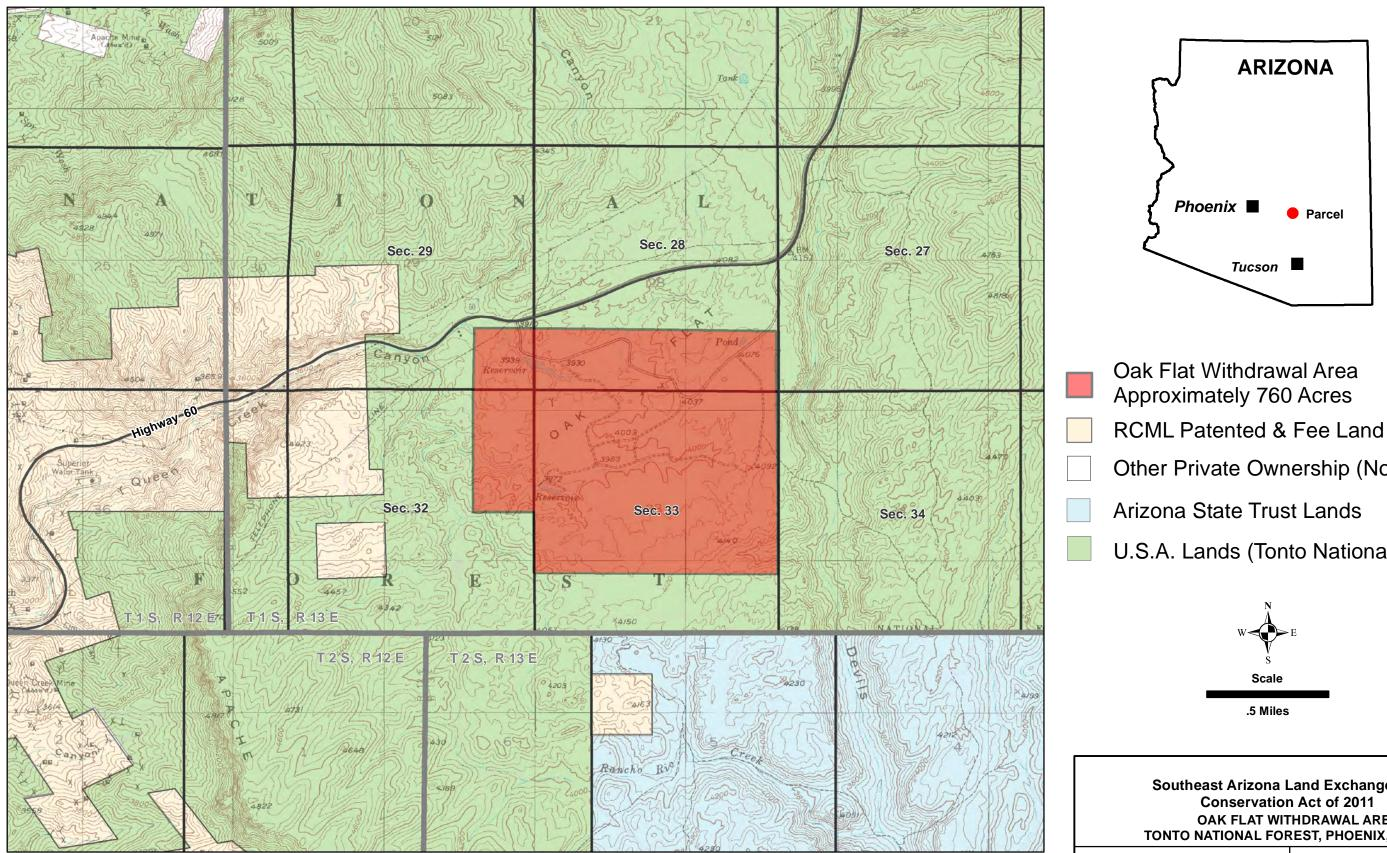
- Disclaimer: Pending legal description verification

- Other Private Ownership (No Color)
- U.S.A. Lands (Tonto National Forest)



# Southeast Arizona Land Exchange and **Conservation Act of 2011** OAK FLAT CAMPGROUND TONTO NATIONAL FOREST, PHOENIX, ARIZONA

County: PINAL	Location: T1S, R13E, Portion of Sec. 28.
USGS 7.5' Quad: SUPERIOR	Date: March, 2011 Revised March 30, 2015



- Surface Management Source: Bureau of Land Management 2012

- Location: U.S.D.A. Forest Service, Southwestern Region, Tonto National Forest, Phoenix, Arizona
  Copies of this map are on file in the office of the Regional Forester, Southwestern Region, Lands, Albuquerque, New Mexico
- Disclaimer: Pending legal description verification

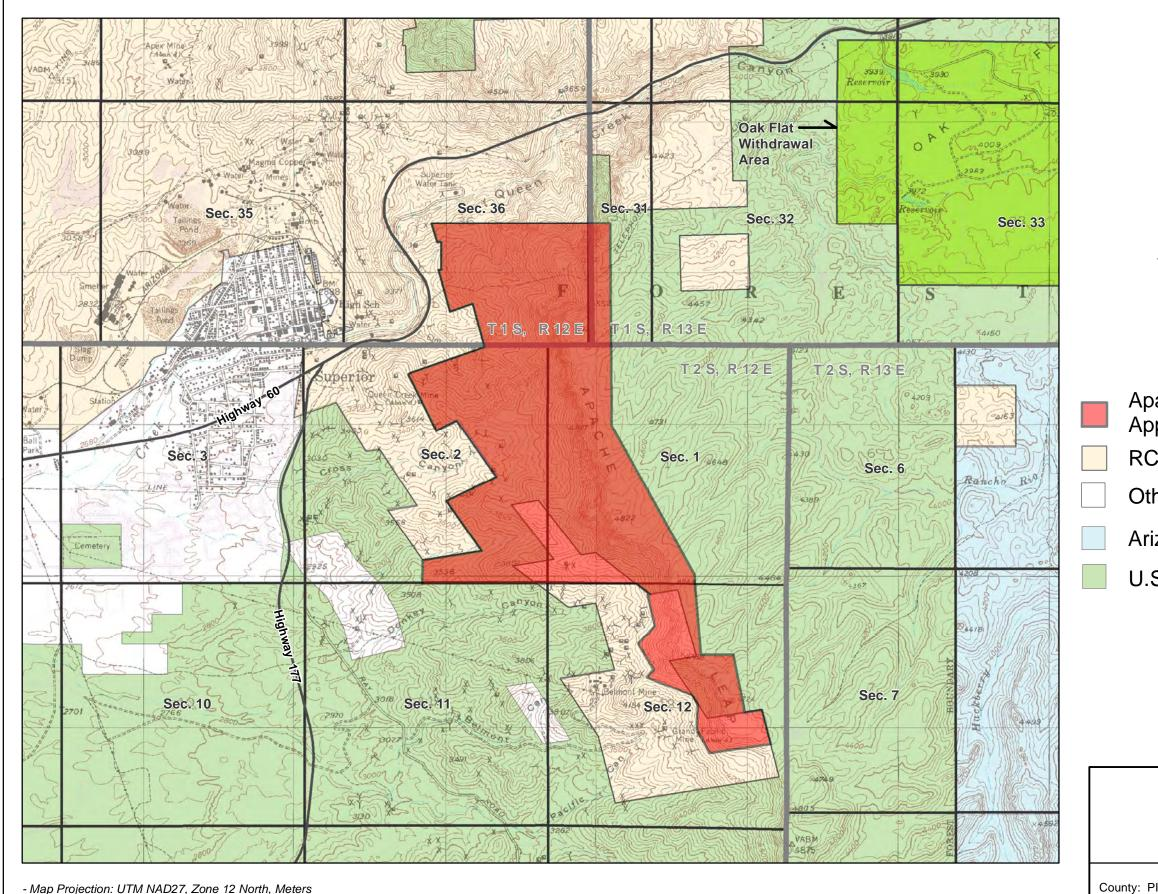
USGS 7.5' Page 10 of 12

- Other Private Ownership (No Color)
- U.S.A. Lands (Tonto National Forest)



## Southeast Arizona Land Exchange and **Conservation Act of 2011** OAK FLAT WITHDRAWAL AREA TONTO NATIONAL FOREST, PHOENIX, ARIZONA

County: PINAL	Location: T1S, R13E, Portion of Secs. 28, 29, 32 & 33.
USGS 7.5' Quad: SUPERIOR	Date: March, 2011 Revised March 30, 2015



- Surface Management Source: Bureau of Land Management 2012

- Location: U.S.D.A. Forest Service, Southwestern Region, Tonto National Forest, Phoenix, Arizona

- Copies of this map are on file in the office of the Regional Forester, Southwestern Region, Lands, Albuquerque, New Mexico
- Disclaimer: Pending legal description verification

USGS 7.5' Page 2 of 12



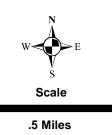
Apache Leap Protection Area Approximately 807 Acres

**RCML** Patented & Fee Land

Other Private Ownership (No Color)

Arizona State Trust Lands

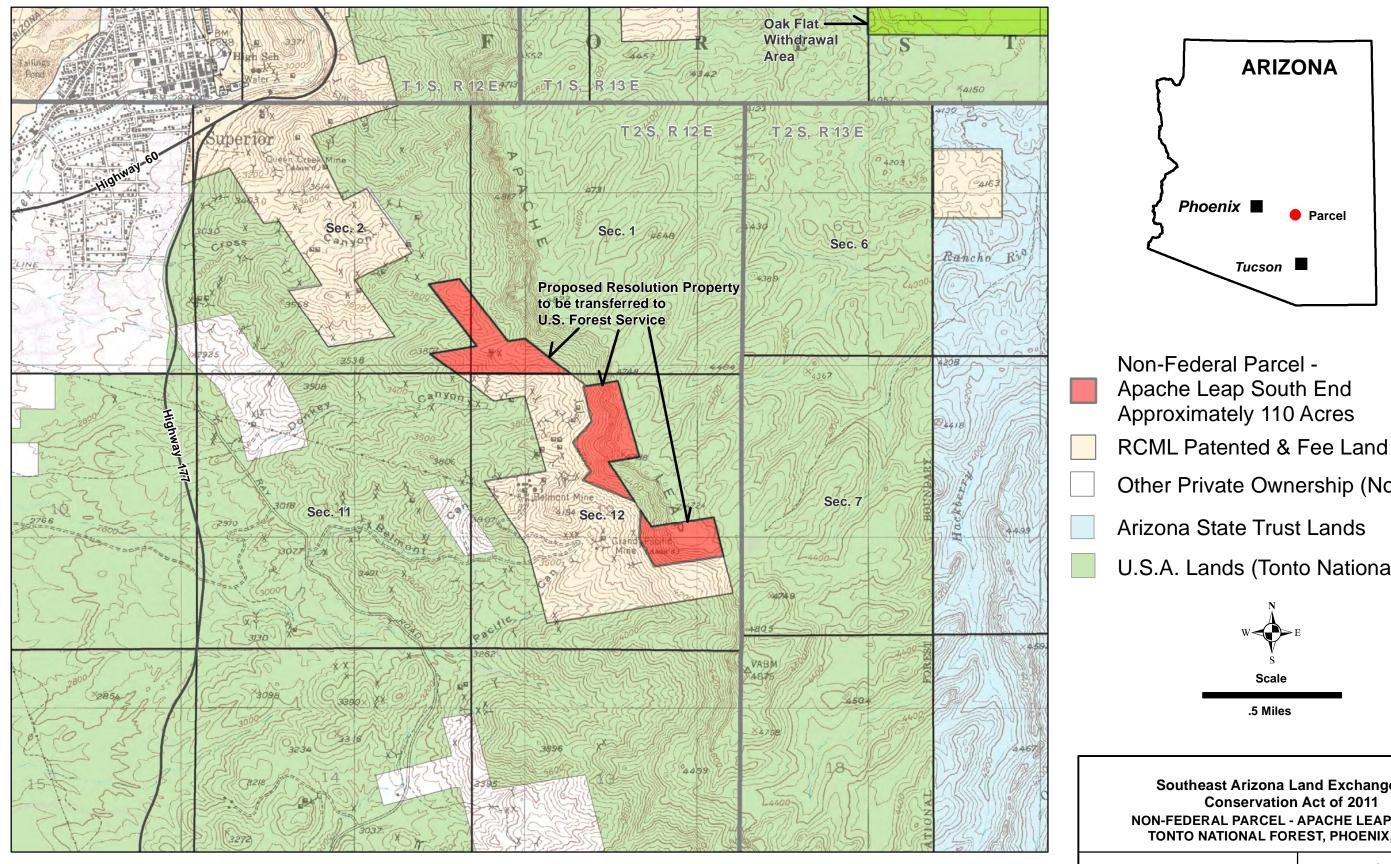
U.S.A. Lands (Tonto National Forest)





## Southeast Arizona Land Exchange and **Conservation Act of 2011 APACHE LEAP** TONTO NATIONAL FOREST, PHOENIX, ARIZONA

PINAL	Location: T1S, R12E, Portion of Sec. 36; T1S, R13E, Portion of Sec. 31; T2S, R12E, Portion of Secs. 1, 2, & 12.
'Quad: SUPERIOR	Date: March, 2011 Revised March 30, 2015



- Surface Management Source: Bureau of Land Management 2012

Location: U.S.D.A. Forest Service, Southwestern Region, Tonto National Forest, Phoenix, Arizona
 Copies of this map are on file in the office of the Regional Forester, Southwestern Region, Lands, Albuquerque, New Mexico

- Disclaimer: Pending legal description verification

USGS 7.5' Page 9 of 12

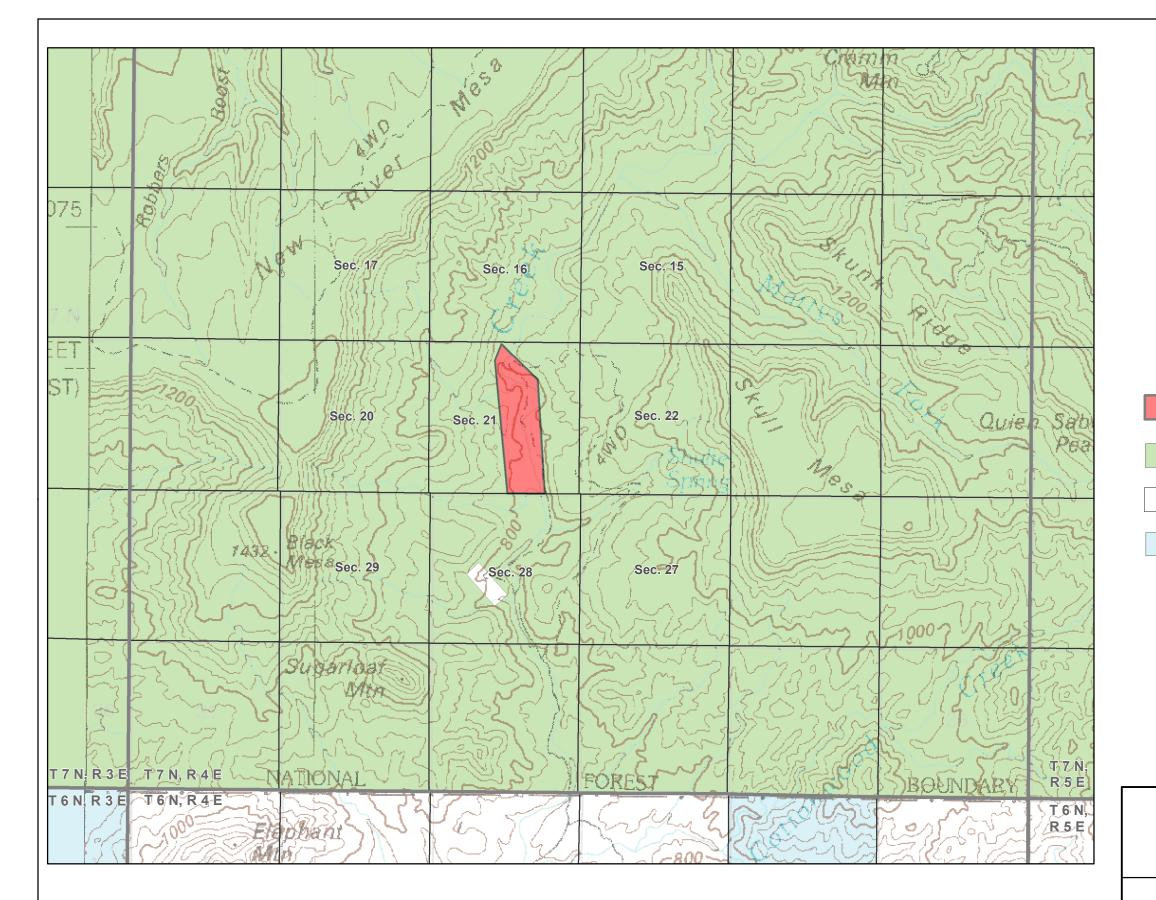
Other Private Ownership (No Color)

U.S.A. Lands (Tonto National Forest)



#### Southeast Arizona Land Exchange and **Conservation Act of 2011** NON-FEDERAL PARCEL - APACHE LEAP SOUTH END TONTO NATIONAL FOREST, PHOENIX, ARIZONA

County: PINAL	Location: T2S, R12E, Portion of Secs. 1, 2, & 12.
USGS 7.5' Quad: SUPERIOR	Date: March, 2011 Revised March 30, 2015



- Surface Management Source: Bureau of Land Management 2012

- Location: U.S.D.A. Forest Service, Southwestern Region, Tonto National Forest, Phoenix, Arizona

- Copies of this map are on file in the office of the Regional Forester, Southwestern Region, Lands, Albuquerque, New Mexico

- Disclaimer: Pending legal description verification

County: MA

Page 3 of 12

USGS 7.5'



Non-Federal Parcel - Cave Creek Approximately 149 Acres

U.S.A. Lands (Tonto National Forest)

Other Private Ownership (No Color)

Arizona State Trust Lands

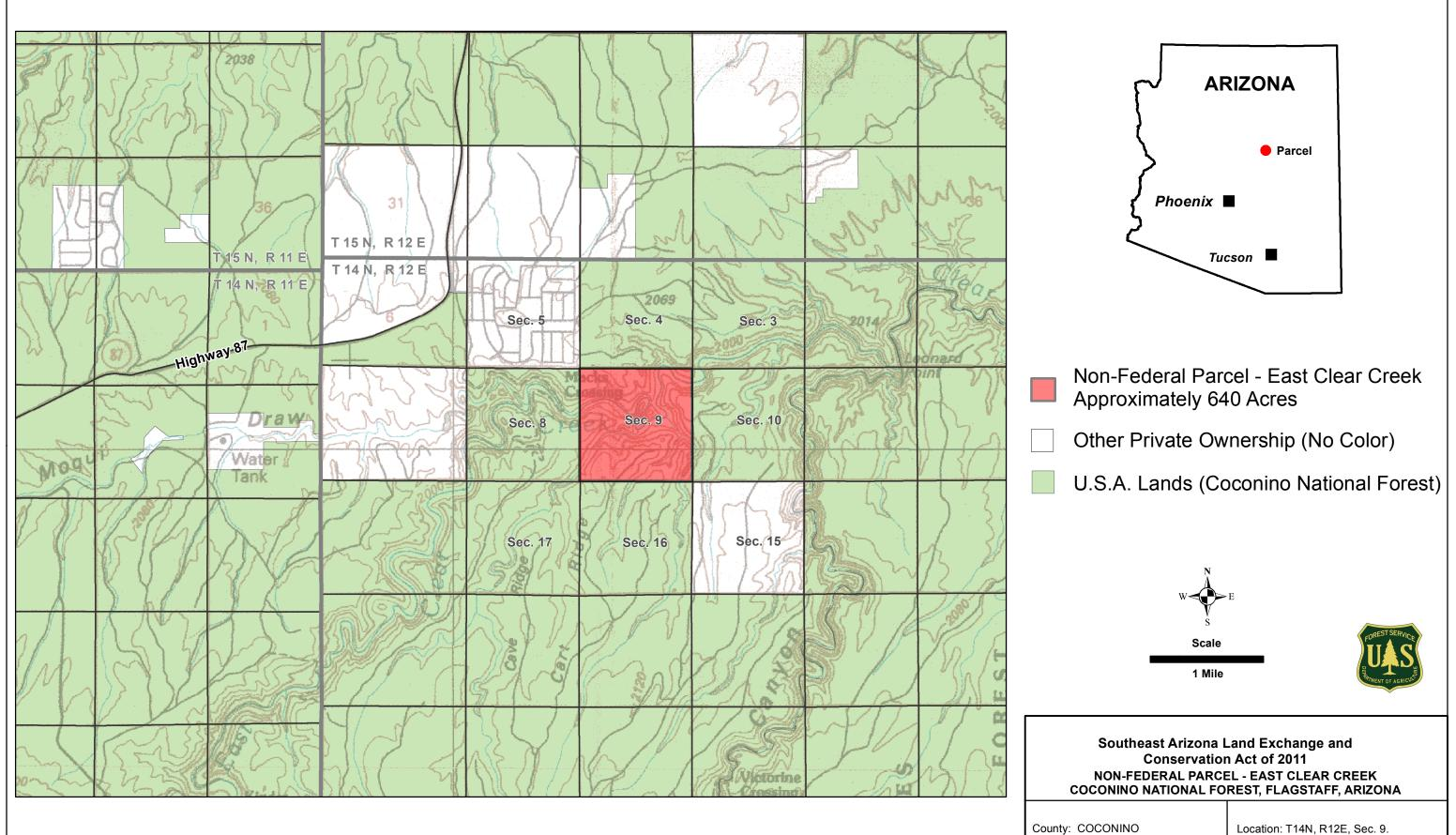


1 Mile



# Southeast Arizona Land Exchange and Conservation Act of 2011 NON-FEDERAL PARCEL - CAVE CREEK TONTO NATIONAL FOREST, PHOENIX, ARIZONA

ARICOPA	Location: T7N, R4E, Portion of Sec. 21.
Quad: NEW RIVER MESA	Date: March, 2011 Revised March 30, 2015

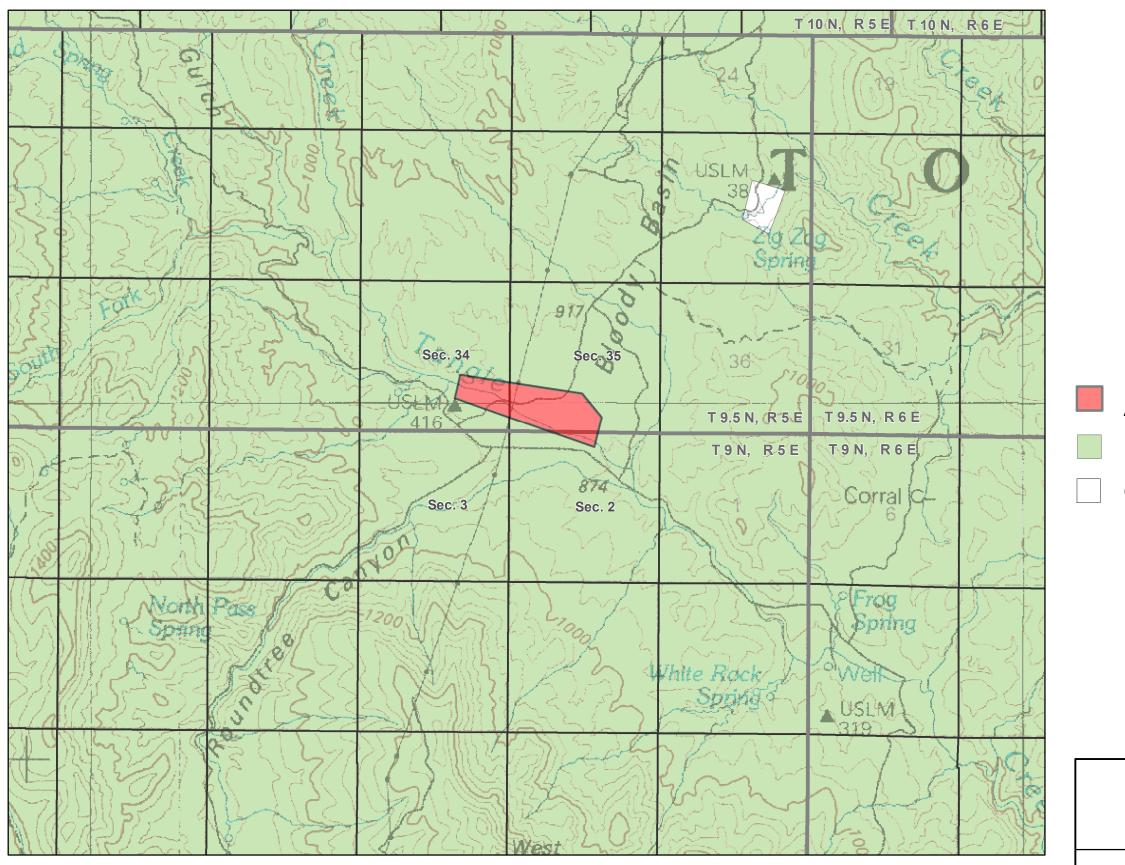


- Map Projection: UTM NAD27, Zone 12 North, Meters - Surface Management Source: Bureau of Land Management 2012

- Copies of this map are on file in the office of the Regional Forester, Southwestern Region, Lands, Albuquerque, New Mexico

- Disclaimer: Pending legal description verification

5' Quad:	Date: March, 2011
D CANYON	Revised March 30, 2015



- Surface Management Source: Bureau of Land Management 2012

- Location: U.S.D.A. Forest Service, Southwestern Region, Tonto National Forest, Phoenix, Arizona

- Copies of this map are on file in the office of the Regional Forester, Southwestern Region, Lands, Albuquerque, New Mexico

- Disclaimer: Pending legal description verification

County: YA


Page 11 of 12 USGS 7.5'



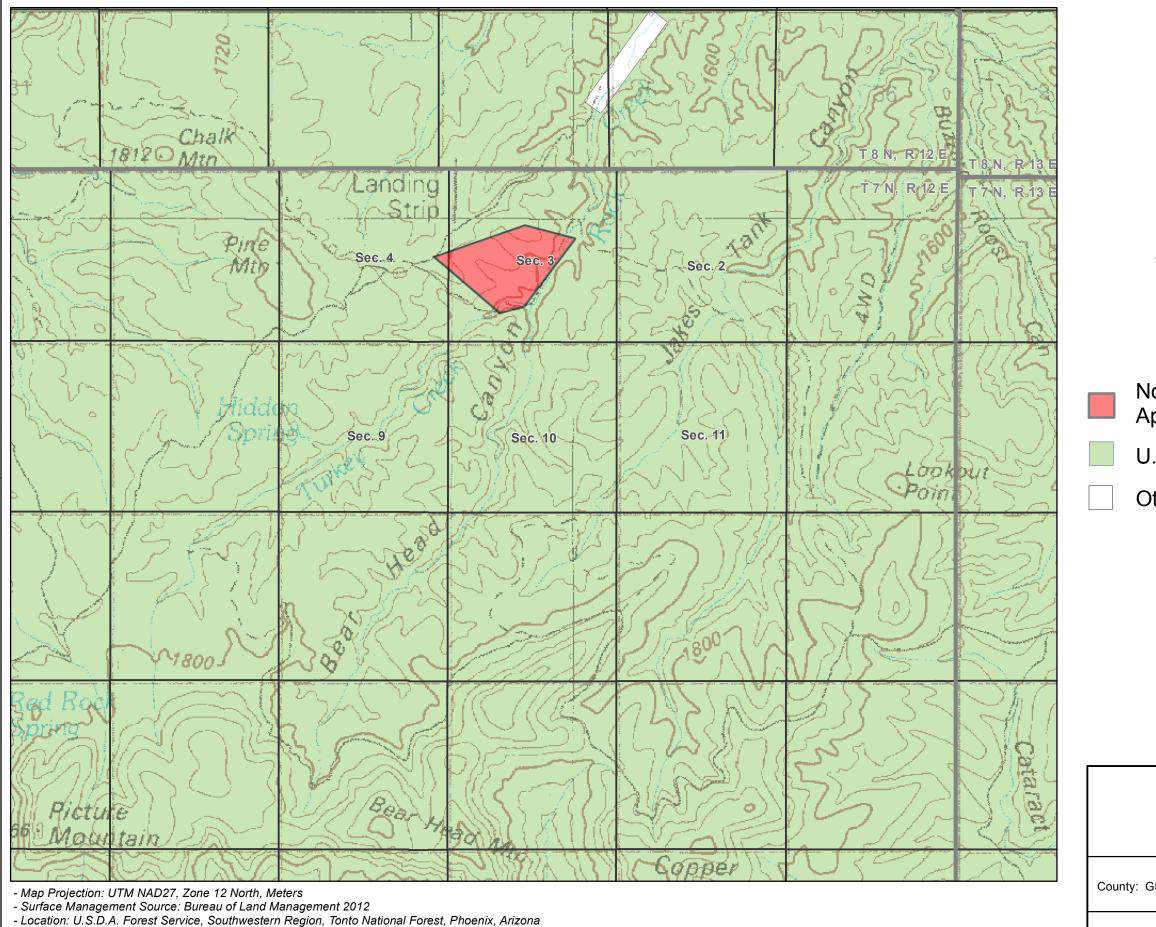
Non-Federal Parcel - Tangle Creek Approximately 148 Acres

U.S.A. Lands (Tonto National Forest)

Other Private Ownership (No Color)



TONTO NATIONAL FOREST, PHOENIX, ARIZONA	
'AVAPAI	Location: T9.5N, R5E, Portion of Secs. 34 & 35; T9N, R5E, Portion of Sec. 2.
'Quad: BLOODY BASIN	Date: March, 2011 Revised March 30, 2015



- Copies of this map are on file in the office of the Regional Forester, Southwestern Region, Lands, Albuquerque, New Mexico

- Disclaimer: Pending legal description verification


Page 12 of 12 USGS 7.5'



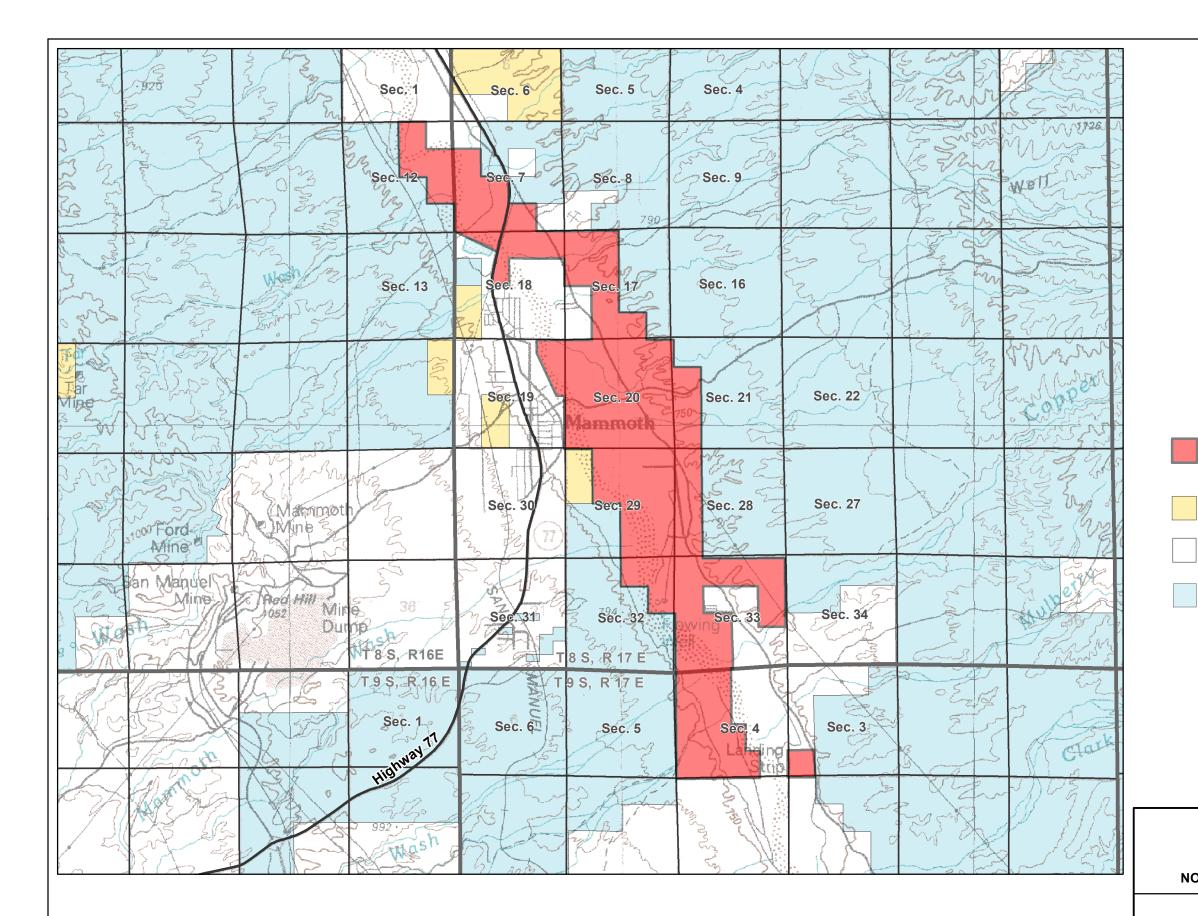
Non-Federal Parcel - Turkey Creek Approximately 147 Acres

U.S.A. Lands (Tonto National Forest)

Other Private Ownership (No Color)



GILA	Location: T7N, R12E, Portion of Secs. 3 & 4.
5' Quad: COPPER MTN.	Date: March, 2011 Revised March 30, 2015

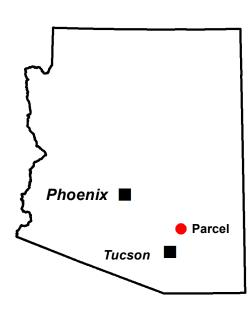


- Surface Management Source: Bureau of Land Management 2012

- Copies of this map are on file in the office of the Regional Forester, Southwestern Region, Lands, Albuquerque, New Mexico

- Disclaimer: Pending legal description verification

Page 1 of 3




Non-Federal Parcel -Lower San Pedro River Approximately 3050 Acres

Bureau of Land Management (BLM)

Other Private Ownership (No Color)

Arizona State Trust Lands

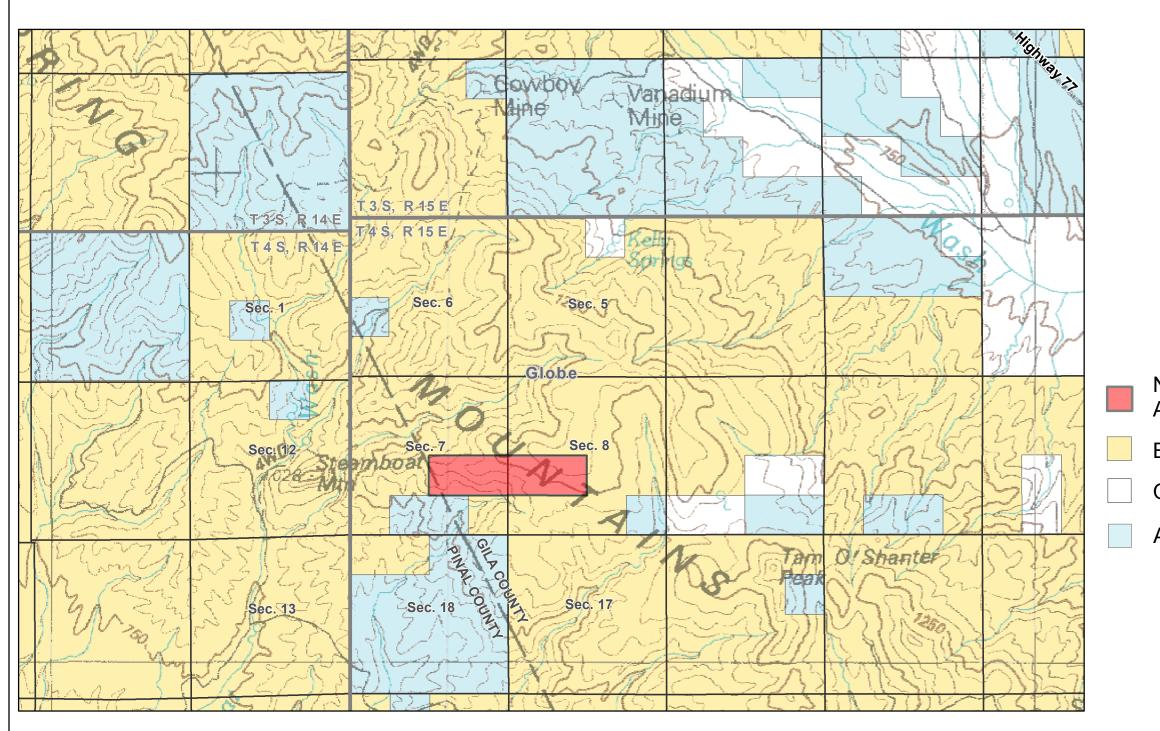




# Southeast Arizona Land Exchange and **Conservation Act of 2011**

**NON-FEDERAL PARCEL - LOWER SAN PEDRO RIVER** 

County: PINAL	Location: T8S, R16E, Portion of Sec. 12, T8S, R17E, Portion of Secs. 7, 17-21, 28, 29, 32 & 33, T9S, R17E, Portion of Secs. 3 & 4.
USGS 7.5' Quads: LOOKOUT MTN,	Date: July 6, 2011
MAMMOTH & CLARK RANCH	Revised March 30, 2015



- Surface Management Source: Bureau of Land Management 2012

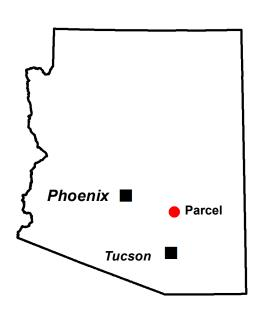
- Copies of this map are on file in the office of the Regional Forester, Southwestern Region, Lands, Albuquerque, New Mexico

- Disclaimer: Pending legal description verification

Counties: P

Page 2 of 3

USGS 7.5'

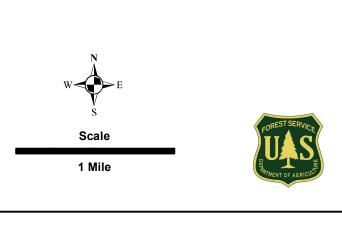


Non-Federal Parcel - Dripping Springs Approximately 160 Acres

Bureau of Land Management (BLM)

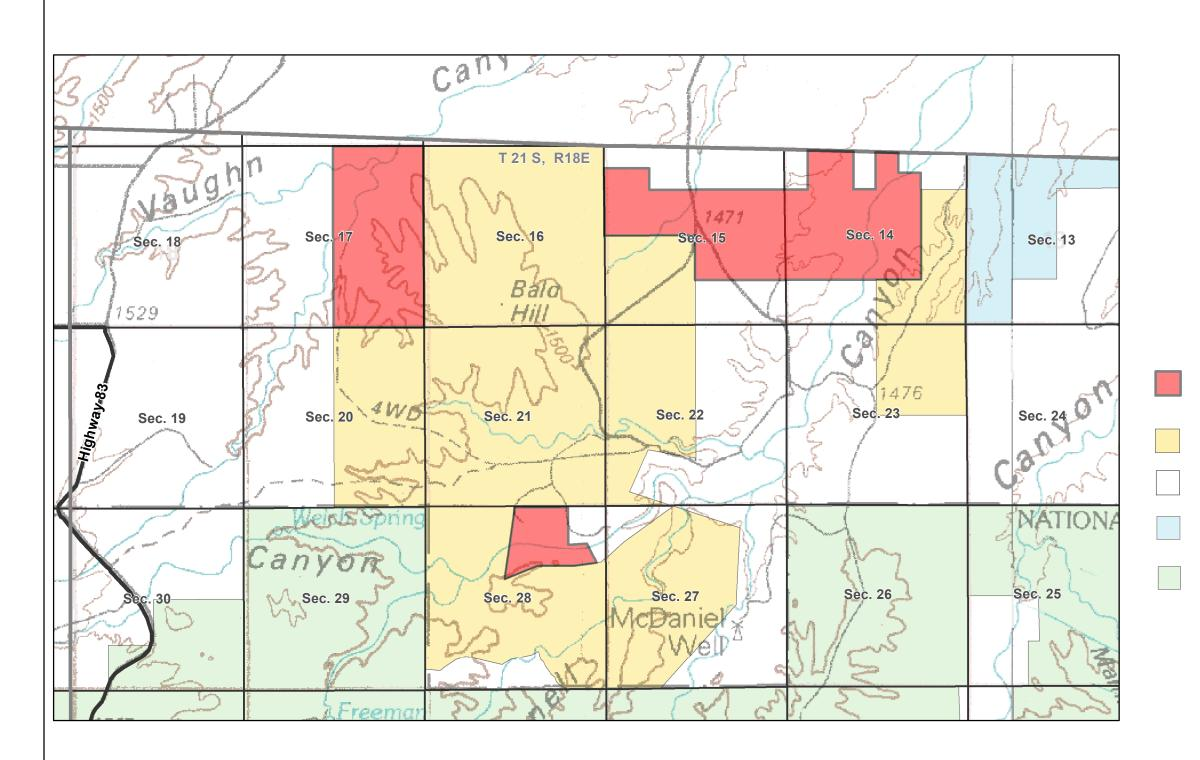
Other Private Ownership (No Color)

Arizona State Trust Lands



# Southeast Arizona Land Exchange and Conservation Act of 2011 NON-FEDERAL PARCEL - DRIPPING SPRINGS

PINAL AND GILA	Location: T4S, R15E, Portion of Secs. 7 & 8.
Quad: HAYDEN	Date: July 6, 2011 Revised March 30, 2015



- Surface Management Source: Bureau of Land Management 2012

- Copies of this map are on file in the office of the Regional Forester, Southwestern Region, Lands, Albuquerque, New Mexico

- Disclaimer: Pending legal description verification

Page 3 of 3



Non-Federal Parcel - Appleton Ranch Approximately 940 Acres

Bureau of Land Management (BLM)

Other Private Ownership (No Color)

Arizona State Trust Lands

U.S.A. Lands (Coronado National Forest)



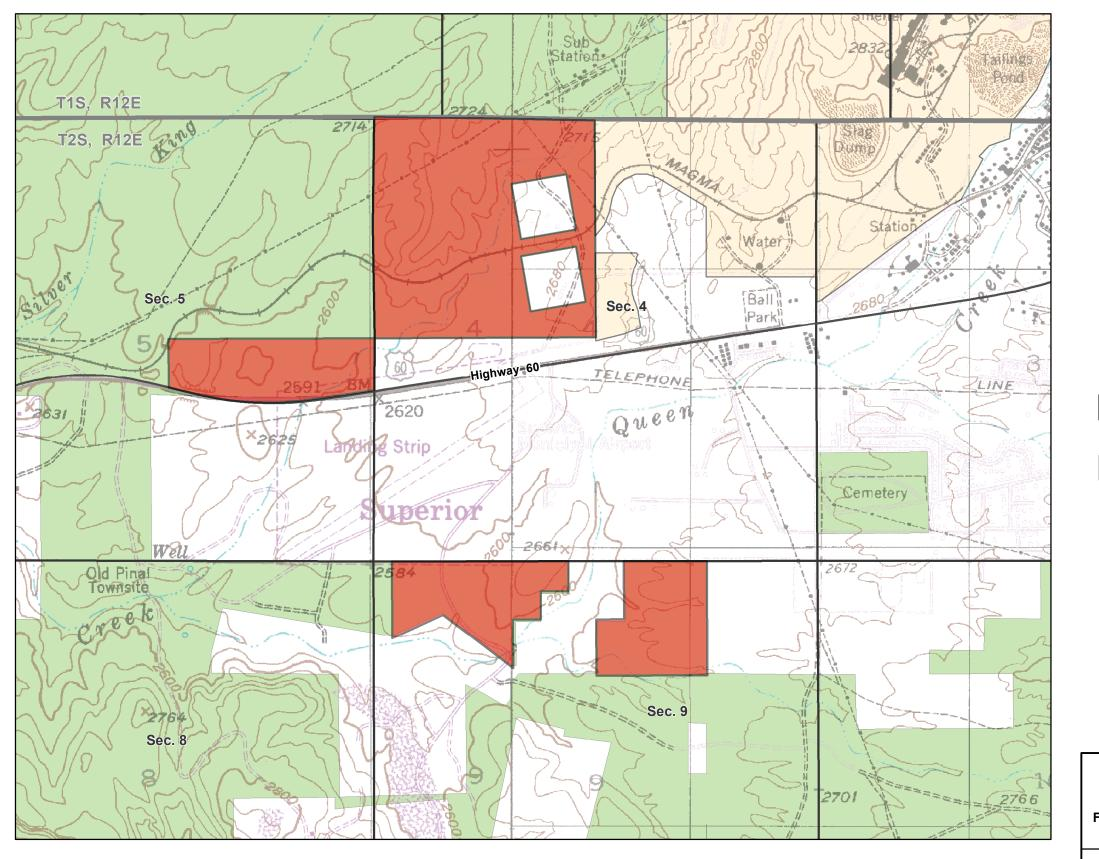
Scale

1 Mile



### Southeast Arizona Land Exchange and **Conservation Act of 2011 NON-FEDERAL PARCEL - APPLETON RANCH**

County: SANTA CRUZ	Location: T21S, R18E, Portion of Secs. 14, 15, 17 & 28.
USGS 7.5' Quads: O'DONNELL CANYON & PYEATT RANCH	Date: July 6, 2011 Revised March 30, 2015



- Surface Management Source: Bureau of Land Management 2012

- Location: U.S.D.A. Forest Service, Southwestern Region, Tonto National Forest, Phoenix, Arizona

- Copies of this map are on file in the office of the Regional Forester, Southwestern Region, Lands, Albuquerque, New Mexico

- Disclaimer: Pending legal description verification

County: PI

Page 1 of 12 USGS 7.5' PICKETPC



Federal Parcel - Superior Airport Contiguous Parcels Approximately 250 Acres

**RCML** Patented & Fee Land

U.S.A. Lands (Tonto National Forest)

Other Private Ownership (No Color)

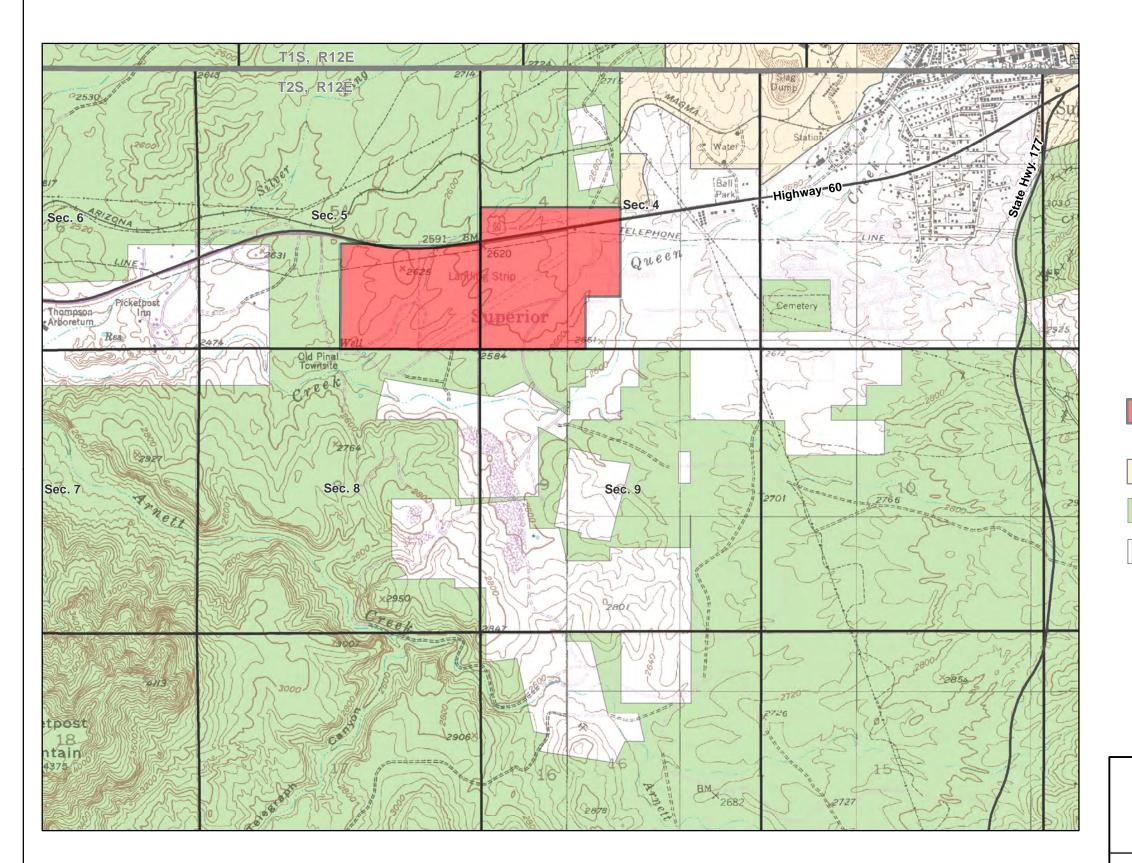


.5 Miles

# FOREST SERVICE

## Southeast Arizona Land Exchange and Conservation Act of 2011 FEDERAL PARCEL - SUPERIOR AIRPORT CONTIGUOUS PARCELS TONTO NATIONAL FOREST, PHOENIX, ARIZONA

PINAL	Location: T2S, R12E, Portion of Secs. 4, 5, & 9.	
5' Quads: SUPERIOR & OST MOUNTAIN	Date: March, 2011 Revised March 30, 2015	



- Surface Management Source: Bureau of Land Management 2012

- Location: U.S.D.A. Forest Service, Southwestern Region, Tonto National Forest, Phoenix, Arizona


- Copies of this map are on file in the office of the Regional Forester, Southwestern Region, Lands, Albuquerque, New Mexico

- Disclaimer: Pending legal description verification

PICKETPO Page 7 of 12

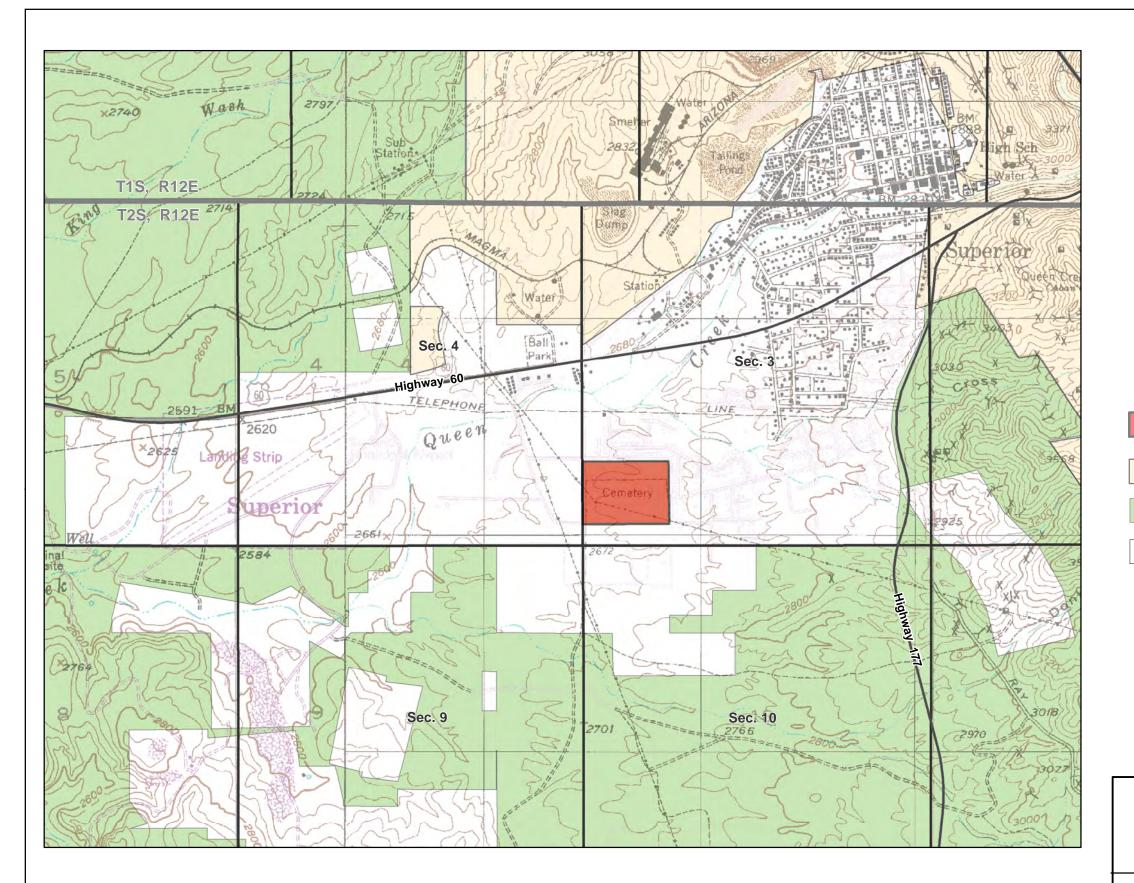


- Federal Reversionary Interest -**Superior Airport** Approximately 265 Acres
- **RCML** Patented & Fee Land
- U.S.A. Lands (Tonto National Forest)
- Other Private Ownership (No Color)



FEDERAL REVERSIONARY INTEREST - SUPERIOR AIRPORT TONTO NATIONAL FOREST, PHOENIX, ARIZONA

County: PINAL	Location: T2S, R12E, Portion of Secs. 4 & 5.
USGS 7.5' Quads: SUPERIOR &	Date: March, 2011
PICKETPOST MOUNTAIN	Revised March 30, 2015



- Surface Management Source: Bureau of Land Management 2012

- Location: U.S.D.A. Forest Service, Southwestern Region, Tonto National Forest, Phoenix, Arizona

- Copies of this map are on file in the office of the Regional Forester, Southwestern Region, Lands, Albuquerque, New Mexico

- Disclaimer: Pending legal description verification

County: PI

Page 5 of 12 USGS 7.5




Federal Parcel - Fairview Cemetery Approximately 30 Acres

**RCML** Patented & Fee Land

U.S.A. Lands (Tonto National Forest)

Other Private Ownership (No Color)



PINAL	Location: T2S, R12E, Portion of Sec. 3.
5' Quad: SUPERIOR	Date: March, 2011 Revised March 30, 2015