

TECHNICAL MEMORANDUM

DATE:	May 7, 2018	PROJECT # : 605.8302
TO :	Heather Gluski, Resolution Copper	
FROM:	Janis Fleming, Colin Kikuchi, and Tim Bayley	
PROJECT:	Peg Leg Investigations	
SUBJECT:	Results of Site Reconnaissance	

Introduction

In accordance with a request from Resolution Copper (RC), Montgomery & Associates (M&A) has prepared this summary of reconnaissance investigations at the Peg Leg site, an alternative site for a future tailings storage facility (TSF).

Location

The Peg Leg proposed TSF is located approximately 17 miles east of Florence and 10 miles west of Kearny in Pinal County, Arizona. The site is located approximately 4 miles south of the Gila River, and is accessible from the Florence-Kelvin Highway. The project study area, proposed Peg Leg TSF footprint, and sites visited during field reconnaissance are shown on **Figure 1**. The proposed Peg Leg TSF is located on Arizona State Trust, U.S. Bureau of Land Management, and private land in T. 4 S., R.12 E., Sec. 25, 26, 27, 34, 35, and 36; T. 4 S., R. 13 E., Sec. 30 and 31; T. 5 S., R. 12 E., Sec. 1, 2, 3, 10, 11, and 12; and T. 5 S., R. 13 E., Sec. 6 and 7 as shown on **Figure 2**.

The eastern portion of the proposed TSF lies on Precambrian and Paleocene granitic bedrock and the western portion lies on Quaternary alluvial deposits and Tertiary conglomerate within the Donnelly Wash basin (**Figure 3**).

Field Reconnaissance and Preliminary Investigations

Reconnaissance investigations were conducted by M&A, WestLand Resources, Inc. (WRI), and hydroGEOPHYSICS, Inc. (HGI) in September and October 2017. M&A focused on hydrogeologic features, WRI focused on biological features, and HGI



conducted a series of geophysical surveys to determine depth to bedrock in the Donnelly Wash basin.

Montgomery & Associates

M&A conducted preliminary hydrogeologic investigations on September 26-27, and October 13, 2017. Prior to mobilizing to the site, M&A reviewed published U.S. Geological Survey and Arizona Geological Survey maps and reports, and Arizona Department of Water Resources (ADWR) well records. M&A contacted Mr. Rick Bader, lessee of the Tea Cup Ranch, to obtain permission to visit wells on the lands leased from the Arizona State Land Department. M&A and RC personnel met with Mr. Bader on September 27, 2017 to review well conditions and access.

During the field investigations, ten wells were visited. Where accessible, water levels were measured, and where permissible, water samples were collected. Results are discussed later in this memorandum.

WestLand Resources, Inc.

WRI conducted a preliminary reconnaissance of the biological resources in the area. The vegetation in the Peg Leg area was assessed and found to be primarily upland vegetation. No areas with riparian or wetland vegetation were observed within the Peg Leg area (WRI, 2017).

Several areas of critical habitat for the Endangered Species Act (ESA) listed species Acuna cactus are present in the eastern portion of the Peg Leg area. The Gila River near the Cochran site is potential habitat for two ESA listed bird species – the southwestern willow flycatcher and the yellow-billed cuckoo. There is potential habitat for the Sonoran desert tortoise, which is considered a Species of Greatest Conservation Need by the Arizona Game and Fish Department (WRI, 2017).

HydroGeophysics, Inc.

HGI conducted electrical resistivity, refraction seismic, and gravity surveys during the period September 10-17, 2017. The purpose of the surveys was to determine depth to bedrock and character of the basin –fill materials. Results are discussed later in this memorandum.



Hydrogeologic Framework

Geology

The Peg Leg reconnaissance area lies within the Grayback and North Butte quadrangles; the proposed TSF lies entirely within the Grayback quadrangle. The geology of the Grayback quadrangle was described by Cornwall and Krieger (1975), and the North Butte quadrangle by Richard and Spencer (1997). Surficial deposits were described by Huckleberry (1993). The evolution of the Tea Cup granodiorite porphyry system and faulting in the area were described by Nickerson (2009).

Principal Geologic Units

The hydrogeologic features in the Peg Leg area are shown on **Figure 3**. The principal geologic units, from oldest to youngest, within the study area include Precambrian Ruin Granite (Yr) and associated aplite dikes (Yra) in the eastern part of the area, north trending, steeply dipping Precambrian diabase sills or dikes (Ydb) within the Ruin Granite, Laramide Tea Cup Granodiorite (Ttc) and associated aplite to pegmatite dikes (Ttca) in the west central part of the area, Tertiary rhyolite and andesite dikes and sills (Tr, Tr2, Tah) that intrude the Ruin Granite and Tea Cup Granodiorite, Tertiary Gila Group conglomerate (Tc, Tcv, Tcur) and interbedded volcanic units (Tt, Tts, Ttf, Tbd) extending from the Gila River on the north to 1 to 2 miles south of the river, and Quaternary deposits including older gravel (Qog, Qo, QTs), pediment veneer (Qp), travertine (Qtr, Qc), and active stream channel alluvium and low terraces (Qal, Qsy) in the western part of the area from the edge of the Gila Group units and continuing to the south (Cornwall and Krieger, 1975; Richard and Spencer, 1997; and Ferguson and Trapp, 2001).

Structural Geology

A series of Tertiary age normal faults occur north of the proposed TSF. The Cochran fault bounds the eastern side of the Donnelly Wash basin south from Cochran. Springs occur along the fault and pedogenic carbonate covers the fault zone suggesting groundwater moves along the fault. North of the Gila River, the fault is intruded by felsic igneous units (Richard and Spencer, 1997).

The Walnut Canyon fault, a major normal fault, outcrops on the north side of the Gila River east of Cochran and dips gently to the north-northwest. As the fault crosses into the North Butte quadrangle, it bends abruptly south, is intruded by a felsic igneous unit, and truncates against the Cochran fault (Richard and Spencer, 1997). The Walnut Canyon fault is inferred to lie beneath the alluvial cover in Donnelly Wash basin (Nickerson, 2009).



The Walnut Canyon fault again outcrops west of the Donnelly Wash basin (Richard and Spencer, 1997).

East-northeast trending fissures with associated limonite and quartz occur in the vicinity of and east from Peg Leg Ranch. The fissures cut both the Ruin Granite and the Tea Cup Granodiorite and generally follow the same trends as the sills and dikes.

Depth to Bedrock

The easternmost portion of the proposed TSF lies on granitic bedrock. The central and western portion lies on Tertiary to Quaternary alluvial deposits (Qal, Qsy, Qp, Qog, QTs, Tc) (**Figure 3**). The Arizona Geological Survey shows an estimated depth to bedrock of less than 400 feet for the Donnelly Wash basin (Richard and others, 2007). Richard and Spencer (1997) show Tertiary Gila Group conglomerate and interbedded volcanic units (Tc, Tcv, Tb, Tt) more than 2,000 feet thick at the north end of the Donnelly Wash basin adjacent to the Gila River. Huckleberry (1993) described relative ages of surficial deposits without speculation regarding thicknesses of the deposits.

HGI conducted a multi-method electrical resistivity, refraction seismic, and gravity geophysical survey at the Peg Leg site to determine approximate depths to bedrock and character of the basin fill in support of a geotechnical feasibility study for the proposed TSF. The initial refraction seismic and electrical resistivity surveys yielded depths to bedrock greater than 300 feet and 400 feet, respectively, exceeding the limitations of the equipment used for the surveys. A basin-wide gravity survey was incorporated to image down to bedrock (HGI, 2017).

HGI modeled the results of the gravity surveys using two basin-fill models that included basin-fill densities of 2.0 grams/cubic centimeter (g/cc) and 2.35 g/cc based on a standard basin-fill density and the basin-fill density observed at Far West in 2012 which included interbedded volcanic rocks. Results indicate that depths to bedrock within the Donnelly Wash basin, for three profiles shown on **Figure 4**, are about 700 feet in the northern part of the basin and 550 to 570 feet in central part of the basin and 1,250 to 1,300 feet in the central part of the basin and 1,250 to 1,300 feet in the central part of the basin and 1,250 to 1,300 feet in the central part of the basin using an assumed basin-fill density of 2.35 g/cc. These estimates include the thickness of both the Quaternary alluvial deposits and the Tertiary Gila Group units.



Groundwater Occurrence

Wells

A review of records in the ADWR 55 well registry data base yielded 23 registered wells in the area of interest. Information for the wells is provided in **Table 1** and locations are shown on **Figure 1**. Photographs of the wells that were visited during reconnaissance investigations are provided in **Appendix A**, and available ADWR imaged records are provided in **Appendix B**. Four of the entries are believed to be duplicate registrations and registration for two wells cannot be verified (**Table 1**).

A well was located adjacent to the Donnelly Ranch well (55-631442). Registration of a duplicate well at this location could not be verified (**Figure 1, Table 1**).

Another well, believed to be GWSI 330618111092201, was located in the Gila River floodplain near Cochran; registration of this well could not be verified. The North Butte 7.5-minute topographic map shows a well in a location which is close to the location of the GWSI well. The ADWR 55 well registry database shows registered well 55-635862 in approximately the same location; however, it is uncertain if they are the same well (**Figure 1, Table 1**).

During field reconnaissance, ten wells were visited and are indicated on the figures. The remaining wells were not visited because they are outside the area of the proposed tailings footprint, are located on private land, or were not located during reconnaissance.

Groundwater Elevation

During reconnaissance, water levels were measured at six wells; one well was flowing (second well at Donnelly Ranch) and well 55-803306 (base of Grayback) was dry (**Figure 5**). Depths to water level ranged from artesian conditions in the Donnelly Ranch area (well completed in Precambrian granite and diabase) to about 149 feet below land surface (bls) at well 55-631448 (well collared in alluvium). Well 55-221504 (collared in Precambrian granite) reportedly had a static water level of 200 feet bls in 2013 when a pump was installed. RC personnel attempted to measure a pumping water level in August 2017, but encountered an obstruction above water level at 465 feet bls. A summary of groundwater level measurements is provided in **Table 2.**

A groundwater elevation contour map was prepared using groundwater elevations reported in **Table 2**, and several control points reflecting assumptions about basin hydrogeology. Specifically:



- Groundwater flow through the basin is driven partly by underflow at the southeastern margin; a control point with a groundwater level of 2,950 feet above mean sea level (ft amsl) was inserted to the southeast of the basin boundary.
- The southwestern margin of the basin is defined by the contact between a complex of volcanic and intrusive rocks southwest of Donnelly Wash; this contact is assumed to act as a no-flow boundary for the basin.
- Artesian flow was observed at the well adjacent to 55-631442; including this datum in the groundwater level contours would bring water levels above land surface in adjacent portions of Donnelly Wash. It is assumed that groundwater conditions reflected at this well are not representative of conditions in the basin, and this datum was consequently not used in preparing the groundwater elevation contour map.
- It is assumed that depth to water beneath Donnelly Wash is 10 feet.

The resulting groundwater elevation contours are shown on **Figure 5**. Beneath the proposed TSF, depth to water level is approximately 30 feet bls (**Table 2**).

Direction of Groundwater Movement

Based on a limited number of water level measurements, direction of groundwater movement in the basin-fill aquifer is from the southeast toward the northwest (**Figure 5**). The lateral hydraulic gradient, calculated based on water levels from wells 55-631448 and 55-631447, is 0.04 feet per foot.

Estimated Volume of Groundwater in Storage

To estimate the volume of groundwater in storage, an analysis was conducted using the HGI gravity profiles to estimate thickness of the basin fill, and groundwater elevation contours based on water levels measured during reconnaissance. A porosity of 0.1 was used as an estimate for the basin fill (Driscoll, 1986).

Basin Extent

The basin extent was defined based primarily as reported by HGI (**Figure 4**), with one modification. The northwestern margin of the basin was extended to the Gila River to include the Gila conglomerate (Tc) mapped by Richard and Spencer (1997) (**Figure 3**). To the southeast, the basin extent used by HGI follows the Florence- Kelvin Highway. Tertiary basin fill and Quaternary alluvial deposits continue across the highway to the southeast (Skotnicki, 1999), representing a continuation of the basin. However, this portion of the basin lies upgradient of the TSF footprint and would consequently be



impacted to a lesser degree than the downgradient portion. Therefore, the basin has not been extended to the southeast. **Figures 6 through 9** show the basin extent used for estimating the volume of groundwater in storage.

Bedrock Thickness and Elevation

HGI calculated bedrock elevations based on the basin-fill thickness from gravity modeling along three sections (**Figure 4**) and land-surface elevation derived from the Digital Elevation Model (DEM) of the study area. Contour maps were then prepared based on bedrock elevations along the three sections and control points at the basin margin and at several points internal to the basin. Control points were developed to ensure that bedrock elevation contours would be consistent with the hydrogeologic framework. Specifically:

- Bedrock elevation is set to land surface at the margins of the basin
- Tertiary Gila conglomerate spans both banks of the Gila River, pinching out against volcanic and intrusive rocks north of the river. A basin-fill thickness of 150 feet is assumed north of the Gila River.
- Depth to water at GWSI Well 330618111092201 is 22 ft; it is assumed that the basin-fill thickness is 100 feet at this location.
- Huckleberry (1993) identifies several outcrops of Tea Cup Granodiorite at the southwestern margin of the basin. Control points with bedrock elevation at land surface were inserted to reflect these features.
- Tertiary basin-fill deposits and Quaternary alluvial deposits extend to the southeast of the Florence-Kelvin Highway; a thickness of 100 feet is assumed for these sediments.

Figures 6 and 7 show interpolated bedrock elevation of the basin based on the 2.0 grams per cubic centimeter (g/cm^3) and 2.35 g/cm^3 HGI gravity models, respectively.

Saturated Thickness

Contour maps of basin saturated thickness were prepared by subtracting the bedrock elevation surfaces shown on **Figures 6 and 7** from the interpolated groundwater level elevation shown on **Figure 5**. Basin saturated thickness under the two gravity models are shown on **Figures 8 and 9**.

The total volume of groundwater in storage was calculated by multiplying the saturated thickness by the assumed aquifer porosity of 0.1 (Driscoll, 1986):



- Assuming a basin-fill density of 2.0 g/cm³, there is an estimated 294,000 acre-feet (AF) of groundwater in storage.
- Assuming a basin-fill density of 2.35 g/cm³, there is an estimated 680,000 AF of groundwater in storage.

Aquifer Parameter Estimates

There are no test data for any of the wells completed in Quaternary alluvium in the Peg Leg area. During characterization of the Near West site, Golder conducted bottomless bucket and constant-head tests in excavated pits. Based on results of 28 bottomless bucket tests and one constant-head test in alluvial sediments, the geometric mean field saturated hydraulic conductivity value was 1×10^{-3} centimeters per second (cm/sec) (Golder, 2017). Results for a constant-rate pumping test at test well DS17-17, completed in alluvial sediments at Near West, indicate a hydraulic conductivity of 6×10^{-1} cm/sec (M&A, 2017b).

Hydraulic conductivity for the Gila conglomerate was estimated based on 14 hydrologic tests conducted at monitor wells in the West Plant area. Estimates of hydraulic conductivity of the conglomerate (excluding one test for a mudstone unit within the Gila Group), range from 1×10^{-7} to 6×10^{-9} cm/sec; arithmetic mean is 3×10^{-6} cm/sec and geometric mean is 5×10^{-7} cm/sec. Estimated hydraulic conductivity of the sandstone/mudstone unit (one test) within the Gila Group is 1.3×10^{-9} cm/sec (M&A, 2012b).

An 18-hour pumping test at a well completed in the sandstone facies of the Gila Group at Far West yielded a hydraulic conductivity of 4×10^{-6} cm/sec (M&A, 2012a).

The geometric mean hydraulic conductivity value for Gila Group sedimentary units at the Near West area was 1×10^{-6} cm/sec (Golder, 2017). Results for a constant-rate pumping test at a well completed in Gila conglomerate at Near West indicate a hydraulic conductivity of 9×10^{-4} cm/sec (M&A, 2017a).

Well 55-221504, completed in granitic bedrock, had a specific capacity of about 0.05 at the time a pump was installed in 2013 (**Appendix B**).

Groundwater Quality

Groundwater samples were collected at the Donnelly Ranch well, 55-631442, and the Tea Cup Ranch well, 55-631444, on September 27, 2017. The samples were analyzed for common, trace, and radiological constituents. SVL Analytical, Inc. of Coeur d'Alene,



Idaho conducted the analyses for common and trace constituents, and ACZ Laboratories, Inc. of Steamboat Springs, Colorado conducted the analyses for radiological constituents. Laboratory chemical results are summarized in **Tables 3 through 6**. Results indicate that the water types are very different at the two wells.

The Donnelly Ranch well (55-631442) which is completed in Ruin Granite and diabase (**Figure 3**) has sodium bicarbonate sulfate-type water. Total dissolved solids (TDS) concentration is 349 milligrams per liter (mg/L) and pH is 8.9 (**Table 3**). The Arizona Aquifer Water Quality Standard (AWQS) of 4.0 mg/L for fluoride was exceeded at this well; the concentration of fluoride was 10.7 mg/L (**Table 3**).

The Tea Cup Ranch well (55-631444) which is completed in Quaternary alluvium and Tea Cup Granodiorite (**Figure 3**) has calcium bicarbonate-type water. TDS concentration is 523 mg/L and pH is 7.0 (**Table 3**). The AWQS of 10 mg/L for nitrate plus nitrite was exceeded at this well; the concentration of nitrate plus nitrite was 15.2 mg/L (**Table 3**).

Water quality parameters were measured at well 55-221504, completed in Ruin Granite and Tea Cup Granodiorite (**Figure 3**), but a sample was not collected pending request for permission to sample from the owner. Water quality parameters for wells that were accessible are summarized in the table below.

Identifier	Temperature (degrees C)	Specific Electrical Conductance (µS/cm)	рН	ORP (millivolts)
55-631442 Donnelly Ranch	23.8	589	8.90	265
55-221504 A Diamond Ranch	24.4	2,385	7.53	267
55-631444 Tea Cup Ranch	24.8	831	7.04	270

Surface Water

During reconnaissance investigations, two springs were located in the Peg Leg area. Neither spring is within the TSF footprint. Photographs of the springs that were visited during reconnaissance are provided in **Appendix C**.

Donnelly Ranch Spring

A spring complex in Precambrian granite and diabase was located in the vicinity of the Donnelly Ranch wells in September 2017 (**Figure 1**). Three locations with flowing water



were observed in an area that appears to have been excavated. Water quality parameters for the three locations are summarized below.

Location	Temperature (degrees C)	Specific Electrical Conductance (µS/cm)	рН	ORP (millivolts)
80 feet SE of windmill	17.9	520	8.05	322
Hillslope E of bee plant field	19.1	1,170	7.31	338
Downhill next to road	18.0	551	7.56	308

Spring West of Grayback Windmill

A dry spring in older Quaternary units in the SW ¼ of Sec. 16, T. 4 S., R. 12 E. was located on October 13, 2017 (**Figure 1**). The spring is developed with a 36-inch culvert spring box and was once plumbed into a nearby tank. The spring is located in a large stand of willow trees with travertine downstream from the spring.

References

- Cornwall, H.R., and Krieger, M.H., 1975, Geologic map of the Grayback quadrangle, Pinal County, Arizona: United States Geological Survey, Map GQ-1206, 1:24,000.
- Driscoll, F., 1986, Groundwater and Wells, 2nd edition, Johnson Div., St. Paul, Minnesota.
- Ferguson, C.A., and Trapp, R.A., 2001, Stratigraphic nomenclature of the Miocene Superstition volcanic field, central Arizona: Arizona Geological Survey Open-File Report 01-06.
- Golder Associates Inc., 2017, Near West TSF geotechnical field investigation summary report: report prepared for Resolution Copper Mining LLC, October 25, 2017.
- Huckleberry, G., 1993, Surficial geology of the middle Gila River area, north-central Pinal County, Arizona: Arizona Geological Survey Open-File Report 93-3, March 1993.
- hydroGEOPHYSICS, Inc., 2017, Geophysical characterization of the Peg Leg site, Resolution Mine, AZ: report prepared for Resolution Copper, November 2017.



- Montgomery & Associates, 2012a, Results of Phase II hydrogeologic investigations in support of tailings prefeasibility study Far West Site: report prepared for Resolution Copper Mining, July 31, 2012.
 - _____, 2012b, Hydrogeologic data submittal, tailings prefeasibility study, Whitford, Silver King, and Happy Camp Sites: draft technical memorandum prepared for Resolution Copper Mining, LLC, October 23, 2012.
- _____, 2017a, Construction, development, and testing of hydrologic test wells at the Near West tailings site, Resolution Copper, Pinal County, Arizona: report prepared for Resolution Copper, October 18, 2017.
 - _____, 2017b, Hydrogeologic test well DS17-17 aquifer test: technical memorandum prepared for Resolution Copper, December 4, 2017.
- Nickerson, P.A., 2009, Characterization and reconstruction of the Tea Cup porphyry system, Pinal County, Arizona: prepublication manuscript in partial fulfillment of the requirements for Master of Science Degree, University of Arizona.
- Richard, S.M., Shipman, T.C., Greene, L.C., and Harris, R.C., 2007, Estimated depth to bedrock in Arizona: Arizona Geological Survey Digital Geologic Map Series DGM-52, 1:100,000.
- Richard, S.M., and Spencer, J.E., 1997, Geologic map of the North Butte area, central Arizona: Arizona Geological Survey Open-File Report 97-4, March, 1997, 1:24,000.
- Skotnicki, 1999, Geologic Map of the Ninetysix Hills, Pinal County, Arizona: Arizona Geological Survey Open-File Report 99-20, September 1999, 1:24,000.
- WestLand Resources, Inc., 2017, Biological reconnaissance of the Peg Leg potential tailings storage facility: report prepared for Resolution Copper, October 2017.

Cadastral	Well Registry #	General Location	Owner	Use	Latitude	Longitude	Northing UTM 12 NAD83 (meters)	Easting UTM 12 NAD83 (meters)	Elevation of Land Surface (feet amsl) ^a	Depth to Water (feet bls) ^b	Date	Casing Diameter (inches)	Perforated Interval (feet bls)	Drill Depth (feet)	Date Drilled	
(D-04-12)06ddd	55-635862	Gila River near Cochran	ASARCO	Unused	33 6 18	111 9 22	3663079	485641.5	1,650	30	N/A	20	unknown	59	1956	Possible duplicate wel 1999. Equipped with
										22.7	11/18/1996					
D-04-12)07aab	unknown	Gila River near Cochran	Unknown	Unused	33 6 18	111 9 22	3662977	485356.53	1,650	22.6 22.22	3/4/1998 9/26/2017	16	unknown	unknown	unknown	GWSI well 330618111 culvert; torch-cut slots
(D-04-12)16ddb	55-803306	NW of TSF	AZ State Land Deparment	Stock	33 4 18	111 7 18	3660101.96	488650.26	2,115	19.4	12/3/1996	none	open	28	1919	Legacy windmill well. the well gathers water
(D-04-12)19ac	55-631448	Downstream NW of TSF	Rick Bader	Stock	unknown	unknown	3659447.11	485029.76	1,901	dry 150.6	10/13/2017 11/18/1996	8	unknown	unknown	unknown	Legacy well - No inform 10/15/1985; windmill;
										149.5 149.43	3/4/1998 9/26/2017					
(D-04-12)19b		Downstream of TSF	BLM - Phoenix District	Stock	unknown	unknown	unknown	unknown	unknown	N/A	N/A	6	unknown	150		Legacy well. Appears Collared in alluvium. F
(D-04-12)23dd	55-631445	NW of TSF	Rick Bader	Stock	33 3 44	111 5 44	unknown	unknown	unknown	74.3	11/19/1996	8	unknown	unknown	unknown	Old windmill well intial stock well; could be a Transferred ownership
(D-04-12)23dd	55-631446	NW of TSF	Rick Bader	Stock	unknown	unknown	unknown	unknown	unknown	71.6 N/A	3/4/1998 N/A	unknown	unknown	unknown	unknown	Twinned well with the
(D-04-12)31da	55-631442	W of Donnelly Wash	Rick Bader	Stock	unknown	unknown	3655385.13	485597.34	2,220	0.04	9/26/2017	2	unknown	unknown	unknown	showing owner transfe from Fitch Plastering (Legacy well. Donnelly
(D-04-12)31da	unknown	W of Donnelly Wash	Rick Bader	Stock	unknown	unknown	3655392.01	485593.01	2,220	flowing	9/26/2017	8	unknown	unknown	unknown	Transferred ownership granite and diabase. Second well at Donne
										flowing	10/13/2017	-				TD = 37.74 on 10/13/2
(D-04-12)34ac		TSF Footprint; W edge	Rick Bader	Stock	unknown	unknown	3655699.69	489402.21	2,499	32.49	9/26/2017	6	unknown	unknown	unknown	Legacy windmill well. with assistance from r 10/15/1985.
(D-04-12)36aab	55-224221	TSF Footprint	Timious Prodromas Ecclesiastical Retreat	Domestic & Stock	unknown	unknown	unknown	unknown	unknown	N/A	N/A	5	600 - 800	800	2014	Well drilled to accomp on file.
(D-04-13)29cda	55-615337	E of TSF; E of drainage div.	AZ State Land Deparment							26	N/A	8	unknown	26	unknown	Legacy stock well? C find well; concrete tan
(D-04-13)30aba	55-645881	Just off F-K Road N of TSF	Jesse Aldridge	Stock	unknown	unknown	unknown	unknown	unknown	20	N/A	unknown	dug	70	1918	Legacy windmill well.
(D-04-13)30aba	55-615338		AZ State Land Department	Stock	33 3 36	111 3 14	3657983.59	494898.59	3,100	20.7	11/19/1996	8	unknown	unknown	unknown	Well only found on GV 55-645881. Abandon
										10 86.65	3/4/1998 8/30/2017					Water level by RC; pu pond is dry, too; casin
										90	10/13/2017					Old windmill about 50' obstruction at 99.39'.
(D-04-13)30cab	55-221504	Off NE corner	AZ State Land Department	Stock	33 3'9.2"N	111 2'21.93"W	3657117.63	494760.43	3,050	200	2013	7	Open borehole from 19 to 1,695	1,695	2012	Aven Associates explo with a submersible pu well with a pumping W imaged record.
										PWL > 465	8/30/2017					Water level by RC; so of water; red light on C however, intermittent I into well; possible flow
(D-04-13)30xxx	55-914122		AZ State Land Department (drilled by Aven Associates as exploration hole)	Mineral Exploration											2012	This is the same well a well and then converte an abandoment permi wells drilled by Aven A information. The well v
(D-04-13)31bbb	55-645886	TSF Footprint	Gilford Mahaffy	Water Production	33 2 46	111 3 53	unknown	unknown	unknown	30	N/A	48	unknown	80	1940	Legacy well
(D-04-13)33cdd	55-645883	W of TSF Footprint	H Z LLC	Water Production	unknown	unknown	unknown	unknown	unknown	32.7 N/A	11/18/1996 N/A	unknown	unknown	40	unknown	Legacy well. RC atter
(D-05-12)13dab	55-577652	S of F-K Raod and TSF	Thomas C Fletcher	Domestic	unknown	unknown	unknown	unknown	unknown	200	N/A	4.5	280 - 320	320	2000	Private well. Reported
(D-05-12)13dbb		S of F-K Raod and TSF	Victoria Oliver	Domestic	unknown	unknown	unknown	unknown	unknown	200	N/A	4.5	255 - 295	295	1998	Private well.
(D-05-12)15aca	55-565774	Donnelly Wash S of TFS	McLean Farms	Domestic	unknown	unknown	unknown	unknown	unknown	120	N/A	4.5	140 - 180	180	1998	Private well.

	• •
Comments	Alternate File No.
vell with GWSI 330618111092201. Stock/domestic well transferred to ASARCO in th a 600 gpm pump in 1982; no pump in 1996.	35-45015
11092201; TD = 27.18 on 9/26/2017; 16-inch casing set in 3.5 ft diameter concrete ots. Possible duplicate with 55-635862. Collared in floodplain alluvium.	none
II. Hand dug. 4 ft x 4 ft concrete vault. Rancher uses this well in the wet years when ter; TD 19' on 10/13/2017. Collared in alluvium.	none
ormation on file. Transfer of ower from Fitch Plastering Corporation to Rick Bader II; rods detached; possibly the same as 55-642330. Also GWSI 330423111093501.	78-115434
rs to be a windmill. May be able to tag a water level. Possibly the same as 55-631448. . Fitch Plastering #1123 in 1982.	
ially owned by the Tea Cup Ranch and the Fitch Plastering Corporation. Probably a a potentially open well with a water level. No well construction details found. hip from Fitch Plastering Corporation to Rick Bader 10/15/85.	78-115431
ne above? Perhaps a mistake by ADWR. There are two separate well images on file sfering ownership though, implying two wells may actually exist. Transferred ownershi g Corporation to Rick Bader 10/15/85.	78-115432
lly Ranch well. Windmill, defunct, with 2-inch column. TD = 28.25 on 10/13/2017. hip from Fitch Plastering Corporation to Rick Bader 10/15/85. Collared in Precambrian	78-115428
nelly Ranch corral. Artesian. Root encircled 8-inch casing. 3/2017.	
II. West of stock tank; equipped with gasoline powered jack. Could potentially sample n rancher. Transferred ownership from Fitch Plastering Corporation to Rick Bader	78-115433
npany the purhcase of the Timious Prodromas Ecclesiastical Retreat. No hydro data	
Crowder, T.J. grazing lease 05-3391 on record; RC visits site on 8/30/2017 but cannol ank is cracked and empty; M&A could not locate well on 10/13/2017.	none
II. Duplicate registration with 55-615338. Windmill abandoned in 2006.	none
GWSI map and registry. Deepened in October 2000? Duplicate registration with onment report for windmill 2006; grazing lease 05-3391.	none
pump in well; solar powered; but tank is dry; pump probably off for quite some time; sing is 8.75-inch OD. 50' south is grouted in (55-645881). Red tank above well is full and overflowing. TD or	
'. Water level difficult to measure; seems like cascading water.	
ploration borehole. Well located on ASLD land but leased to G&H Cattle. Well pumped pump for 50 minutes from 200' static WL at 20 gpm and saw a 440' drawdown in the WL of 640'. Pump installed in 2013. Detailed geologic logs for this well found in	none
solar pump in well; probably runs intermittently; NE trough a mile or two to the NE is ful n Grundfos controls is on; water level meter got hung up at 465' and well was still dry; nt beeps on the meter and a wet meter tape on retrieval indicates that water is trickling ow in well from shallow to deep zones?	
Il as 55-221504, according to ASLD letter in 55-221504 file - was drilled as exploration inted to stock well. This is a permitting mistake for well 55-221504. This seems to be mit? No substantial evidence of this being an actual well. Permitting for 4 exploration in Associates in 2012. Possibly abandoned some?. Ownership given to ASLD. No hydro il was converted to a stock well. Land is leased by Aven Associates.	none
	none
tempts visit on 8/30/2017 but there is a gate.	none
edly 40' of drawdown during pumping test.	none
	none
	none



TABLE 1. SUMMARY OF INFORMATION FOR WELLS IN THE PEG LEG RECONNAISSANCE AREA

Cadastral	Well Registry #	General Location	Owner	Use	Latitude	Longitude	Northing UTM 12 NAD83 (meters)	Easting UTM 12 NAD83 (meters)	Elevation of Land Surface (feet amsl) ^a	Depth to Water (feet bls) ^b	Date	Casing Diameter (inches)	Perforated Interval (feet bls)	Drill Depth (feet)	Date Drilled	Comments	Alternate File No.
(D-05-13)06aca	55-615373	TSF Footprint	AZ State Land Deparment	Stock	33 1 36	111 3 11	unknown	unknown	unknown	41	N/A	7	unknown	360	1964	Legacy windmill stock well; Crowder, T.J. Grazing Lease 05-3391.	none
										78.2	11/18/1996						
										35.4	3/4/1998						
(D-05-13)07bcc	55-616461	S of TSF; N of F-K Road	AZ State Land Deparment	Unknown	33 0 40	111 3 53	unknown	unknown	2,905	40	N/A	7	unknown	unknown	prior to 195	2 Legacy well; drilled prior to 1952; GWSI well 330040111035301; duplicate or ADWR 55-631444; GWSI water quality data from 8/20/1996 SC = 830; F = 0.7; pH = 7.1; t = 24oC; ALK = 297	none
										256.6	11/18/1996						
										256.3	3/4/1998						
(D-05-13)07bcc	55-631444	S of TSF; N of F-K Road	Rick Bader	Stock	33 0 40	111 3 52	3652542.8	493902.2	unknown	N/A	N/A	N/A	unknown	unknown	unknown	Duplicate registration as 55-616461.	
(D-05-13)08bbc	55-641161	S of TSF?	Judith Ann Morris Family Trust	Stock	unknown	unknown	unknown	unknown	unknown	16	N/A	8	unknown	200	1963	Legacy stock well; location not clear.	none

^a amsl = above mean sea level ^b bls = below land surface

N/A = Not available



TABLE 2. SUMMARY OF GROUNDWATER LEVEL MEASUREMENTS AT WELLS IN THE PEG LEG RECONNAISSANCE AREA

Cadastral	Well Registry #	Visited	Owner	Northing UTM 12 NAD83 (meters)	Easting UTM 12 NAD83 (meters)	Elevation of Land Surface (feet amsl) ^a	Depth to Water (feet bls) ^b	Date Measured	Groundwater Elevation (feet amsl)	
(D-04-12)06ddd	55-635862	?	ASARCO	3663079	485641.5	1,650	22.6	3/4/1998	1,627	Possible duplicate
(D-04-12)07aab	unknown	Yes	unknown	3662977	485356.53	1,650	22.22	9/26/2017	1,628	GWSI well 330618
(D-04-12)16ddb	55-803306	Yes	AZ State Land Deparment	3660101.96	488650.26	2,115	dry	10/13/2017		Legacy windmill we water; TD 19' on 10
(D-04-12)19ac	55-631448	Yes	Rick Bader	3659447.11	485029.76	1,901	149.43	9/26/2017	1,752	Legacy well - No in
(D-04-12)19b	55-642330	?	BLM - Phoenix District							Legacy well. Same
(D-04-12)31da	55-631442	Yes	Rick Bader	3655385.13	485597.34	2,220	0.04	9/26/2017	2,220	Donnelly Ranch we TD = 28.25 on 10/1
(D-04-12)31da	unknown	Yes	Rick Bader	3655392.01	485593.01	2,220	flowing	9/26/2017	2,223	Second well at Don stickup; TD = 37.74
(D-04-12)34ac	55-631447	Yes	Rick Bader	3655699.69	489402.21	2,499	32.49	9/26/2017	2,467	Windmill west of sto sample with assista
(D-04-13)30aba (D-04-13)30aba	55-645881 55-615338	Yes Yes	Jesse Aldridge AZ State Land Department	3657983.59	494898.59	3,100	86.65	8/30/2017	3,013	Legacy windmill we Well only found on 55-645881?; solar p quite some time; po grouted in. Well wa and overflowing. T cascading water.
(D-04-13)30cab	55-221504	Yes	AZ State Land Department	3657117.63	494760.43	3,050	200	2013	2,850	Aven Associates ex Cattle. Well pumper 20 gpm and saw a in 2013. Detailed ge measurement by R two to the NE is full hung up at 465' and meter tape on retrie shallow to deep zor
(D-04-13)30xxx	55-914122	Yes	AZ State Land Department (drilled by Aven Associates as exploration hole)							M&A: This is the sa was drilled as explo mistake for well 55- evidence of this bei Associates in 2012. Department. No hyd by Aven Associates
(D-05-13)06aca	55-615373	Yes	AZ State Land Deparment	3654254.3	494979.71	3,004	32.13	9/27/2017	2,972	Legacy windmill sto

^a amsl = above mean sea level

^b bls = below land surface

Comments

te with GWSI well 330618111092201.

18111092201; possible duplicate with 55-635862.

well. Rancher uses this well in the wet years when the well gathers 10/13/2017.

information on file. Windmill; rods detached.

ne as 55-631448?

well. Windmill defunct, with 2-inch column pipe.

0/13/2017.

Donnelly Ranch corral. Artesian. Root encircled 8-inch casing with 2.8-foot .74' bls on 10/13/2017.

stock tank; equipped with gasoline powered jack. Could potentially stance from rancher.

well. Well abandoned in 2006.

on GWSI map and registry. No owner listed. Could it be the same well as ar powered pump in well; 8/30/2017 tank is dry; pump probably off for pond is dry; casing is 8.75-inch OD. Old windmill about 50' south is was pumping on 10/13/2017; WL = 90 feet; red tank above well is full TD or obstruction at 99.39'. Water level difficult to measure; seems like

exploration borehole. Well located on state land but leased to G&H ped with a submersible pump for 50 minutes from 200' static WL at a 440' drawdown in the well with a pumping WL of 640'. Pump installed I geologic log for this well found in imaged record. Attempted water level RC; solar pump in well; probably runs intermittently; NE trough a mile or full of water; red light on Grundfos controls is on; water level meter got and well was still dry; however, intermittent beeps on the meter and a wet trieval indicates that water is trickling into well; possible flow in well from zones.

same well as 55-221504, according to ASLD letter in 55-221504 file ploration well and then converted to stock well. Likely a permitting 55-221504. This seems to be an abandonment permit? No substantional being an actual well. Permitting for 4 exploration wells drilled by Aven 12. Possibly abandoned some?. Ownership given to AZ State Land hydro information. The well was converted to a stock well. Land is leased tes.

stock well; Crowder, T.J. Grazing Lease 05-3391.



TABLE 3. COMMON CONSTITUENTS AND ROUTINE PARAMETERS FOR PEG LEG RECONNAISSANCE INVESTIGATIONS

SAMPLE LOCATION	SAMPLE IDENTIFIER/	SAMPLE					COI	MMON	CONSTI	UENTS	^a (mg/L)) ^b					RO	UTINE PARA	METERS		ANALYTICAL
	DESCRIPTION	DATE															FIEL	D	LABOR	RATORY	LABORATORY
			Ca	Mg	Na	к	CI	CO ₃ ^C	HCO₃ ^C	SO₄	SiO₂	Br	F	NO₃ + NO₂	TDS	TEMP	рΗ	SC	рΗ	SC	
														(as N)		(°C) ^d		(µS/cm) ^e		(µS/cm)	
Donnelly Ranch Well	RESH-1000386	27-Sep-17														20.1	8.90	589			
Donnelly Ranch Well	RESH-1000386	27-Sep-17	6.46	0.28	109	1.22					19.3										SVL
Donnelly Ranch Well	RESH-1000386	27-Sep-17					17.7	1.7	107.7	132		0.09 j	10.7	0.938	349				8.44	587	SVL
Donnelly Ranch Well	RESH-1000386	27-Sep-17	6.61	0.31	110	1.43					20.5										SVL
Tea Cup Ranch Well	RESH-1000380	27-Sep-17														24.7	7.04	831			
Tea Cup Ranch Well	RESH-1000380	27-Sep-17	103	19.5	38.2	2.89					38.1										SVL
Tea Cup Ranch Well	RESH-1000380	27-Sep-17					24.0	ND	365	58.6		0.22	0.677	15.2	523				7.62	860	SVL
Tea Cup Ranch Well	RESH-1000380	27-Sep-17	104	19.6	39.3	3.06					39.7										SVL
Arizona Numeric Aquifer Water Quality Standards													4.0	10							

Values in red are above Arizona numeric water quality standards

Values in blue indicate that detection limit exceeds Arizona numeric water quality standard

--- = Not available, not applicable

- -- = Not calculated due to non-detect
- * = Value reported as Na+K

- Shading indicates dissolved results Shading indicates total results
- Shading indicates total recoverable results
- Shading indicates unknown filtration or no filtration method provided for analyses

^a Ca = Calcium Mg = Magnesium Na = Sodium K = Potassium CI = Chloride CO₃ = Carbonate ion HCO₃ = Bicarbonate ion SO₄ = Sulfate SiO₂ = Silica Br = Bromide F = Fluoride NO₃+NO₂ (as N) = Nitrate plus Nitrite, in equivalent milligrams of nitrogen per liter TDS = Total dissolved solids

^b mg/L = milligrams per liter

^C Carbonate and Bicarbonate ions not reported directly by the laboratory are calculated from values reported as calcium carbonate

d TEMP (°C) = Temperature, in degrees Celsius

^e SC (µS/cm) = Specific Conductance in microsiemens per centimeter

Explanation of Codes

Absent = Analyte not present ge = Greater than or equal to reported value i = Insufficient sample j = Estimated value j+ = Estimated value, high bias j- = Estimated value, low bias Lost = Sample lost in processing n = Not measured na = Not available ND = Not Detected np = Analyte not applicable Present = Analyte was detected g = Uncertain value r = Unusable data < = Less than reported detection limit > = Greater than reported value
 d = Diluted. Diluted samples are indicated only when value is estimated. DUP = Field Duplicate LD = Laboratory duplicate SP = Split sample SPD = Split-Duplicate



TABLE 4. TRACE CONSTITUENTS FOR PEG LEG RECONNAISSANCE INVESTIGATIONS

SAMPLE LOCATION	SAMPLE	SAMPLE										TRACE	CONSTI	UENTS ^a	(mg/L) ^b										ANALYTICAL
	IDENTIFIER/ DESCRIPTION	DATE	Al	Sb	As	Ва	Ве	В	Cd	Cr	Со	Cu	CN	Fe	Pb	Mn	Hg	Мо	Ni	Se	Ag	S	ТІ	Zn	LABORATORY
Donnelly Ranch Well	RESH-1000386	27-Sep-17	<0.04	r	0.0707	0.0178	<0.0010	0.177	<0.000038	<0.0019	<0.0013	<0.00011		<0.045	<0.000065	<0.0049		0.017	<0.0027	0.0004 j	<0.000036		<0.00003	0.003 j	SVL
Donnelly Ranch Well	RESH-1000386	27-Sep-17											<0.0036									<0.22			SVL
Donnelly Ranch Well	RESH-1000386	27-Sep-17	<0.02	<0.000033	0.0628	0.0204	<0.0005	0.179	<0.000038	<0.0010	<0.0007	<0.00011		<0.023	<0.000065	<0.0025		0.019	<0.0014	<0.0004	<0.000036		<0.00003	0.004 j	SVL
Tea Cup Ranch Well	RESH-1000380	27-Sep-17	<0.04	<0.000033	0.00213 j	0.0428	<0.0010	0.082	<0.000038	<0.0019	<0.0013	0.00330		<0.045	0.00263 j	<0.0049		0.005 j	<0.0027	0.0011 j	<0.000036		<0.00003	0.016	SVL
Tea Cup Ranch Well	RESH-1000380	27-Sep-17											<0.0036									<0.22			SVL
Tea Cup Ranch Well	RESH-1000380	27-Sep-17	<0.02	<0.000033	0.00179 jd	0.0452	<0.0005	0.084	<0.000038	<0.0010	<0.0007	0.00489		<0.023	0.00426	<0.0025		0.006 j	<0.0014	0.0009 jd	<0.000036		<0.00003	0.018	SVL
Arizona Numeric Aquifer Water Quality Standa	rds			0.006	0.05	2.0	0.004		0.005	0.1			0.20		0.05		0.002		0.1	0.05			0.002		

Values in red are above Arizona numeric water quality standards Values in blue indicate that detection limit exceeds Arizona numeric water quality standard = Not available, not applicable = Not calculated due to non-detect Shading indicates dissolved results Shading indicates total resource results Shading indicates total recoverable results Shading indicates unknown filtration or no filtration method provided for analyses	a AI = Aluminum Sb = Antimony As = Arsenic Ba = Barium Be = Beryllium B = Boron Cd = Cadmium Cr = Chromium (total) Co = Cobalt Cu = Copper CN = Cyanide (amenable)	Fe = Iron Pb = Lead Mn = Manganese Hg = Mercury Mo = Molybdenum Ni = Nickel Se = Selenium Ag = Silver S = Sulfide TI = Thallium Zn = Zinc	^b mg/L = milligrams per liter	Explanation of Codes Absent = Analyte not present ge = Greater than or equal to reporter i = Insufficient sample j = Estimated value j+ = Estimated value, high bias j- = Estimated value, low bias Lost = Sample lost in processing n = Not measured na = Not available ND = Not Detected np = Analyte not applicable
---	--	---	--	---

reported value

Present = Analyte was detected q = Uncertain value r = Unusable data < = Less than reported detection limit > = Greater than reported value d = Diluted. Diluted samples are indicated only when value is estimated. DUP = Field Duplicate LD = Laboratory duplicate SP = Split sample SPD = Split-Duplicate



TABLE 5. RADIOLOGICAL DATA FOR PEG LEG RECONNAISSANCE INVESTIGATIONS

SAMPLE LOCATION	SAMPLE	SAMPLE			ANALYTICAL						
	IDENTIFIER/ DESCRIPTION	DATE	Adjusted Gross Alpha ^b (pCi/L)	Gross Alpha (pCi/L)	Gross Beta (pCi/L)	Ra-226 (pCi/L)	Ra-228 (pCi/L)	Ra-226 + Ra-228 (pCi/L)	Total U (pCi/L)	Total U (mg/L) [°]	LABORATORY
Donnelly Ranch Well	RESH-1000386	27-Sep-17	1.2	5.6 ± 3.1	<11	0.05 ± 0.08	<0.89	0.05		0.0062	ACZ
Tea Cup Ranch Well	RESH-1000380	27-Sep-17	-0.82	16 ± 5	9.9 ± 3.8	0.2 ± 0.08	<0.81	0.2		0.0233	ACZ
Arizona Numeric Aquifer Water Quality Standards			15 pCi/L		50 pCi/L			5 pCi/L			

Values in red are above Arizona numeric water quality standards

Values in blue indicate that detection limit exceeds Arizona numeric water quality standard

^a Ra-226 = Radium 226	< = Less than reported detection limit
Ra-228 = Radium 228	= Not available, not applicable
U = Uranium	= Not calculated due to non-detect
b pCi/L = picocuries per liter	c mg/L = milligrams per liter

^d pCi/L alert level for EPA and Arizona Numeric Standard of 4 mrem/year (milliroentgen equivalent man per year)

Explanation of Codes

Absent = Analyte not present ge = Greater than or equal to reported value i = Insufficient sample j = Estimated value j = Estimated value j+ = Estimated value, high bias j- = Estimated value, low bias Lost = Sample lost in processing n = Not measured na = Not available ND = Not Detected na = Autor and income np = Analyte not applicable

Present = Analyte was detected q = Uncertain value r = Unusable data < = Less than reported detection limit < = Less than reported detection limit > = Greater than reported value d = Diluted. Diluted samples are indicated only when value is estimated. DUP = Field Duplicate LD = Laboratory duplicate DP = Celt exercise SP = Split sample SPD = Split-Duplicate



TABLE 6. RADIOISOTOPE DATA FOR PEG LEG RECONNAISSANCE INVESTIGATIONS

SAMPLE LOCATION	SAMPLE	SAMPLE	RADIOISOTOPE DATA							
	IDENTIFIER/ DESCRIPTION	DATE	³H (TU) ^a	¹⁴C (pmC) ^b	Sr (ppm) ^c	⁸⁷ Sr/ ⁸⁶ Sr ^d	²³⁴ U (pCi/L) ^e	²³⁵ U (pCi/L) ^f	²³⁸ U (pCi/L) ^g	
Donnelly Ranch Well	RESH-1000386	27-Sep-17					2.3 ± 1.2	<0.89	2.14 ± 1.2	
Tea Cup Ranch Well	RESH-1000380	27-Sep-17					11 ± 2.5	<0.88	5.82 ± 2	
a^{3} = Tritium tritium unit (1 TL = 1 tritium at	iom por 1018 stomp of hydrog	20)			Explanation	n of Codes				

--- = Not available, not applicable

-- = Not calculated due to non-detect

a ³H = Tritium; tritium unit (1 TU = 1 tritium atom per 10¹⁸ atoms of hydrogen)

b ¹⁴C = carbon-14; pmC = percent modern carbon

c Sr = strontium; ppm = parts per million

d Mass of strontium-87 isotope divided by mass of strontium-86 isotope

e Uranium-234 isotope; pCi/L = activity in picoCuries per liter

f Uranium-235 isotope; pCi/L = activity in picoCuries per liter

g Uranium-238 isotope; pCi/L = activity in picoCuries per liter

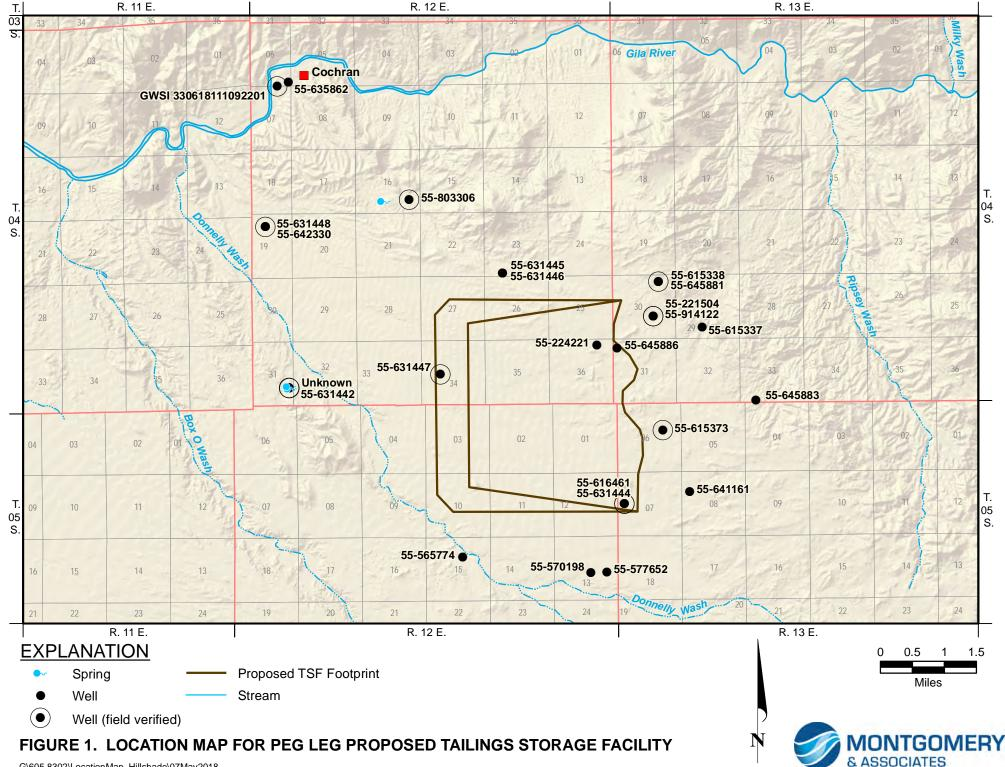
h Activity of uranium-234 isotope divided by activity of uranium-238 isotope

Absent = Analyte not present ge = Greater than or equal to reported value i = Insufficient sample j = Estimated value j+ = Estimated value, high bias j- = Estimated value, low bias Lost = Sample lost in processing n = Not measured na = Not available ND = Not Detected np = Analyte not applicable

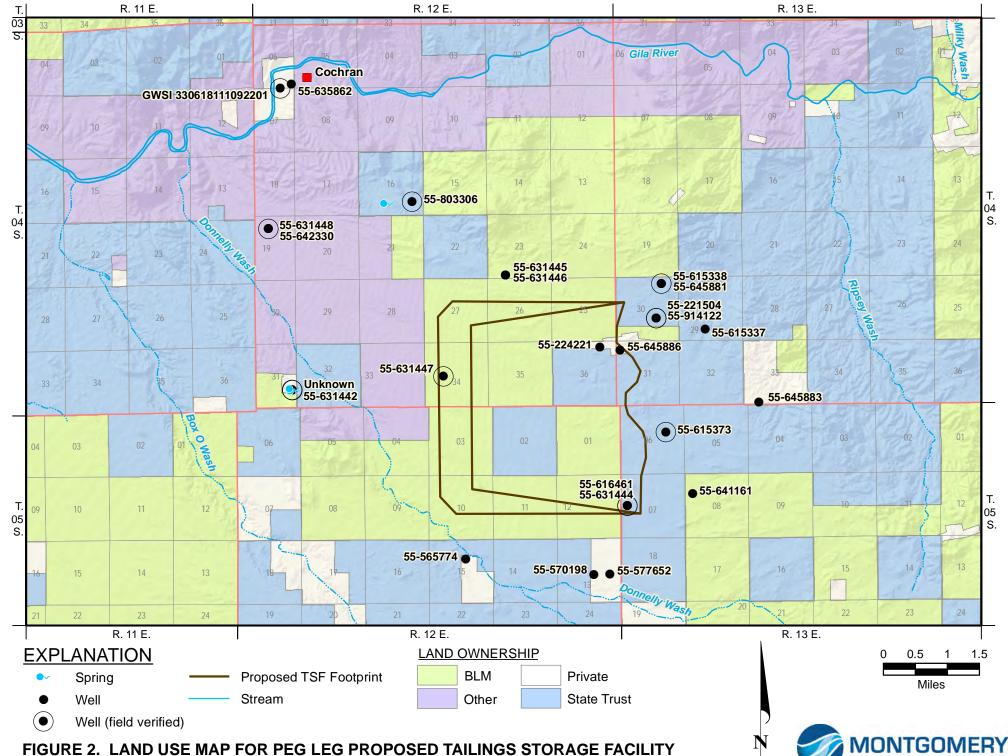
Present = Analyte was detected q = Uncertain value r = Unusable data < = Less than reported detection limit > = Greater than reported value d = Diluted. Diluted samples are indicated only when value is estimated. d = Diluted. Diluted samples DUP = Field Duplicate LD = Laboratory duplicates SP = Split samples SPD = Split-Duplicates

²³⁴ U/ ²³⁸ U ^h	ANALYTICAL LABORATORY
1.1	ACZ
2	ACZ



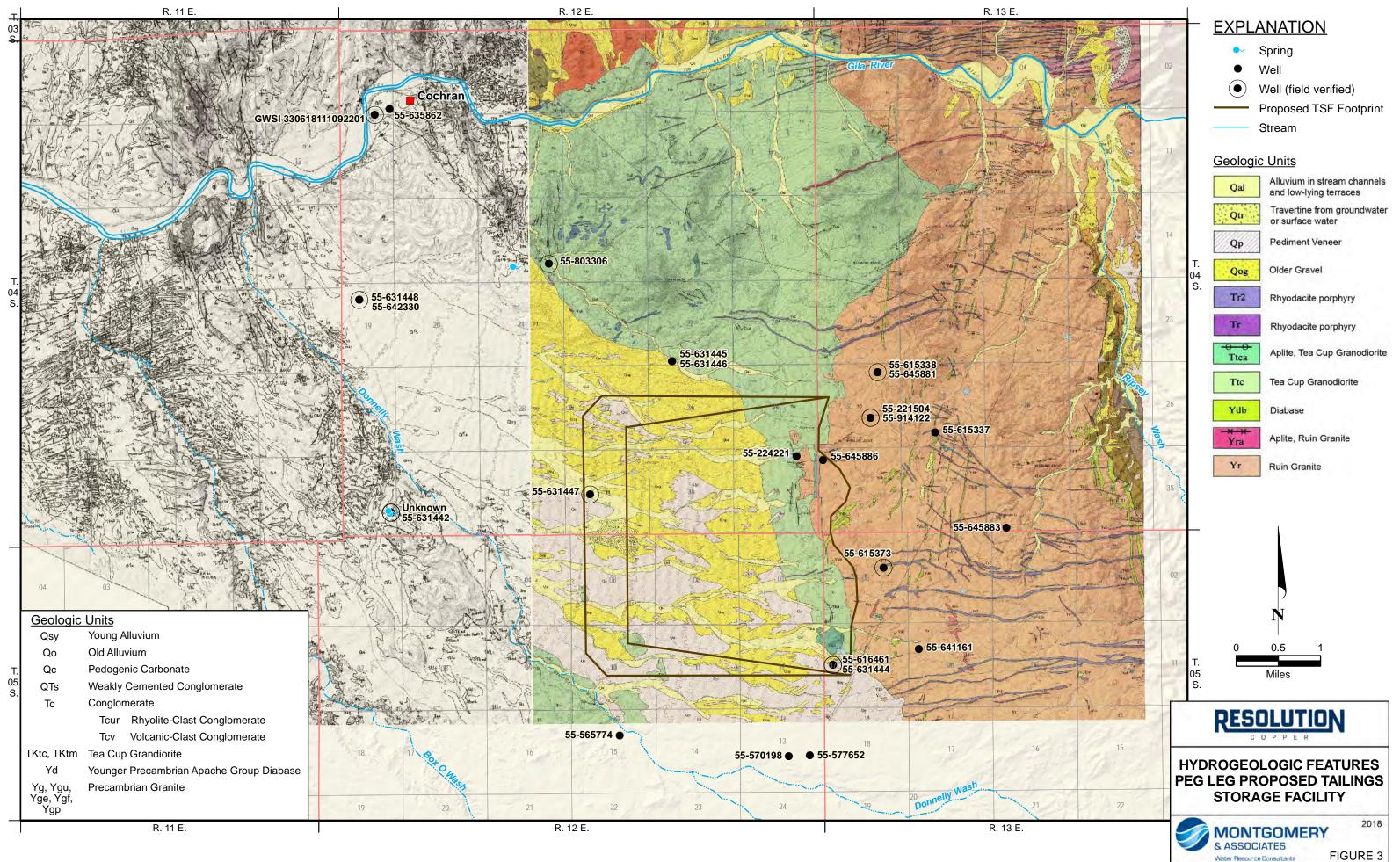


 $G\05.8302\LocationMap_Hillshade\07May2018$



& ASSOCIATES

G\605.8302\LandUse_Hillshade\07May2018



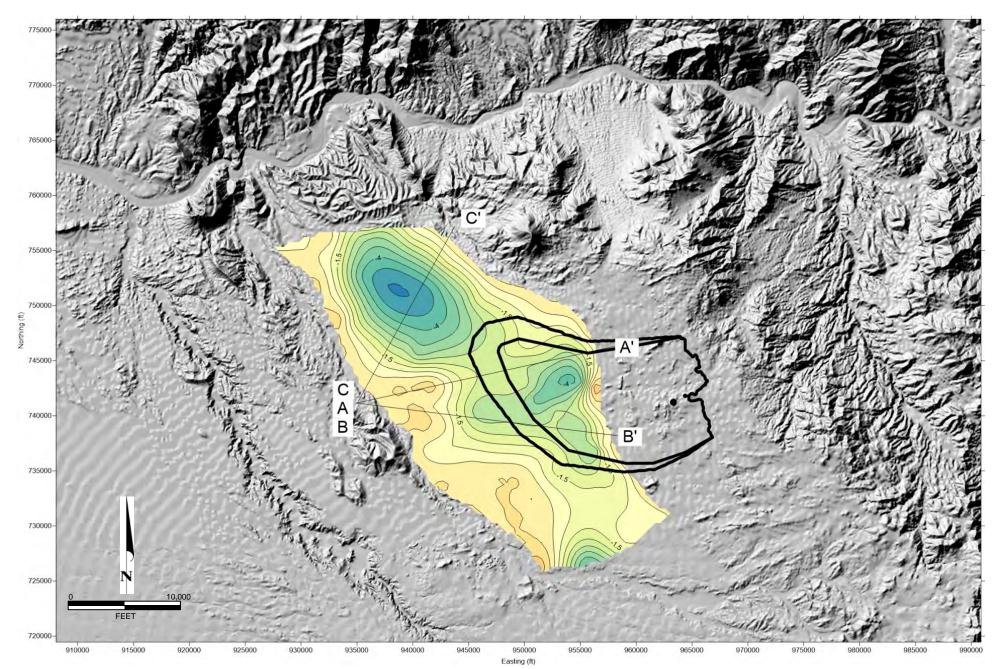
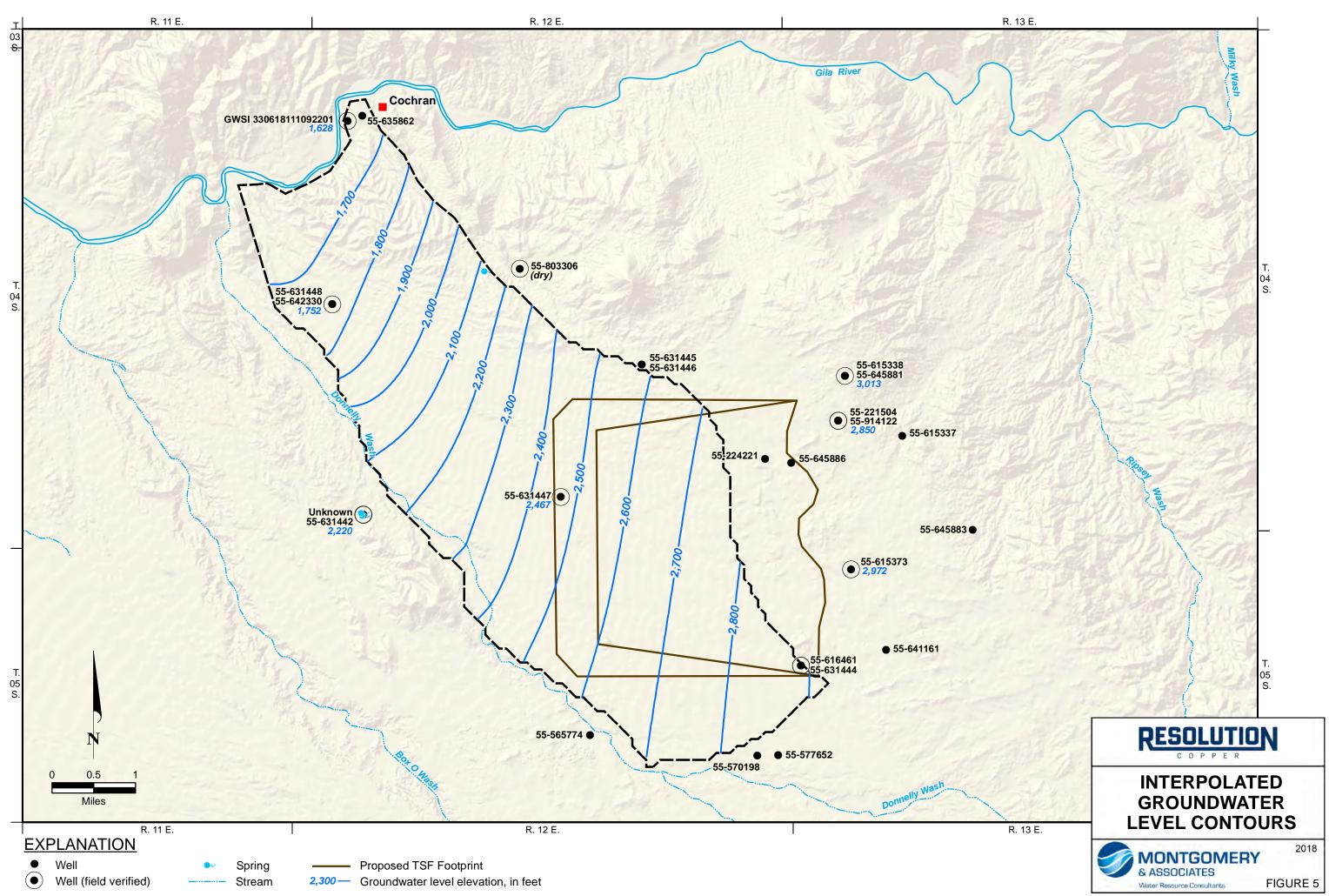


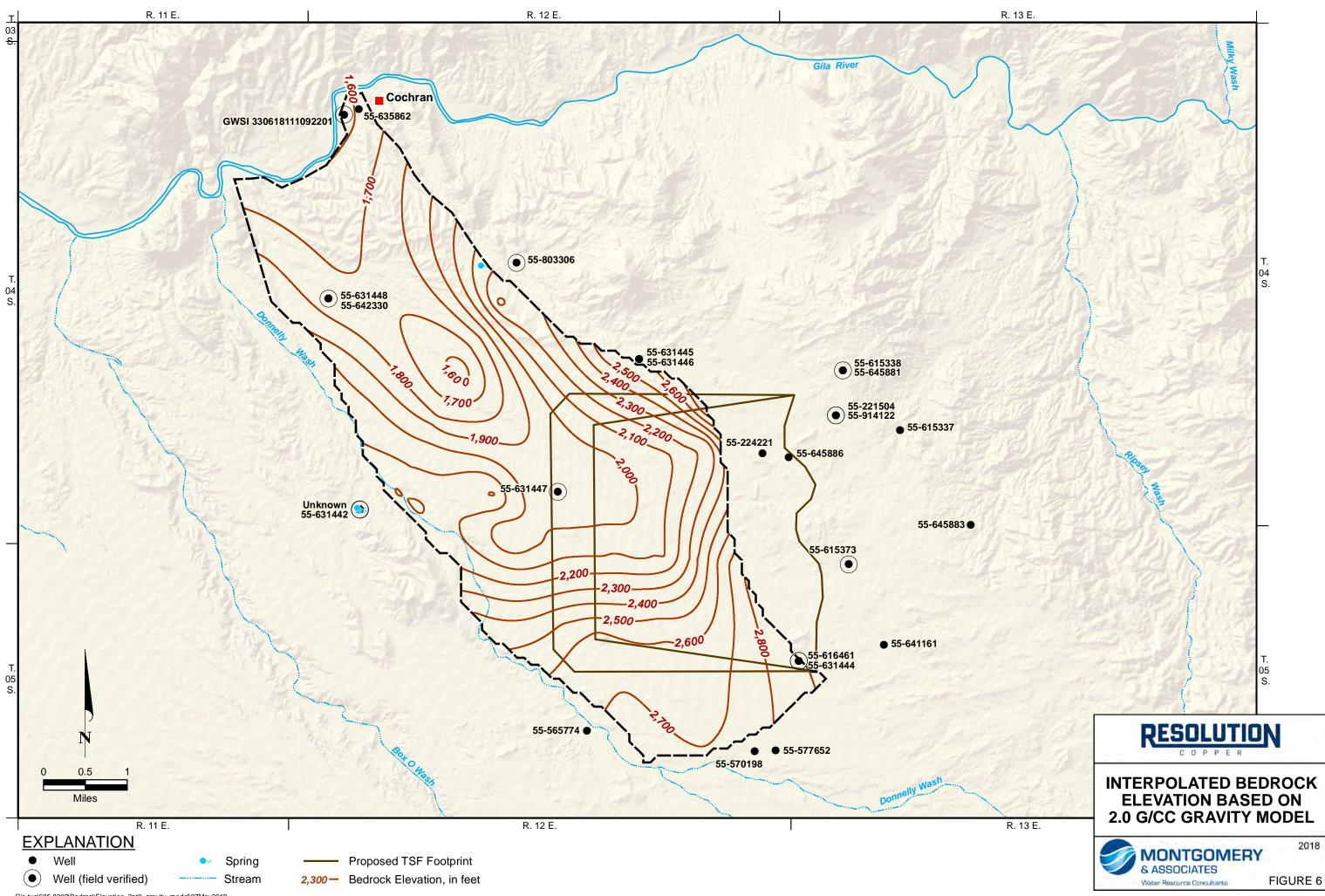
FIGURE 4. FOCUSED RESIDUAL BOUGUER ANOMALY

(hydroGEOPHYSICS, Inc. (2017), Figure17)

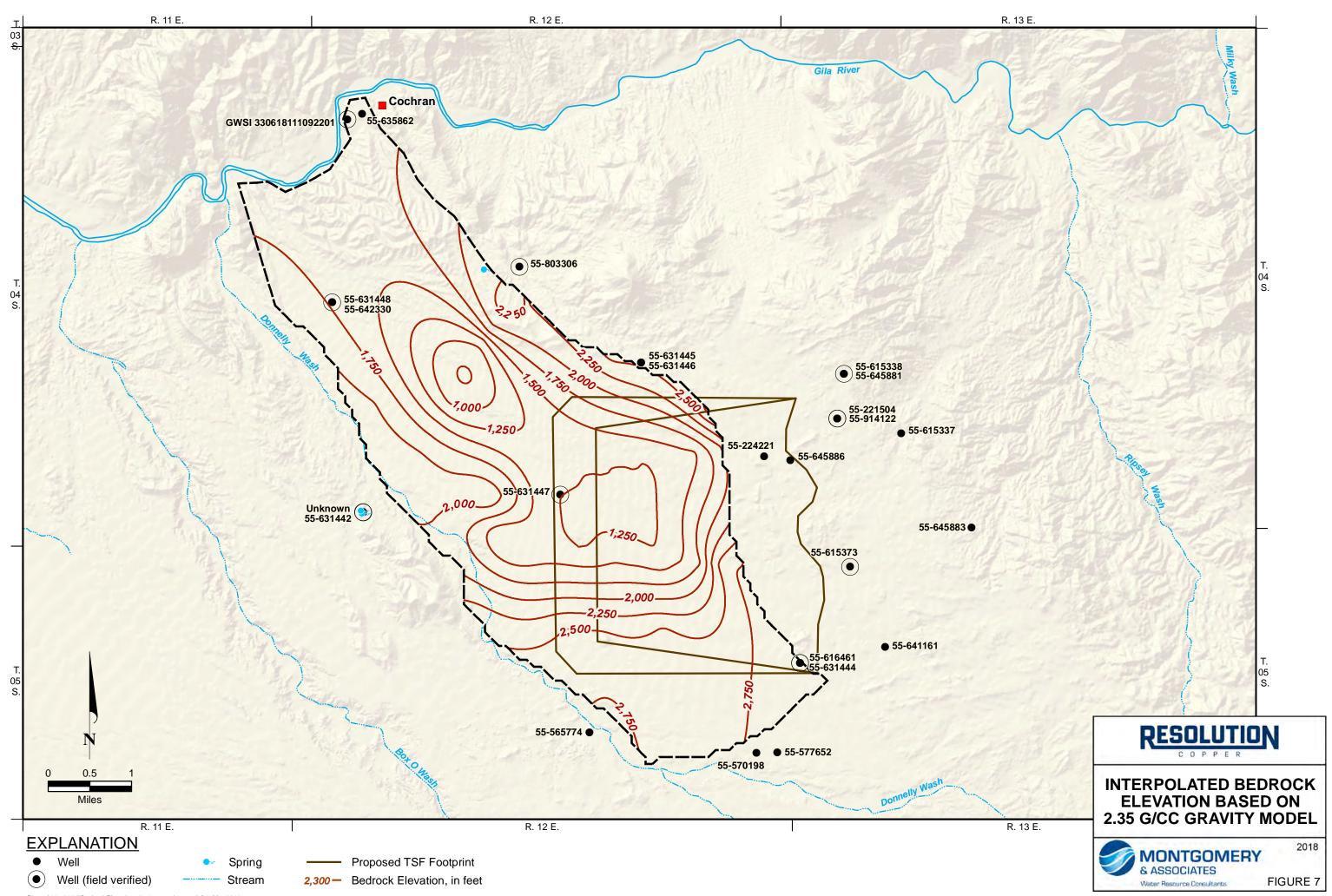
Drafting\605.8302\Figure_FocusedResidualBougerAnomaly.doc\26Feb2018



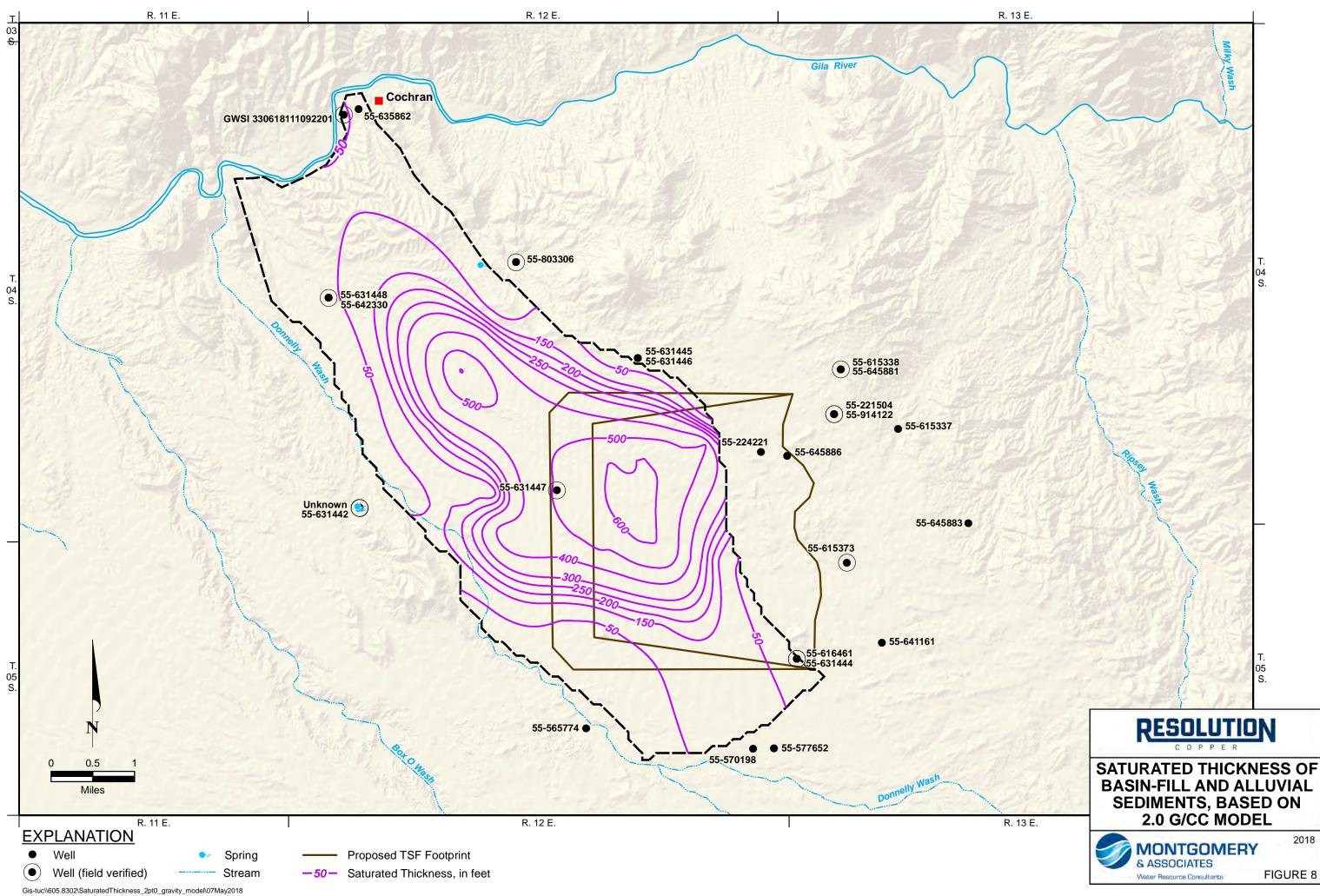
Gis-tuc\\605.8302\GWL_contours\07May2018

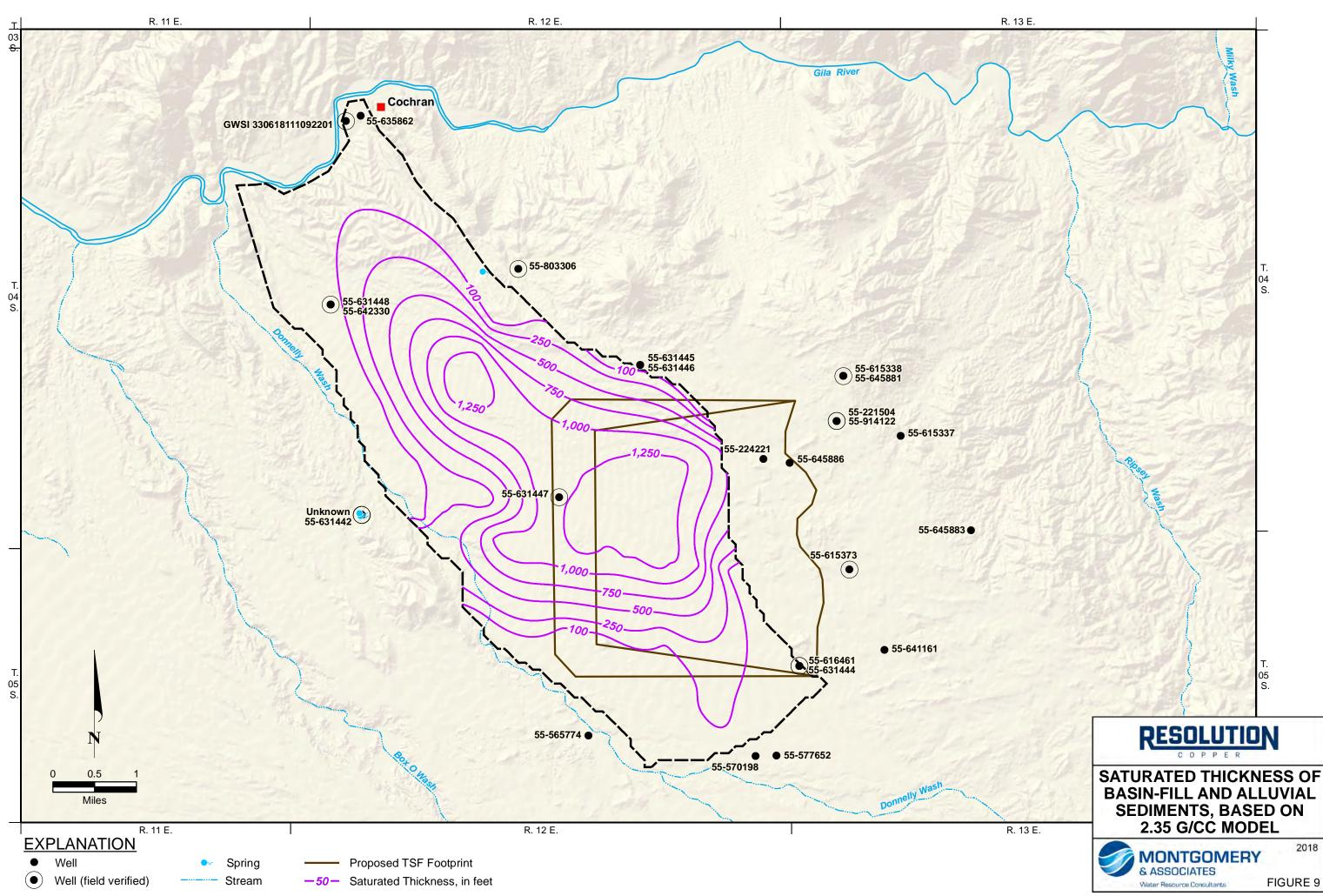


 $Gis-tuc\hlow{605.8302\lectrockElevation_2pt0_gravity_model\low{07May2018}$



 $Gis-tuc\char{605.8302}\BedrockElevation_2pt35_gravity_model\07May2018$





 $Gis-tuc \hfillow 605.8302 \h$



Appendix A

Photographs of Field-verified Wells in the Peg Leg Area




PHOTO 1. Gila River floodplain unregistered well (D-04-12)7aab / GWSI 330618111092201; possibly the same as (D-04-12)06ddd / 55-635862





PHOTO 2a. Windmill well below Grayback Mountain (D-04-12)16ddb / 55-803306



PHOTO 2b. Close up of (D-04-12)16ddb / 55-803306





PHOTO 3. Well 55-642330 / GWSI 330423111093501; possibly the same as (D-04-12)19ac / 55-631448





PHOTO 4a. Donnelly Ranch windmill (D-04-12)31da / 55-631442



PHOTO 4b. Donnelly Ranch artesian well - (D-04-12)31da / unregistered





PHOTO 5a. Windmill well (D-04-12)34ac / 55-631447



PHOTO 5b. Close up of (D-04-12)34ac / 55-631447





PHOTO 6a. Well (D-04-13)30aba / 55-615338; replacement well for 55-645881



PHOTO 6b. Well (D-04-13)30aba / 55-645881; abandoned in 2006





PHOTO 7. Aven Associates deep mineral exploration borehole (D-04-13)30cab / 55-221504; duplicate registration with 55-914122





PHOTO 8a. Well (D-05-13)06aca / 55-615373



PHOTO 8b. Close up of (D-05-13)06aca / 55-615373





PHOTO 9. Tea Cup Ranch well (D-05-13)07bcc / 55-631444; duplicate registration with 55-616461



Appendix B

Imaged Records from the Arizona Department of Water Resources 55 Well Registry Database

.

DEPARTMENT OF WATER RESOURCES 99 EAST VIRGINIA AVENUE PHOENIX, ARIZONA 85004



.....

REGISTRATION OF EXISTING WELLS

READ INSTRUCTIONS ON BACK OF THIS FORM BEFORE COMPLETING PRINT OR TYPE - FILE IN DUPLICATE

					<u>U8</u>
				FOR OFFICE USE	DNLY
	REGISTRATION FEE (CHECK ONE)		REGISTRAT	ION NO. 55-63	5862
				(4 - 12) 6 a	
	(EMPT WELL (NO CHARGE)		FILED 6-	10-82 AT	4Pm
N	DN-EXEMPT WELL – \$10.00		INA	()	,
		I'Z S. O.K.	АМА		· · · ·
1.	Name of Registrant:	`			
	FRANK A LUNCH	OC		4	
	541 W Roosevelt	Coo	lidge	Aniz	85228
	(Address)	(City		(State)	(Zip)
2.	File and/or Control Number under previ	ous groundwater la	aw:		
	DOHO10012AABESI	35-45015			
	(File Number)	(Control Number)		,	
3.	a. The well is located within the				
	of Township	<u>N/S,</u> Range <u>/</u>	2E	<u> </u>	RB & M, in the
	County of PINA		· · · ·		
	b. If in a subdivision: Name of subdiv	ision			/
	Lot No, Address				
					• • • • . • . • . •
4.	The principal use(s) of water (Examp				
	Domestic, Stockway	ten	· · · · · · · · · · · · · · · · · · ·		•
5.	If for irrigation use, number of acres in	rigated from well			
	.	5			
6.	Owner of land on which well is located	. If same as Item	1, check t	this box 🗶	
	(Address)	(City	<u>, </u>	(State)	(Zip)
7					
7.	Well data (If data not available, write N a. Depth of Well <u>59</u>	N/A)			
	20		feet	-	
	EQ.	· · ·	inche	15	
		steel CAS	feet		
		,		na nar minuta	
	۵ د.	-			
		10	956		
	g. Date well completed(Month)	(Day)	(Year)		
8.	The place(s) of use of water. If same a	is Item 3, check t	this box 🖄		
	¼¼¼, Section				
	¼¼¼, Section				
	Attach additional sheet if necessary.			~	
-	1=4-40		4.	0 AF	- 1
9.	date <u>64-82</u> signature o	F REGISTRANT	Juan	wingh	cu
				/ M	ICROFILMED

INSTRUCTIONS FOR COMPLETING REGISTRATION FORM

General Instructions

- A person who owns an "Existing Well" shall register the well, pursuant to A.R.S. 45-593, by filing this form in <u>duplicate</u> with the Department of Water Resources not later than midnight June 14, 1982. The form must be completed and signed. Failure to do so will constitute a violation of A.R.S. 45-593, and may subject the well owner to injunction and/or civil penalties, pursuant to A.R.S. Title 45, Article 12,
- 2. An "Existing Well" means, (1) a well which was drilled on or before June 12, 1980 and which is not abandoned or sealed, or (2) a well which was not completed on or before June 12, 1980, but for which a Notice of Intention to Drill was on file with the Arizona Water Commission on or before June 12, 1980.
- 3. No registration fee is required for Exempt Wells. A \$10.00 registration fee must accompany registration forms for all Non-Exempt Wells.
- 4. An "Exempt Well" means a well having a pump with a maximum capacity of not more than 35 gallons per minute which is used to withdraw groundwater. An Exempt Well may include the non-commercial irrigation of not more than 1 acre of land.
- 5. A "Non-Exempt Well" means a well that is not an "Exempt Well",

INSTRUCTIONS FOR REGISTRATION QUESTIONS

- The Registrant must be the owner of the well and may be an individual, public or private corporation, company, partnership, firm, association, society, estate, trust, any other private organization or enterprise, the United States, any state, territory or country or a governmental entity, political subdivision or municipal corporation organized under or subject to the constitution and laws of this State.
- If you own an existing irrigation well drilled at any time, or any other type of well drilled on or after June 20, 1968, you should have an assigned control and/or file number. Write these numbers in item 2. If you do not know the number, please explain the reason on the form or on an attached sheet.
- a. Fill in the Section Founship and Range in all cases if it is available.
 b. If the well is in a subdivision and you have this information, give the subdivision name, Lot Number, and Address.
- 4. Show all purposes for which the water is used.
- 5. If the well is used for irrigation, give the number of acres irrigated in 1980 from the well.
- 6. If the owner of the land is an individual, give the last name, first name, middle initial. If the owner of the land is a corporation, partnership, firm, etc., fill in the appropriate title.
- 7. Complete the section on Well Data with the most accurate information available to you. If the data is not available, write N/A in the blanks.
- 8. Give the legal description of the place of use of the water. If place of use is in a subdivision and legal description is not available, give the subdivision name, Lot Number and/or address on the blank line.
- 9. The person in whose name a well is registered shall notify the Department of any change in ownership and shall keep all information on the registration record current and accurate. A form entitled "Change of Well Information/Ownership" is available for this purpose. A blank form will be furnished with the returned duplicate copy of the registration form.

ARIZONA DEPARTMENT OF WATER RESOURCES

GROUNDWATER MANAGEMENT SUPPORT SECTION E G E V E MAIL TO: P.O. BOX 458 - PHOENIX, ARIZONA 85001 0458 FOR INFORMATION: CALL MONICA ORTIZ AT (602)417 2470UL 2 2 1999

REQUEST FORM TO CHANGE WELL INFORMATI RECO

Please complete the appropriate section of this request form and return to P.O. Box 458, Phoenix, Arizona 85001-045. In accordance with A.R.S. § 45-113, please submit the applicable fee. <u>NOTE:</u> A.R.S. §45-593 (C) requires that the Department be notified of change of well ownership and that the new owner is required to keep the Department's Well Registration records current and accurate. Well data and ownership changes must be submitted within thirty days after changes take place.

<u>SAVE THIS FORM</u> TO REPORT FUTURE CHANGES IN OWNERSHIP, <u>CHANGES IN ADDRESS</u>, OR CHANGE IN WELL DATA SUCH AS PUMP CAPACITY, CORRECTION OF LEGAL DESCRIPTION, CHANGE OF WELL DRILLER AND AMENDING INFORMATION PREVIOUSLY FILED.

1. <u>CHANGE OF WELL INFORMATION: (NO FEE REQUIRED)</u>

<u>NOTE:</u> If the location of the proposed well changes after drilling authority has been issued, attach a \$10.00 reissue fee for each of the drilling authorities to be changed.

WELL REGISTRATION NO. 55-_____ FILE NO:_____

I/We request the following well information be changed:

Date______Signature of Current Well Owner______ *Note: This information is on your copy of the Notice of Intent to Drill.

2. <u>STATEMENT OF CHANGE OF WELL OWNERSHIP: (\$10.00 FEE REQUIRED)</u>

NOTE: If this change consists of more than one well and the names are common: attach a \$10.00 fee. Otherwise, each well requires a separate fee of \$10.00.

I, ASARCO Incorporated , state that I am the **Revisions/New Owner** of the well described below:

<u>SE</u> ¹ /4 <u>SE</u> 10 Acre 40 Ac		4 of Section 6	Township_4	XV/S	Range	12	<u>F/₩</u>				
			well is located: Boo	к <u>301 </u> м	fap_01_	Parc	zel <u>001A</u>				
Well Registration I	No. 55- <u>635862</u>	2	File No. $D(4)$	-12) 6 (<u> 00C</u>	(if	known)				
_F A_Lynch			ASARCO Incorporated								
PRINT Previous	Owner's Name		PRINT New Owner's Name								
541 W. Roos	sevelt Ave.		1150 N. 7	th Ave.							
Mailing Address			Mailing Addres								
<u>Coolidge</u>	AZ	<u>85228</u>	Tucson	AZ	<u> </u>	<u>03</u>					
City	State	Zip	City	State	Ζ	Ξр					
(520) 723-3	3986		(520) 798								
Telephone Number	r		Telephone Num		000						
Signature of Prev	ious/New Well	Owner J.E.	Scartaccine	ANSWE	HENT A	\$790	1922				
55-71a (Rev 1/99)				UND AS P	,.						

When recorded, return to:

Burton M. Apker, Esq. APKER, APKER, HAGGARD & KURTZ, P.C. 2111 East Highland Avenue, Suite 230 Phoenix, Arizona 85016

WARRANTY DEED

For the consideration of Ten Dollars, and other valuable consideration, we FRANK A. LYNCH, a married man dealing with his sole and separate property, as to an undivided 1/4 interest; FRANK LYNCH and JEAN LYNCH, his wife, as joint tenants with right of survivorship, as to an undivided 1/2 interest; and FRANK A. LYNCH, JR., an unmarried man, as to an undivided 1/4 interest (collectively "Grantors"), do hereby convey to ASARCO Incorporated, a New Jersey corporation ("Grantee"), the following real property situated in Pinal County, Arizona:

The Southeast quarter of Section 6, Township 4 South, Range 12 East, Gila and Salt River Base and Meridian, Pinal County, Arizona;

EXCEPT any portion lying within the railroad right-ofway; and

The Northeast quarter of Section 7, Township 4 South, Range 12 East, Gila and Salt River Base and Meridian, Pinal County, Arizona;

EXCEPT any portion lying within the railroad right-ofway.

Subject to:

- 1. Any standard exceptions to be listed in Schedule B, Part I of the Fidelity National Title Insurance Policy on the property accepted by Grantee herein.
- 2. Any facts, rights, interests or claims which are not shown by the public records but which could be ascertained by an inspection of the land or by making inquiry of persons in possession thereof.
- 3. Easements, liens or encumbrances, or claims thereof, which are not shown by the public records.

ANSWEED NUE 20 Tal

CHANGE OF WELL Registration Number 55- (635862 I request the following information be changed in Well gile Number 101 _ non-exempt. exemb rom misunderst instructions ODD egistered as exemp 105 he WC an non-exemp NST Car \mathcal{O} CADQUI 600 , 19<u>84</u> Date ture of Well STATE SENT OF CHANGE OF WELL OWNERSHIP , state that I am (no longer) the (new) I,___ owner of the well described below: 12 185412 Township _____ Range _____ Section ____, ____ Registration #55-_____ File No.____ New Owner Previous Owner Address Address Zip City City State State Zip

NOTE: ARS 45-593 requires that the Department be notified of change of well ownership and that the well owner is required to keep the Department's Well Registration records current and accurate. Well data and ownership changes must be submitted within <u>30 days</u> after changes take place.

NOTE: SAVE THIS FORM TO REPORT FUTURE D(4-12)6dddCHANGES IN OWNERSHIP OR WELL DATA SUCH AS PUMP CAPACITY, ETC. Note: \$10.00 fee should be OK as well was registered on T MICROFILMED

STATE OF ARIZONA DEPARTMENT OF WATER RESOURCES WATER RIGHTS ADMINISTRATION 99 EAST VIRGINIA PHOENIX, ARIZONA 85004

LYNCH RANCH ACCOUNT 541 W ROOSEVELT COOLIDGE AZ 85228

2 Г

L

1

	RESOURCES
VIRGIN	
	85004
REC	EIPT
KIND	FILE REFERENCE NO.
55	635862
	THRU
t in the second	

	ACCOUNT NO.			INT								
FUND	AGENCY	CHAPTER	DIV.	ACCT.	ITEM DESCRIPTION	RATE	\$ AMOUNT					
			l I		FILING FEE FOR REGISTRATION OF		10.00					
	a.		[EXISTING WELL	WAITER	PRYMENT					
÷.,		1				GUESTS CHK NO	4055					
		 	1			85-I TAX	10.00					
		 			FILE4D(4-12)6000 Reg#55-635862	GEN.CHE	. 10.00					
		l .										
			1			# 4777	A 9:12					
		4	4	<u></u>								
					12/18/84/ek TOTAL	\$	10.00					

Run Date: 03/26/2010

AZ DEPARTMENT OF WATER RESOURCES

WELL REGISTRY REPORT - WELLS55

Location D 4.	0 12.0	16 D _. D B	Well Reg 55 - 80330		AMA NOT W	/ITHIN ANY AMA OR INA				
Registered Name	AZ STATE L 1616 W ADA			Fi Application/Issu		REGISTRATION 1985				
	PHOENIX	AZ	85007							
Owner Driller No. Driller Name Driller Phone County Intended Cap	PINAL	0.00		Watershed gistered Water Uses tegistered Well Uses Discharge Method	DONNELLY W UPPER GILA I STOCK WATER PROD	RIVER				
	-									
Well Depth Pump Cap. Draw Down	45.00 15.00 0.00)	Case Diam Case Depth Water Level Acres Irrig	4.00 0.00 40.00 0.00	Tested Cap CRT Log Finish	0.00 OTHER - BLACK STEEL - SEAMLESS	1RON -			
Contaminat	ion Site: 1	NO - NOT IN ANY \	NQARF SITE			SEAMLESS				
Comments On 3/28/07, the Arizona State Land Dept. (ASLD) notified Rick Bader (lessee) of 46485 Teacup Ranch Road in Florence that an open well exists on State Trust Land under Lease/Permit No. 05-1230. Mr. Bader was advised that he needed to either install a cap on the well or to have the well abandoned in accordance with AAC R12-15-816. According to ASLD, the legal description where the well is located is at D(4-12)16ddb and is registered with ADWR under 55-803306. In 1979, Teacup Ranch submitted a drillers report and a pump installation report for a well that was located at that same location with ASLD. The forms indicated that the well was "dug" to a depth of 45-ft (no diameter of borehole given) and the hole was not cased. Depth to water was at 15-ft and the well was completed sometime prior to 6/12/19. The pump installation report indicated that the well was equipped with an eight-foot Dempster windmill. In 1982, ASLD late registered this "stock" well with ADWR and 55-803306 was assigned. File update conducted 4/2/07. mib										
	Registry upo attachments	date on 10-29-07 by s from Mr. Rick Bad	FDT. Michael Ball er. Paperwork sent	received a letter from J for imaging.	im Sicard of AS	iLD with				
Current Acti 4/2/2007 Actic	ion 855 on Comment:		LL LEGAL DESCRIF	NOITY						
4/2/2007 Actic 1/1/1940	880 on Comment: 855 on Comment: 755 on Comment:	OLD WQARF cod CHANGE OF WE OLD LEGAL DES WELL CONSTRU	ITAMINATION SITE le: null LL LEGAL DESCRIF C: D(4.0-12.0) 16 D/ ICTION COMPLETE	AC						

Janet Napolitano Governor Arizona State Land Department



Mark Winkleman State Land Commissioner

1616 West Adams Street Phoenix, AZ 85007 www.land.state.az.us

May 24, 2007 Cert

Certified Mail: 91 7108 2133 3931 8305 8047

Rick Bader 46585 Teacup Ranch Rd. Florence, AZ 85232

Re: Well Registration No. 55-803306, File No. D(4-12)16DDB

Dear Lessee/Permittee:

An open well exists in the NE1/4, SE 1/4, SE1/4, Section 16, T4S, R12E. It is on State Trust land under your Lease/Permit No. 05-1441. According to the Arizona Administrative Code (AAC) R12-15-822), "open well" means a well that is not equipped with a pump or capped.

To date our records do not indicate that you have taken any action to bring this well into compliance with the Arizona Revised Statutes (ARS) § 45-594 and AAC R12-15-822. As indicated in previous letters sent to you, the Arizona State Land Department (ASLD) is concerned with the potential hazards that this open well represents to human and/or animal safety. Therefore, there is an urgency in bringing these open wells into compliance with the Arizona Administrative Code.

l urge you to contact me at (602) 542-2672 as soon as you receive this letter to let us know of the steps you intend to take to bring these wells into compliance.

Sincerely,

Im Sicard Water Resource Specialist Water Rights and Agriculture Section

JWS:kr

Enclosures

Cc: Mike Ball, Senior Compliance-Enforcement Officer, ADWR John Patton, Range Resource Area Manager, ASLD Lease file 05-1441 Well file Read file

AZ DEPARTMENT OF WATER RESOURCES

WELL REGISTRY REPORT - WELLS55

				Well Re	g.No						
Location D 4	.0 12.0	16 D I	DB	55 - 803:	306	AMA NOT V	WITHIN ANY AMA	OR INA			
Registered Name	AZ STATE 1616 W AD		Γ,	File Type LATE REGISTRATION Application/Issue Date 11/27/1985							
	PHOENIX		AZ 8500	7							
Owner Driller No. Driller Name Driller Phone County	-					DONNELLY V UPPER GILA STOCK WATER PROI	RIVER				
Intended Cap	pacity GPM	0.00			-	WINDMILL					
Well Depth Pump Cap. Draw Down Contaminat	45.00 15.00 0.00 ion Site:	D D	Ca Wa A	ase Diam se Depth Iter Level cres Irrig F SITE	4.00 0.00 40.00 0.00	Tested Cap CRT Log Finish	0.00 OTHER - BLACK SEAMLESS	STEEL - IRON -			
 Contamination Site: NO - NOT IN ANY WQARF SITE Comments On 3/28/07, the Arizona State Land Dept. (ASLD) notified Rick Bader (lessee) of 46485 Teacup Ranch Road in Florence that an open well exists on State Trust Land under Lease/Permit No. 05-1230. Mr. Bader was advised that he needed to either install a cap on the well or to have the well abandoned in accordance with AAC R12-15-816. According to ASLD, the legal description where the well is located is at D(4-12)16ddb and is registered with ADWR under 55-803306. In 1979, Teacup Ranch submitted a drillers report and a pump installation report for a well that was located at that same location with ASLD. The forms indicated that the well was "dug" to a depth of 45-ft (no diameter of borehole given) and the hole was not cased. Depth to water was at 15-ft and the well was completed sometime prior to 6/12/19. The pump installation report indicated that the well was equipped with an eight-foot Dempster windmill. In 1982, ASLD late registered this "stock" well with ADWR and 55-803306 was assigned. File update conducted 4/2/07. mib 											
	attachments		ick Bader. Pa		received a letter from Ji for imaging.						
Current Actio 4/2/2007 Actio	on 855 n Comment:		of well lea	GAL DESCRIF	TION						
4/2/2007 Action 1/1/1940	880 n Comment: 855	OLD WQA CHANGE OLD LEGA WELL COI	IN CONTAMIN RF code: nul OF WELL LEC AL DESC: D(4 NSTRUCTION	6AL DESCRIF .0-12.0) 16 D/	AC .						

Janet Napolitano Governor Arizona State Land Department



Mark Winkleman State Land Commissioner

1616 West Adams Street Phoenix, AZ 85007 www.land.state.az.us

April 23, 2007

Certified Mail: 91 7108 2133 3931 8305 3530

Rick Bader 46585 Teacup Ranch Rd. Florence, AZ 85232

Re: Well Registration No. 55-803306, File No. D(4-12)16DDB

Dear Lessee/Permittee:

On March 28, 2007, the Arizona State Land Department informed you that the referenced open well is on State Trust land under your Lease/Permit No. 05-1230. The well is located in the NW 1/4 of the SE1/4 of the SE1/4 of Section 16, T4S, R12E.

The well has been inspected and was shown to pose a physical hazard to humans and animals, as well as a possible contamination route directly to the groundwater supply. Therefore, it needs to be brought into compliance with ARS § 45-594 and AAC R12-15-816. As stated in the March 28, 2007 letter, this can be done by any of three methods: capping or abandoning the well properly, or putting the well back in production, ensuring that it is in compliance with the above statutes.

As of this date, we have not received a response from you. Whichever option you choose to exercise, please complete the appropriate form and mail back to this agency in the self-addressed envelope.

If you have any questions or if you did not receive our original letter, please call me at (602) 542-3500.

Sincerely. ucard

Jim Sicard Water Resource Specialist Water Rights and Agriculture Section

JWS:kr

Cc: Mike Ball, Senior Compliance-Enforcement Officer, ADWR John Patton, Range Resource Area Manager, ASLD Lease file 05-1441 Well file Read file Run Date: 10/29/2007

AZ DEPARTMENT OF WATER RESOURCES

WELL REGISTRY REPORT - WELLS55

			Well Reg	j.No							
Location D 4	.0 12.0	16 D D B	55 - 8033	306	AMA NOT V	WITHIN ANY AMA	OR INA				
Registered	AZ STATE L	AND DEPT,		Fi	le Type LATE	REGISTRATION					
Name	1616 W ADA	MS		Application/Iss							
	-										
	PHOENIX	AZ	35007								
	OWNER			Well Type							
Driller No.	0				DONNELLY W						
Driller Name			_		UPPER GILA	RIVER					
Driller Phone	DINIAL			egistered Water Uses		DUCTION					
County	PINAL			Registered Well Uses Discharge Method		DOCTION					
Intended Co.	and the CDM	0.00		-	WINDMILL						
Intended Ca		0.00		1 0 11 01							
Well Depth	45.00		Case Diam	4.00	Tested Cap	0.00					
Pump Cap.	15.00		Case Depth	0.00	CRT						
Draw Down	0.00		Water Level	40.00	Log						
			Acres Irrig	0.00	Finish	OTHER - BLACK	STEEL - IRON -				
Contaminat	ion Sito	NO - NOT IN ANY W	OADE SITE			SEAMLESS					
Contaminat	ion alte: i		QARE SHE								
Comments	On 3/28/07,	the Arizona State La	nd Dept. (ASLD) n	otified Rick Bader (less	ee) of 46485 Te	eacup					
				State Trust Land unde							
	05-1230. Mr	. Bader was advised	that he needed to	either install a cap on t	he well or to ha	ive the					
	well abandor	ned in accordance w	ith AAC R12-15-81	According to ASLD,	the legal descr	ription					
		•	,	registered with ADWR							
			•	a pump installation rep							
				s indicated that the well							
	•	· •	'	as not cased. Depth to							
				The pump installation r							
				imili. In 1982, ASLD la point conducted 4/2/		IS SLOCK					
		WIN and 55-605500	was assigned. The		07. 1110						
	Registry upd	late on 10-29-07 by I	DT. Michael Ball	received a letter from J	im Sicard of AS	SLD with					
		from Mr. Rick Bade									
Current Acti	ion										
4/2/2007	855	CHANGE OF WELI	LEGAL DESCRIP	PTION							
	on Comment:										
Action Histo	-										
4/2/2007	880	CHANGE IN CONT									
Actic	on Comment:	OLD WQARF code									
4/2/2007	855	CHANGE OF WEL									
Actic	on Comment:	OLD LEGAL DESC	: D(4.0-12.0) 16 D/	AC							
1/1/1940	755	WELL CONSTRUC	TION COMPLETE	D							
Actic	on Comment:	mib									

.

Janet Napolitano

Mark Winkleman State too gan week berge

RECEIVED OCT 29 2007 WATER MGMT

October 25, 2007

Mike Ball, Senior Compliance-Enforcement Officer Arizona Department of Water Resources, NOI Unit 3550 North Central Avenue Phoenix, AZ 85012

Dear Mike:

Re: Open Cased well 55-803306, D(04-12)16DDB

I recently copied you with letters I have sent to Rick Bader, the current grazing lessee and user of the referenced well, regarding his open cased well.

Enclosed please find documents submitted by Mr. Bader, which are intended to serve as notice of compliance as required by Arizona Revised Statute 45-594 and the Arizona Administrative Code R12-15-822.

If you have any questions, please call me at (602) 542-2672.

Sincerely, Jun Sicard Water Resource Specialist Water Rights and Agriculture Section

JWS:kr

Enclosure

Cc: Rachel McGee, Range Resource Area Manager, ASLD Lease file 05-1230 Well file Read file

Science Artenna's Schools and Poblic Institutions Same 1975

Jim Skard Water Resource Specialist: Enclosed are copies of The notes I Left For you prior To The middle OF Algust. I was in The State Land OFFICE TO Submit Two renewals.

I hope This SATISFIES The problem.

OF These waters are important to both ranches

HARRS

RECEIVED OCT 29 2007 WATER MGMT



8-4-07

RE Open well No 55-803306 Sir his well is upper mechanism The were is hand dig '3x4 FT in diameses - your records show Steel casing. The Ep is concrete Down to 8 Fet The hole is 38 FT 40 FT To WARE THAT'S (12) FT deeper Than The have I use The were in west wanties, Someone state The centric ICAL JUMP AND THE + SOFT OF Fire hose we use to FILL A 2000 gallon JANK we put in when we use The well I repused The top 2x8° And bacter a cross Strap. I do not wish to Abandan , The well is important to The noney when 17 has water hAMAS

Arizona Department of Water Resources Water Management Support Section P.O. Box 458 • Phoenix, Arizona 85001-0458 (602) 771-8500 • (800) 352-8488 www.azwater.gov	Request to Change Well Information
 Review instructions prior to completing form in black or bl You <u>must</u> include with your Notice: check or money order for any required fee(s) Authority for fee: A.A.C. R12-15-151(B)(4)(a), A.R.S. § 4 	APR 2 - 2007 WELL REGISTRATION NUMBER 55 - 803306
** PLEASE PRINT CLEARLY ** SECTION 1. REGISTRY INFORMATION	WATED MGMT
Well Owner	Location of Well
FULL NAME OF COMPANY, ORGANIZATION, OR INDIVIDUAL	WELL LOCATION ADDRESS (IF ANY)
ARTZONA STATE LAND DEPT. MAILING ADDRESS	$\frac{(4-12)}{160 \text{ ACRE}} \frac{10 \text{ ACRE}}{10 \text{ ACRE}}$
1616 W. A DANIS	<u> </u>
PHOENIX, AZ 85007	LATITUDE LONGITUDE 33° 4' 45 "N 111° 7' 15 "w Degrees Minutes Seconds Degrees Minutes Seconds
CONTACT PERSON NAME AND TITLE JIM SICARD, W.R.S. TELEPHONE NUMBER FAX	METHOD OF LATITUDE/LONGITUDE (CHECK ONE) X *GPS: Hand-Held USGS Quad Map Conventional Survey *GPS: Survey-Grade *IF GPS WAS USED, GEOGRAPHIC COORDINATE DATUM (CHECK ONE)
TELEPHONE NUMBER FAX 542-2672 542-3507	X NAD-83 Other (please specify): COUNTY ASSESSOR'S PARCEL ID NUMBER COUNTY WHERE WELL IS LOCATED IS LOCATED
	BOOK MAP PARCEL PINAL
Type of Request (CHECK ONE)	
Change of Well Drilling Contractor Change of Well (Fill out Section 2) (Fill out Section	
SECTION 2 REQUEST TO CHANGE WELL DRILLING CO	NTRACTOR (\$10 Fee Required)
If drilling or abandoning a well, the Department must receive this	is request and issue authorization to the new
drilling firm prior to the commencement of well drilling or aband Current Well Drilling Contractor	New Well Drilling Contractor
FULL NAME OF COMPANY, ORGANIZATION, OR INDIVIDUAL	FULL NAME OF COMPANY, ORGANIZATION, OR INDIVIDUAL
DWR LICENSE NUMBER	
TELEPHONE NUMBER FAX	TELEPHONE NUMBER MAYA 5 2007
SECTION 3. STATEMENT OF CHANGE OF WELL OWNER	RSHIP (\$10 Fee Required)
• If this change pertains to more than one well and the names are	
Previous Well Owner FULL NAME OF COMPANY, ORGANIZATION, OR INDIVIDUAL	New Well Owner FULL NAME OF COMPANY, ORGANIZATION, OR INDIVIDUAL
MAILING ADDRESS	MAILING ADDRESS
CITY / STATE / ZIP CODE	CITY / STATE / ZIP CODE
CONTACT PERSON NAME AND TITLE	CONTACT PERSON NAME AND TITLE
TELEPHONE NUMBER FAX	TELEPHONE NUMBER FAX
SECTION 4. CHANGE OF WELL INFORMATION (No Fee F	Required) NO FEE
	posed wells, an amended Notice of Intent to Drill a Well must be filed.
EXPLAIN LOCATION: (DELETE) D(4-12)1	6 DAC, ((ADD) D(4-12) 16 DDB.
I HEREBY CERTIFY that the above statements are true to the best TYPE OR PRINT NAME AND TITLE SAMIEL HOGUE, DEPATY Commissioner ASLB DWR 55-714 (REVISED 02/06/06) Page 1 of 1	of my knowledge and belief. SIGNATURE OF WELL OWNER SIGNATURE OF WELL OWNER

Janet Napolitano Governor

Mark Winkleman State Land Commissioner Arizona State Land Department



1616 West Adams Street Phoenix, AZ 85007 www.land.state.az.us

RECEIVED APR 2 - 70 WATER MGMT

March 29, 2007

Arizona Department of Water Resources Water Management Support Section 3550 North Central Avenue Phoenix, AZ 85012

Dear ADWR Staff:

Enclosed please find a "Request to Change Well Information" form for ADWR well registration number: 55-803306.

If you have any questions, please call me at (602) 542-2672.

Sincerely,

MSicard

Jim Sicard Water Resource Specialist Water Rights and Agriculture Section

JWS: kr

Enclosure

Cc: John Patton, Range Resource Area Manager, ASLD Bruce Davis, Water Resource Specialist, ASLD Lease file 05-1230 Well file Read file Run Date: 04/02/2007

AZ DEPARTMENT OF WATER RESOURCES

WELL REGISTRY REPORT - WELLS55

Location D 4	.0 12.0	16 D D B	Well Reg.No 55 - 803306	AMA NOT	WITHIN ANY AMA OR INA						
Registered Name	AZ STATE I 1616 W ADA	LAND DEPT, AMS	Applicatio	File Type LATE on/Issue Date 11/27	REGISTRATION 7/1985						
	PHOENIX	AZ 85007									
Owner Driller No. Driller Name Driller Phone County Intended Caj	PINAL	0.00	Sube Water Registered Water Registered Well Discharge Me	Uses WATER PRO	RIVER						
Well Depth Pump Cap, Đraw Down Contaminat	15.00 0.00	0 Case 0 Water Acre	Level 40.00 s Irrig 0.00	Tested Cap CRT Log Finish							
Comments	Contamination Site: NO - NOT IN ANY WQARF SITE Comments On 3/28/07, the Arizona State Land Dept. (ASLD) notified Rick Bader (lessee) of 46485 Teacup Ranch Road in Florence that an open well exists on State Trust Land under Lease/Permit No. 05-1230. Mr. Bader was advised that he needed to either install a cap on the well or to have the well abandoned in accordance with AAC R12-15-816. According to ASLD, the legal description where the well is located is at D(4-12)16ddb and is registered with ADWR under 55-803306. In 1979, Teacup Ranch submitted a drillers report and a pump installation report for a well that was located at that same location with ASLD. The forms indicated that the well was "dug" to a depth of 45-ft (no diameter of borehole given) and the hole was not cased. Depth to water was at 15-ft and the well was completed sometime prior to 6/12/19. The pump installation report indicated that the well was equipped with an eight-foot Dempster windmill. In 1982, ASLD late registered this "stock"										
Current Acti		WR and 55-803306 was assi									
4/2/2007	855	CHANGE OF WELL LEGAL	DESCRIPTION								
	n Comment:	mip									
Action Histo 4/2/2007	ry 880	CHANGE IN CONTAMINAT									
		OLD WQARF code: null									
4/2/2007		CHANGE OF WELL LEGAL	DESCRIPTION								
		OLD LEGAL DESC: D(4.0-1									
1/1/1940		WELL CONSTRUCTION CO									

.

Action Comment: mib

Janet Napolitano Governor

Mark Winkleman , State Land Commissioner Arizona State Land Department



1616 West Adams Street Phoenix, AZ 85007 www.land.state.az.us

March 28, 2007

Certified Mail: 91 7108 2133 3931 8305 3066

Rick Bader 46585 Teacup Ranch Rd. Florence, AZ 85232

RECEIVED MAR 3 0 2007 WATER MGMT

Re: Well Registration No. 55-803306, File No. D(4-12)16DDB

Dear Lessee/Permittee:

An open well exists in the NW 1/4, SE 1/4, SE 1/4, Sec. 16, T4S, R12E. It is on State Trust land under Lease/Permit No. 05-1230. According to the Arizona Administrative Code (AAC) R12-15-822), "open well" means a well that is not equipped with a pump or capped.

The well as described above, is in violation of Arizona Revised Statute (ARS) §45-594 and AAC R12-15-822 and poses a physical hazard to humans and animals, as well as a possible contamination route directly to the groundwater supply. Please take immediate action to bring this well into compliance within 15 days of receipt of this letter. If you are aware of any other open wells on your lease/permit, action should be taken to bring them into compliance also.

For your reference, I have enclosed a computer printout of the well registration, a copy of a map showing the location of the well, and copies of photos of the well site (if available).

There are three options which you may consider to correct this matter:

- The well may be capped in accordance with ARS §45-594 and AAC R12-15-822 (enclosed). If so, complete the enclosed "Notice of Well Capping" form and return it to me within 5 days of the well capping. Capping the well consists of welding a 1/4" steel plate equipped with a 1/2" inspection plug to the exposed casing to attain a water tight seal. See enclosed "Examples of Typical Wells and Capping Methods Preferred by the State Land Department."
- 2. The well may be abandoned in accordance with ARS §45-594 and AAC R12-15-816 (enclosed). If so, complete the enclosed "Notice of Intent to Abandon a Well" form. Return the completed form to me within 15 days of receipt of this letter. Abandoning the well consists of filling and sealing the well including the annular space, by a licensed driller, to prevent the vertical movement of water. The well driller must receive well abandonment authorization from ADWR prior to starting the actual abandonment procedure.

March 28, 2007 Page 2

3. If it is at all possible and you prefer to put the well back into production, please return the "Completion Report" within 30 days of placing a pump in the well.

Whichever option you choose, return the completed form to the Land Department in the envelope provided. After we update our records, we will forward your original form to the Arizona Department of Water Resources.

The Arizona State Land Department is concerned about the hazards of open wells. Thank you for your cooperation in making this well safe.

If I can be of assistance or if you have any questions, please call me at (602) 542-3500.

Sincerely,

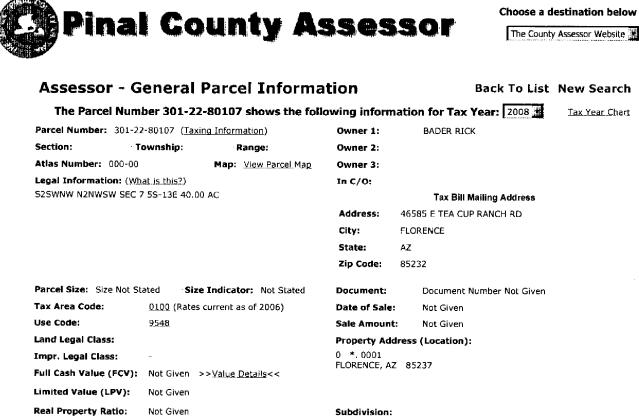
Illisicand.

Jim Sicard Water Resources Specialist Water Rights and Agriculture Section

JWS:kr

Enclosures

Cc: Mike Ball, Senior Compliance-Enforcement Officer, ADWR John Patton, Range Resource Area Manager, ASLD Lease file 05-1441 Well file Read file



Unit:	Block:	· Lot:	Phase:
Cabinet:		Slide:	

No Personal Property Listed

New Search

Assessed FCV:

Assessed LPV:

Not Given

Not Given

If you wish to print this page, please set your printer to "LandScape" for best results.

Back To List

FOR INFO PURPOSES ONLY

Pinal County is an Equal Opportunity Employer M/F/H/V Send any comments, questions, criticisms, or suggestion about the website to the **WebMaster**. Pinal County Government Web Disclaimer, © 2007 Pinal County

55-803306

LAND DEPARTMENT WATER DIVISION STATE OF ARIZONA

REPORT OF WELL DRILLER

This report should be prepared by the driller in all detail and filed with the State Land Commissioner following completion of the well.

1. OWNER TEacup Kanch	
1. OWNER	laibe
Tar houte, Loolidge, #=-85	228 likes
2. Lessee or Operator hoh -	
	bires
8. DRILLER T-acup lanch	1
Same A	
A	
4. Location of well: Twp. 4 5 Rge. 12-E Section	on 16 NW 4 NW 4 5 E 4 Reserve sudivision
5. Intention to Drill File No	Permit No
DESCRIPTION	OF WELL
6. Total depth of hole 45 ft.	
7. Type of casing Op en	
8. Diameter and length of casingin. fromto	in. fromtoin. fromto
9. Method of sealing at reduction points	
10. Perforated fromto	, fromto, from,
11, Size of cuts	umber of cuts per foot
12. If screen was installed; Lengthft. Diamir	ь. Туре
13. Method of construction dug	
drilled, de	ug, driven, bored, jetted, etc.
14. Date started Prior to Jan + 12, 1919 Month Day Year	
15. Date completed Prior to June 12, 1919 Month Day Year	
16. Depth to water 15 f t. It flowing well, so state.	
17. Describe point from which depth measurements were made, a	nd give sea-level elevation is available Level ground
on bank of Grayback Wash 2100ft	
13. If flowing well, state method of flow regulation	
- · · ·	
	[
19. REMARKS:	DO NOT WRITE IN THIS SPACE
	OFFICE RECORD
	Received 1-26-79 by-h
	Filed 2-7-79 by A
	File No. 0(4-12)16 d bb

(Well Log to Appear on Reverse Side)

WD FORM G-201 REV. 4-27-51

LOG OF WELL

Indicat	te dept	h at	which	water	was	first	enco	untered,	and	. the	depth	and	thickness	۱of	water	bearing	beds.	If	water	is a	rte-
sian, i	ndicate	dept	h at י	which e	encour	tered,	and	depth i	to wi	ich	it rose	in w	/ell.			_					

FROM (FEET)	TO (FEET)	DESCRIPTION OF FORMATION NATERIAL
· · ·		
4: 31		
	· · · · · · · · · · · · · · · · · · ·	
	• •	
1971 JPN 28		
.6		
· · · · · · · · · · · · · · · · · · ·		
·		
		14 mil
·		
	(
	· · · · · · · · · · · · · · · · · · ·	

I hereby certify that this well was drilled by me (or under my supervision), and that each and all of the statements herein contained are true to the best of my knowledge and belief.

> Driller......Name Address Date.....

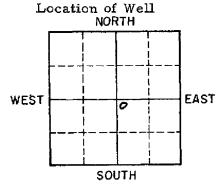
> >

•	2-73
	• •

55-803306

STATE LAND DEPARTMENT Water Division Phoenix, Arizona 85007

File No. D(4-12)16 dbb



REPORT OF EQUIPMENT INSTALLED

OWNER Teacup Ranch

LOCATION OF WELL:

 $NW \frac{1}{4} NW \frac{1}{4} SE \frac{1}{4}$, Sec. 16 Twp. 45 Rge. 12 E

Date Well Completed: Prior to b/12/19 Depth 45ft

(Indicate Well Location by a circle "o" in the above Section Plat)

1. Well Test:

Discharge: Notest Date Well Tested:

Method of Discharge Measurement:______(weir, orifice, current meter, etc.)

Static Water Level: 15ft ft. Drawdown ft.

Total Pumping Lift ft.

2. Equipment Installed:

Kind of Pump: 8ft Dempster Windmill (turbine, centrifugal, etc.)

Kind of Power: <u>Air</u> H. P. Rating of Motor______ (Elec., Nat. Gas, Etc.)

I HEREBY CERTIFY that all the above statements are true to the best of my knowledge and belief.

Teacup Ranch by Clarinel E. Mice Signature

Date Jan. 25, 1979.

Star Route, Coolidge, Az- 85228

63-73

\$

DEPARTMENT OF WATER RESOURCES 39 EAST VIRGINIA AVENUE PHOENIX, ARIZONA 85004

REGISTRATION OF EXISTING WELLS

		UD
FEE \$10.00	FOR OFFICE USE	ONLY
	GISTRATION NO. 54-803	301e-L
REGISTRATION FEE (CHECK ONE)	LE NO. D(4-12)110 (lac.
	LED 11-27-85 AT	pm
N-EXEMPT WELL - \$10.00	(DATE)	(TIME)
Name of Registrant: Arizona State Land Department	MA .	
1624 West Adams		·····
Phoenix, Arizona 85007		/7'-1
(Address) File and/or Control Number under previous groundwater law:	(State)	(Zip)
35-		
(File Number) (Control Number)	E 14 2 1 16	
a. The well is located within the <u>SW % NE % S</u>		
of Township4 NVS, Range12	<u> </u>	RB&M, in the
County of Pinal		
b. If in a subdivision: Name of subdivision	· · · · · · · · · · · · · · · · · · ·	
Lot No, Address		
The principal world of water (Examples interview world		
The principal use(s) of water (Examples: irrigation - stock	water - domestic - mur	icipal - industrial
Stockwater	water - domestic - mur	icipal - industrial
Stockwater		icipal - industrial
Stockwater	••••••	icipal - industrial
Stockwater	••••••	icipal - industrial
Stockwater	••••••	icipal - industrial
Stockwater If for irrigation use, number of acres irrigated from well Owner of land on which well is located. If same as Item 1, (Address) (City)	••••••	icipal - industrial
Stockwater If for irrigation use, number of acres irrigated from well Owner of land on which well is located. If same as Item 1, (Address) (City) Well data (If data not available, write N/A)	check this box 🕅	
Stockwater If for irrigation use, number of acres irrigated from well Owner of land on which well is located. If same as Item 1, (Address) (Ciry) Well data (If data not available, write N/A) a. Depth of Well N/A	check this box 🕅	
Stockwater If for irrigation use, number of acres irrigated from well Owner of land on which well is located. If same as Item 1, (Address) (Address) (City) Well data (If data not available, write N/A) a. Depth of Well N/A b. Diameter of casing 4	(State) (State)	
Stockwater If for irrigation use, number of acres irrigated from well Owner of land on which well is located. If same as Item 1, (Address) (City) Well data (If data not available, write N/A) a. Depth of Well N/A b. Diameter of casing 4 c. Depth of casing N/A	(State) (State)	
Stockwater If for irrigation use, number of acres irrigated from well Owner of land on which well is located. If same as Item 1, (Address) (City) Well data (If data not available, write N/A) a. Depth of Well N/A b. Diameter of casing 4 c. Depth of casing N/A d. Type of casing Steel	check this box 🕅 (State) feet inches feet	
Stockwater If for irrigation use, number of acres irrigated from well Owner of land on which well is located. If same as Item 1, (Address) (City) Well data (If data not available, write N/A) a. Depth of Well N/A b. Diameter of casing 4 c. Depth of casing N/A d. Type of casing Steel e. Maximum pump capacityLess than 15	check this box 🕅 (State) feet feet feet feet gallons per minute.	(Zip)
Stockwater If for irrigation use, number of acres irrigated from well Owner of land on which well is located. If same as Item 1, (Address) (City) Well data (If data not available, write N/A) a. Depth of WellN/A b. Diameter of casing4 c. Depth of casingN/A d. Type of casingStee1 e. Maximum pump capacityLess than 15 f. Depth to water40	check this box [X] (State) feet feet feet gallons per minute. feet below land sur	(Zip)
Stockwater If for irrigation use, number of acres irrigated from well Owner of land on which well is located. If same as Item 1, (Address) (City) Well data (If data not available, write N/A) a. Depth of WellN/A b. Diameter of casing4 c. Depth of casingN/A d. Type of casingStee1 e. Maximum pump capacityLess than 15 f. Depth to water40	check this box [X] (State) feet feet feet gallons per minute. feet below land sur	(Zip)
	check this box 🕅 (State) feet inches feet gallons per minute. feet below land sur	(Zip)

INSTRUCTIONS FOR COMPLETING REGISTRATION FORM General Instructions

- A person who owns an "Existing Well" shall register the well, pursuant to A.R.S. 45-593, by filing this form in duplicate with the Department of Water Resources not later than midnight June 14, 1982. The form must be completed and signed. Failure to do so will constitute a violation of A.R.S. 45-593, and may subject the well owner to injunction and/or civil penalties, pursuant to A.R.S. Title 45, Article 12.
- 2. An "Existing Well" means, (1) a well which was drilled on or before June 12, 1980 and which is not abandoned or sealed, or (2) a well which was not completed on or before June 12, 1980, but for which a Notice of Intention to Drill was on file with the Arizona Water Commission on or before June 12, 1980.
- 3. No registration fee is required for Exempt Wells. A \$10.00 registration fee must accompany registration forms for all Non-Exempt Wells.
- 4. An "Exempt Well" means a well having a pump with a maximum capacity of not more than 35 gallons per minute which is used to withdraw groundwater. An Exempt Well may include the non-commercial irrigation of desal than two (2) acres of land.
- 5. A "Non-Exempt Well" means a well that is not an "Exempt Well". <u>INSTRUCTIONS FOR REGISTRATION QUESTIONS</u>
- The Registrant must be the owner of the well and may be an individual, public or private corporation, company, partnership, firm, association, society, estate, trust, any other private organization or enterprise, the United States, any state, territory or country or a governmental entity, political subdivision or municipal corporation organized under or subject to the constitution and laws of this State.
- If you own an existing irrigation well drilled at any time, or any other type of well drilled on or after June 20, 1968, you should have an assigned control and/or file number. Write these numbers in item 2. If you do not know the number, please explain the reason on the form or on an attached sheet.
- 3. a. Fill in the Section, Township and Range in all cases if it is available.
 - b. If the well is in a subdivision and you have this information, give the subdivision name, Lot Number, and Address.
- 4. Show all purposes for which the water is used.
- 5. If the well is used for irrigation, give the number of acres irrigated in 1980 from the well.
- 6. If the owner of the land is an individual, give the last name, first name, middle initial. If the owner of the land is a corporation, partnership, firm, etc., fill in the appropriate title.
- 7. Complete the section on Well Data with the most accurate information available to you. If the data is not available, write N/A in the blanks.
- 8. Give the legal description of the place of use of the water. If place of use is in a subdivision and legal description is not available, give the subdivision name, Lot Number and/or address on the blank line.
- 9. The person in whose name a well is registered shall notify the Department of any change in ownership and shall keep all information on the registration record current and accurate. A form entitled "Change of Well Information/Ownership" is available for this purpose. A blank form will be furnished

AZ STATE & LAND DEPT. 1624 WEST ADAMS PHOEMIX, AZ - 85007

Ċ.4

Г

L

19

STATE OF ARIZONA DEPARTMENT OF WATER RESOURCES WATER RIGHTS ADMINISTRATION 99 EAST VIRGINIA PHOENIX, ARIZONA 85004

Sec. Carlos

1999 - 1997 - 1997 - 1997 - 1997 - 1997 - 1997 - 1997 - 1997 - 1997 - 1997 - 1997 - 1997 - 1997 - 1997 - 1997 -

認知りたと思想

编 法本

Naraha katalah katal

The second second

. Ċ,

14

···· 許許說。

RECEIPT

KIND	FILE REFERENCE NO.
55	003305-L
	THRU
	-303311-L

RANGE AND FILLER

東京のあたる

		NT NO.		INT.			
FUND	AGENCY	CHAPTER	DIV.	ACCT.	ITEM DESCRIPTION	RATE	\$ AMOUN
n na star					LATE FEE FOR EXISTING WELL REGISTAATION	10100	50.00
				e a le le	6 EXEMPT WELLS		
			 		FILE NO. D(9-32)8adb D(6-32)31acb	a dirita di silato.	en l'Anterit
	4		 		A(11-3)17bbc D(10-32)4baa D(5-30)17aba D(4-12)16dae	CHEETE CHECTED	
		2	 			35-1 Tria	0.00 0.0
			 2 1			TILLI'L Den JHE	
		10 2 4 10	 		CHECKNO, 2448 kg 12/2/05		· _
		•			·	e 66.00	
			•		TOTAL	\$002000 	
			•				
			н. 25 ^{г. – с}				
						· .	*.
anton situa ai	man Block Laider	the second second second	ر ایک در ایک در در میک در میک در میک در میک در ایک در ا	r ann aige a' aiseachtaire.			A se subdenne so s so name
		· · ·	•				
	•		· .				
	i i i						
					Minda	FILMED	
					MIC KU	TILMEU	•
	n per train Segunda						
		n in se Constante y Constante y	· ·				
			ta ar Sina				
n An stairteacht	er fer son		· · · ·			с. 	

DEPARTMENT OF WATER RESOURCES

 \mathcal{D}

40) • • • • •

99 EAST VIRGINIA AVENUE

PHOENIX, ARIZONA 85004

7

REGISTRATION OF EXISTING WELLS

READ INSTRUCTIONS ON BACK OF THIS FORM BEFORE COMPLETING PRINT OR TYPE - FILE IN DUPLICATE

 7. Well data (If data not available, write N/A) a. Depth of Well		ч 		U8	1
HEGISTRATION FEE (CHECK: ONE) DEPT. 0F EXEMPT WELL (NO CHARGE) NOMEXEMPT WELL - \$10.00 WATER RESOURCES Name of Registrant: The colspan="2">The No. BL Dept of 137 RESOURCES Name of Registrant: The colspan="2">Colspan="2">The No. BL Dept of Colspan="2">Last Colspan="2">Colspan="2"C		se name and and a locality	FOR	OFFICE USE ONLY	
RELEINTRATION FEE (LHELK, ONE) EXEMPT WELL (NO CHARGE) WATER RESOURCES Name of Registrant: The Non-EXEMPT WELL - \$10.00 WATER RESOURCES Name of Registrant: The Non-EXEMPT WELL - \$10.00 WATER RESOURCES Name of Registrant: The Non-EXEMPT WELL - \$10.00 WATER RESOURCES Name of Registrant: The Non-EXEMPT WELL - \$10.00 WATER RESOURCES Name of Registrant: The Non-EXEMPT WELL - \$10.00 WEL and/or Control Number under previous groundwater law: 78-1154434 25-11524 26-11524 278-11524 28-11524 29-11524 29-11524 29-11524 29-11524 29-11524 29-11524 29-11524 29-11524 29-11524 29-11524 29-11524 29-11524 29-11524 29-11524		OCOT OF	REGISTRATION N	10. 55- <u>631448</u>	
NONEXEMPT WELL - \$10.0 Image: Control Number of Registrant: Image: Control Number of Registrant: Image: Control Number of Registrant: The control Number of Registrant: The full of Control Number of States in the	REGISTRATION FEE (CHECK)	UNE) Des ti un			
None EXEMPT WELL - Study	EXEMPT WELL (NO CHARGE)	182×148 24 P1 :17	FILED MAR 2	4 1982 AT 1:17 pm	ب
Name of Registrant: The Cup Planch Full Ch. Planstities integ (on Pl. Mentry Filth, - Planss, Mentry Con Pl. Mentry Filth, - Planss, Mentry Con Pl. Mentry Filth, - Planss, Mentry Con Plant, Mentry Me	NON-EXEMPT WELL - \$10.00			EF IOUL (YME)	
Name of Registrant: The cup Phase Contract Control Number (control Number) All States All States<		WATER			
Total C up Resuch (Extch PLAST=R integ Curp P. Kets. AZ. 85-Leas Control Number MESA MESA AZ. 85-Leas (City) (Sure) (Sure) (Zip) File and/or Control Number under previous groundwater law: 78-115-115-115-115-115-115-115-115-115-11	Nome of Pagistrept	RESOURCES			
Bit Resonance USER So. LEPDaper MESA		1.1 DINCEPING	COD KEIT	FT.1 - Pars	
(Address) (City) (State) (Zip) File and/or Control Number under previous groundwater law: 78-115-143-14 35- (Control Number) 35- (Control Number) a. The well is located within the \$ 100-18 MJE * %, Section 19 of Township \$20-18 MJE * %, Section b. If in a subdivision: Name of subdivision					
75-115434 35- (Control Number) a. The well is located within the \$\scale b_2 b_4 dE_4 _2 b_4	(Address)	5.0. 30: 512 (JAHE & JP	(City) (
78-115434 35- (Control Number) a. The well is located within the \$\sum_4 Afg_4 Afg_44, Section4 of Township4 SerN/S, Range126EMW, G & SRB & M, in County ofRAGC b. If in a subdivision: Name of subdivision	File and/or Control Number	under previous groundv	vater law:		
(File Number) (Control Number) a. The well is located within the \$\scale_1^2 AS\$ and		,			
of Township <u>4</u> Sor N/S, Range <u>12 E.</u> E/W, G & SRB & M, in County of County of <u>P1 MAC</u> b. If in a subdivision: Name of subdivision Lot No, Address The principal use(s) of water (Examples: irrigation - stockwater - domestic - municipal - indu If for irrigation use, number of acres irrigated from well		(Control Nur	mber)		
of Township <u>4</u> Sor N/S, Range 12 E, E/W, G & SRB & M, in County of County of <u>P/wbb</u> b. If in a subdivision: Name of subdivision Lot No, Address The principal use(s) of water (Examples: irrigation - stockwater - domestic - municipal - indu Strec.4	a. The well is located wit	hin the <u>S as 14 NE</u>	¼¼, Sectio	on <u>19</u>	
b. If in a subdivision: Name of subdivision		-			
Lot No, Address					
Lot No, Address	h If in a subdivision. Na	me of subdivision			
The principal use(s) of water (Examples: irrigation - stockwater - domestic - municipal - indu Stect If for irrigation use, number of acres irrigated from well Owner of land on which well is located. If same as Item 1, check this box ⊠ (Address) (City) (Address) (City) (Address) (City) (State) (Zip) Well data (If data not available, write N/A) feet a. Depth of Well					
Streck If for irrigation use, number of acres irrigated from well Owner of land on which well is located. If same as Item 1, check this box 🖄 (Address) (City) (Address) (City) (Address) (City) (Address) (City) (State) (Zip) Well data (If data not available, write N/A) a. a. Depth of Well feet b. Diameter of casing feet c. Depth of casing feet d. Type of casing gallons per minute. f. Depth to water feet below land surface. g. Date well completed (Month) (Day)	, , , , ,				
If for irrigation use, number of acres irrigated from well Owner of land on which well is located. If same as Item 1, check this box 🖄 (Address) (City) (State) (Zip) Well data (If data not available, write N/A) a Depth of Well feet a. Depth of Well	The principal use(s) of wate		n - stockwater - dome	estic - municipal - indu	strial
Owner of land on which well is located. If same as Item 1, check this box 🗷 (Address) (City) (State) (Zip) (Address) (City) (State) (Zip) Well data (If data not available, write N/A) feet inches a. Depth of Well	·	Stock		······································	
Well data (If data not available, write N/A) a. Depth of Well	Owner of land on which w	ell is located. If same as	s Item 1, check this t	юх Х	
a. Depth of Well	(Address)		(City)	(State) (Zip)	
a. Depth of Well	. Well data (If data not avail	able write N/A)			
 b. Diameter of casing inches c. Depth of casing feet d. Type of casing feet e. Maximum pump capacity gallons per minute. f. Depth to water feet below land surface. g. Date well completed (Month) (Day) (Year) The place(s) of use of water. If same as Item 3, check this box □. ¼¼¼, Section Township Range ¼¼¼, Section Township Range 		, ···· ···,	feet		
c. Depth of casing		1 1 1			
 d. Type of casing					
e. Maximum pump capacity gallons per minute. f. Depth to water feet below land surface. g. Date well completed		11-1-1			
 f. Depth to water			gallons of	er minute.	
g. Date well completed					
(Month) (Day) (Year) The place(s) of use of water. If same as Item 3, check this box					
¼¼, Section Township Range ¼¼, Section Township Range	g, Bate wen completed _	(Month) (Day)	(Year)		
¼¼, Section Township Range ¼¼, Section Township Range	. The place(s) of use of wate	er. If same as Item 3, c	heck this box 🗆.		
¼¼, Section Township Range	<u> </u>	Section Town	ship	Range	. ,
Attach additional sheet if necessary.					
D. DATE <u>3-54-81</u> SIGNATURE OF REGISTRANT William W. Film	Attach additional shoot if r	necessary.		\sim	
WITHING OF REGISTRANT WITHING	Attach additional shoot if r	NATURE OF RECIST	ANT LIMME	11.1 27.1	
MICROFILME	Attach additional shoot if r	necessary. SNATURE OF REGISTR	RANT William	W, Fiter	

INSTRUCTIONS FOR COMPLETING REGISTRATION FORM

General Instructions

- A person who owns an "Existing Well" shall register the well, pursuant to A.R.S. 45-593, by filing this form in <u>duplicate</u> with the Department of Water Resources not later than midnight June 14, 1982. The form must be completed and signed. Failure to do so will constitute a violation of A.R.S. 45-593, and may subject the well owner to injunction and/or civil penalties, pursuant to A.R.S. Title 45, Article 12.
- 2. An "Existing Well" means, (1) a well which was drilled on or before June 12, 1980 and which is not abandoned or sealed, or (2) a well which was not completed on or before June 12, 1980, but for which a Notice of Intention to Drill was on file with the Arizona Water Commission on or before June 12, 1980.
- 3. No registration fee is required for Exempt Wells. A \$10.00 registration fee must accompany registration forms for all Non-Exempt Wells.
- 4. An "Exempt Well" means a well having a pump with a maximum capacity of not more than 35 gallons per minute which is used to withdraw groundwater. An Exempt Well may include the non-commercial irrigation of not more than 1 acre of land.
- 5. A "Non-Exempt Well" means a well that is not an "Exempt Well".

INSTRUCTIONS FOR REGISTRATION QUESTIONS

- The Registrant must be the owner of the well and may be an individual, public or private corporation, company, partnership, firm, association, society, estate, trust, any other private organization or enterprise, the United States, any state, territory or country or a governmental entity, political subdivision or municipal corporation organized under or subject to the constitution and laws of this State.
- 2. If you own an existing irrigation well drilled at any time, or any other type of well drilled on or after June 20, 1968, you should have an assigned control and/or file number. Write these numbers in item 2. If you do not know the number, please explain the reason on the form or on an attached sheet.
- 3. a. Fill in the Section, Township and Range in all cases if it is available.
 - b. If the well is in a subdivision and you have this information, give the subdivision name, Lot Number, and Address.
- 4. Show all purposes for which the water is used.
- 5. If the well is used for irrigation, give the number of acres irrigated in 1980 from the well.
- 6. If the owner of the land is an individual, give the last name, first name, middle initial. If the owner of the land is a corporation, partnesship, firm, etc., fill in the appropriate title.

ARIZONA

- 7. Complete the section on Well Data with the most accurate information available to you. If the data is not available, write N/A in the blanks.
- 8. Give the legal description of the place of use of the water. If place of use is in a subdivision and legal description is not available, give the subdivision name, Lot Number and/or address on the blank line.
- 9. The person in whose name a well is registered shall notify the Department of any change in ownership and shall keep all information on the registration record current and accurate. A form entitled "Change of Well Information/Ownership" is available for this purpose. A blank form will be furnished with the returned duplicate copy of the registration form.



2621 EAST CAMELBACK ROAD • SUITE 190 • PHOENIX, ARIZONA 85016 • (602) 956-3812



November 13, 1985

Operation Division Department of Water Resources 99 East Virginia Avenue Suite 100 Phoenix, Arizona 85004

Dear Sirs:

Regarding the transfer of water rights on the Teacup Ranch from the Fitch Corporation to Rick Bader, attached please find:

- 1. \$80.00 assignment fee
- 2. Sixteen signed and notorized assignment forms for the following rights:
 - a. 1 registration of stock pond (#38's)
 - b. 8 water rights registration (#36's)
 - c. 7 certificates of water right

(3.) Eight signed change of well ownership forms for well registrations (#55's)

Should you have any questions or need additional information please don't hesitate to call.

Sincerely,

Tom A. Rolston Doane Western Company

TAR:keg Enclosures

cc: Rick Bader Kent Fitch Charles Lowe

MICROFILMED

DEPARTMENT OF WATER RESOURCES 99 East Virginia Avenue Suite 100 Phoenix, Arizona 85004 CHANGE OF WELL INFORMATION Registration Number 55-___631448 I request the following information be changed in Well File Number D(4-12)19 ac 19 85 Date October 15 Owner ent Fitch STATEMENT OF CHANGE OF WELL OWNERSHIP , state that I am (no longer) the I, Kent Fitch (means) owner of the well described below: Township 4S Range 12E Section 19 , SW 2 NE ł Registration #55- 631448 File No. D(4-12)19 ac Rick Bader Kent Fitch Previous Owner New Owner The Fitch Corporation Dobson-Bader <u>Rt. 1, Box</u> 8 514 South Drew, Suite A Address Address 85236 85202 Higley, AZMesa Α7 Zip City State City State Zip

NOTE: ARS \$45-593 requires that the Department be notified of change of well ownership and that the well owner is required to keep the Department's Well Registration records current and accurate. Well data and ownership changes must be submitted within <u>30 days</u> after changes take place.

NOTE: SAVE THIS FORM TO REPORT FUTURE CHANGES IN OWNERSHIP OR WELL DATA SUCH AS PUMP CAPACITY, ETC. MICROFILMED

DWR-55-51-12/83

	DEPARTMENT OF WATER RE	SOURCES	au	101 III
	99 EAST VIRGINIA AVENU Phoenix, Arizona 85004			RENED
			E MA	11 1982 E
	REGISTRATION OF EXIST	ING WELLS	EL	ER RESOURCE
	READ INSTRUCTIONS ON BACK OF THIS FO	RM BEFORE C	OMPLETINE	TITE TO
	PRINT OR TYPE - FILE IN	DUPLICATE	1	110
		FOR	OFFICE USE C	1
	REGISTRATION FEE (CHECK ONE)	REGISTRATION FILE NO. $D(4)$		330
EX	(EMPT WELL (NO CHARGE)	FILED 5-11		9:45
NC	DN-EXEMPT WELL — \$10.00	(DA1	E)	(TIME)
	<u></u>	INA		e .
	Name of Registrant:			
•	Bureau of Land Management	·		
			lrizona	85017
	(Address) (City)		State)	(Zip)
2.	File and/or Control Number under previous groundwater la NA 35-	N-A		
	(File Number) (Control Number)	(117)	<u> </u>	
3.	a. The well is located within the 141414	<u>NW</u> ¼, Sectio	on <u>19</u>	· · · · · · · · · · · · · · · · · · ·
	of Township4SN/S, Range12		W. G & SR	B & M. in the
		<u> </u>		
	County ofPina]	 		
	County ofPinal	.		
1.	County of <u>Pinal</u> b. If in a subdivision: Name of subdivision <u>NA</u> Lot No, Address	 		
¥.	County ofPinal b. If in a subdivision: Name of subdivisionNA	 		
¥.	County of Pinal b. If in a subdivision: Name of subdivision NA Lot No.	 ockwater - dom		
	County of <u>Pinal</u> b. If in a subdivision: Name of subdivision <u>NA</u> Lot No. <u>Address</u> The principal use(s) of water (Examples: irrigation - sto	 ockwater - dom		
5.	County of Pinal b. If in a subdivision: Name of subdivision NA Lot No.	 ockwater - dom	estic - munic	
¥. 5.	County of Pinal b. If in a subdivision: Name of subdivision NA Lot No. , Address The principal use(s) of water (Examples: irrigation - sto Stockwater If for irrigation use, number of acres irrigated from well	 ockwater - dom	estic - munic	
5.	County of Pinal b. If in a subdivision: Name of subdivision NA Lot No. , Address The principal use(s) of water (Examples: irrigation - sto Stockwater If for irrigation use, number of acres irrigated from well	 ockwater - dom 	estic - munic	
5. 5.	County ofPina] b. If in a subdivision: Name of subdivisionNA Lot No, Address The principal use(s) of water (Examples: irrigation - store Stockwater If for irrigation use, number of acres irrigated from well Owner of land on which well is located. If same as Item	 ockwater - dom 	estic - munic pox 🖾	ipal - industrial)
5. 3.	County ofPina] b. If in a subdivision: Name of subdivisionNA Lot No, Address The principal use(s) of water (Examples: irrigation - stores stockwater) If for irrigation use, number of acres irrigated from well Owner of land on which well is located. If same as Item (Address) (City) Well data (If data not available, write N/A) a. Depth of Well	NA 1, check this I	estic - munic pox 🖾	ipal - industrial)
5. 5.	County ofPina] b. If in a subdivision: Name of subdivisionNA Lot No, Address The principal use(s) of water (Examples: irrigation - stores stockwater) If for irrigation use, number of acres irrigated from well Owner of land on which well is located. If same as Item (Address) (City) Well data (If data not available, write N/A) a. Depth of Well6 Diameter of casing6	 Dockwater - dom NA 1, check this I) feet	estic - munic pox 🖾	ipal - industrial)
5. 5.	County ofPina] b. If in a subdivision: Name of subdivisionNA Lot No, Address The principal use(s) of water (Examples: irrigation - stores stockwater) If for irrigation use, number of acres irrigated from well Owner of land on which well is located. If same as Item	 Dockwater - dom 1, check this I feet feet inches	estic - munic pox 🖾	ipal - industrial)
5. 5.	County ofPina] b. If in a subdivision: Name of subdivisionNA Lot No, Address The principal use(s) of water (Examples: irrigation - storest Stockwater) If for irrigation use, number of acres irrigated from well Owner of land on which well is located. If same as Item (Address) (Address) (City) Well data (If data not available, write N/A) a. Depth of Well6 Diameter of casing6 c. Depth of casing6 MA	NA 1, check this I feet inches feet	estic - munic	ipal - industrial)
5. 5.	County ofPina] b. If in a subdivision: Name of subdivisionNA Lot No, Address The principal use(s) of water (Examples: irrigation - stores stockwater) If for irrigation use, number of acres irrigated from well Owner of land on which well is located. If same as Item (Address) (Address) (City) Well data (If data not available, write N/A) a. Depth of Well6 Diameter of casing6 c. Depth of casing150 d. Type of casingNA		estic - munic	ipal - industrial) (Zip)
5. 5.	County ofPina] b. If in a subdivision: Name of subdivisionNA	 Dockwater - dom NA 1, check this I feet feet gallons pu feet below 59	estic - munic	ipal - industrial) (Zip)
5. 5.	County ofPina] b. If in a subdivision: Name of subdivisionNA		estic - munic	ipal - industrial) (Zip)
5.	County ofPina] b. If in a subdivision: Name of subdivisionNA Lot No, Address The principal use(s) of water (Examples: irrigation - stores stockwater) If for irrigation use, number of acres irrigated from well Owner of land on which well is located. If same as Item (Address) (Address) (City Well data (If data not available, write N/A) a. Depth of Well		estic - munic (State) er minute. w land surfac	ipal - industrial) (Zip)
5.	County ofPina] b. If in a subdivision: Name of subdivisionNA Lot No, Address The principal use(s) of water (Examples: irrigation - sto	 Dockwater - dom 1, check this I 1, check this I 1, check this I feet feet 	estic - munic 	
5.	County ofPina] b. If in a subdivision: Name of subdivisionNA Lot No, Address The principal use(s) of water (Examples: irrigation - stores stockwater) If for irrigation use, number of acres irrigated from well Owner of land on which well is located. If same as Item (Address) (Address) (City Well data (If data not available, write N/A) a. Depth of Well	 Dockwater - dom 1, check this I 1, check this I 1, check this I feet feet 	estic - munic 	
5.	County ofPina] b. If in a subdivision: Name of subdivisionNA Lot No, Address The principal use(s) of water (Examples: irrigation - sto	 Dockwater - dom 1, check this I 1, check this I 1, check this I feet feet 	estic - munic 	

INSTRUCTIONS FOR COMPLETING REGISTRATION FORM

General Instructions

- A person who owns an "Existing Well" shall register the well, pursuant to A.R.S. 45-593, by filing this form in <u>duplicate</u> with the Department of Water Resources not later than midnight June 14, 1982. The form must be completed and signed. Failure to do so will constitute a violation of A.R.S. 45-593, and may subject the well owner to injunction and/or civil penalties, pursuant to A.R.S. Title 45, Article 12.
- 2. An "Existing Well" means, (1) a well which was drilled on or before June 12, 1980 and which is not abandoned or sealed, or (2) a well which was not completed on or before June 12, 1980, but for which a Notice of Intention to Drill was on file with the Arizona Water Commission on or before June 12, 1980.
- 3. No registration fee is required for Exempt Wells. A \$10.00 registration fee must accompany registration forms for all Non-Exempt Wells.
- 4. An "Exempt Well" means a well having a pump with a maximum capacity of not more than 35 gallons per minute which is used to withdraw groundwater. An Exempt Well may include the non-commercial irrigation of not more than 1 acre of land.
- 5. A "Non-Exempt Well" means a well that is not an "Exempt Well".

INSTRUCTIONS FOR REGISTRATION QUESTIONS

- 1. The Registrant must be the owner of the well and may be an individual, public or private corporation, company, partnership, firm, association, society, estate, trust, any other private organization or enterprise, the United States, any state, territory or country or a governmental entity, political subdivision or municipal corporation organized under or subject to the constitution and laws of this State.
- 2. If you own an existing irrigation well drilled at any time, or any other type of well drilled on or after June 20, 1968, you should have an assigned control and/or file number. Write these numbers in item 2. If you do not know the number, please explain the reason on the form or on an attached sheet.
- 3. a. Fill in the Section, Township and Range in all cases if it is available.
- 4. Show all purposes for which the water is used.
- 5. If the well is used for irrigation, give the number of acres irrigated in 1980 from the well.
- 6. If the owner of the land is an individual, give the last name, first name, middle initial. If the owner of the land is a corporation, partnership, firm, etc., fill in the appropriate title.
- 7. Complete the section on Well Data with the most accurate information available to you. If the data is not available, write N/A in the blanks.
- 8. Give the legal description of the place of use of the water. If place of use is in a subdivision and legal description is not available, give the subdivision name, Lot Number and/or address on the blank line.
- 9. The person in whose name a well is registered shall notify the Department of any change in ownership and shall keep all information on the registration record current and accurate. A form entitled "Change of Well Information/Ownership" is available for this purpose. A blank form will be furnished with the returned duplicate copy of the registration form.

DEPARTMENT OF WATER RESOURCES 99 EAST VIRGINIA AVENUE

Maser -

27 27 27 27

,

ų.

PHOENIX, ARIZONA 85004

REGISTRATION OF EXISTING WELLS

	BEFORE COMPLETING
PRINT OR TYPE – FILE IN DU	
L L L L L L L L L L L L L L L L L L L	FOR OFFICE USE ONLY
ARIZONA	
REGISTRATION FFF (CHECK LINE) (1) 9941 (1997)	EGISTRATION NO. 55- 631 445
EXEMPT WELL (NO CHARGE)	LE NO. D(4-12)23dd
10N-EXEMPT WELL - \$10.00	(DATE)
	A
the CUP Rungh Futch Phastaring CORP. He	That take h Prizs ,
STAR ROSTE Low Linge, 85228 458 So he BARON MIZA	<u>AZ</u> <u>85'202</u> (State) (Zip)
(Address)	(State) (Zip)
File and/or Control Number under previous groundwater law:	
78-115431 35- (File Number) (Control Number)	
a. The well is located within the <u>\$75_14</u> <u>\$75_14</u>	
of Township <u>4 So. N/S</u> , Range <u>12</u>	<u>/=. E/W</u> , G & SRB & M, in the
County of Prive L	
b. If in a subdivision: Name of subdivision	
Lot No, Address	
If for irrigation use, number of acres irrigated from well Owner of land on which well is located. If same as Item 1,	
(Address) (City)	(State) (Zip)
(Address) (City) Well data (If data not available, write N/A)	(State) (Zip)
	(State) (Zip)
Well data (If data not available, write N/A)	
Well data (If data not available, write N/A) a. Depth of Well	feet
Well data (If data not available, write N/A) a. Depth of Well b. Diameter of casing c. Depth of casing d. Type of casing	feet inches feet
Well data (If data not available, write N/A) a. Depth of Well	feet inches feet gallons per minute.
Well data (If data not available, write N/A) a. Depth of Well b. Diameter of casing c. Depth of casing d. Type of casing e. Maximum pump capacity f. Depth to water	feet inches feet
Well data (If data not available, write N/A) a. Depth of Well	feet inches feet gallons per minute. feet below land surface.
Well data (If data not available, write N/A) a. Depth of Well b. Diameter of casing c. Depth of casing d. Type of casing e. Maximum pump capacity f. Depth to water g. Date well completed (Month) (Day)	feet inches feet gallons per minute. feet below land surface.
Well data (If data not available, write N/A) a. Depth of Well	feet inches feet gallons per minute. feet below land surface.
Well data (If data not available, write N/A) a. Depth of Well b. Diameter of casing c. Depth of casing d. Type of casing e. Maximum pump capacity f. Depth to water g. Date well completed (Month) (Day) (Year) The place(s) of use of water. If same as Item 3, check this % %, Section	feet inches feet gallons per minute. feet below land surface. box □. Range
Well data (If data not available, write N/A) a. Depth of Well	feet inches feet gallons per minute. feet below land surface. box □. Range
Well data (If data not available, write N/A) a. Depth of Well b. Diameter of casing c. Depth of casing d. Type of casing e. Maximum pump capacity f. Depth to water g. Date well completed (Month) (Day) (Year) The place(s) of use of water. If same as Item 3, check this % %, Section	feet inches feet gallons per minute. feet below land surface. box □. Range
Well data (If data not available, write N/A) a. Depth of Well b. Diameter of casing c. Depth of casing d. Type of casing e. Maximum pump capacity f. Depth to water g. Date well completed (Month) (Day) (Year) The place(s) of use of water. If same as Item 3, check this ¼ _¼, Section ¼ ¼, Section	feet inches feet gallons per minute. feet below land surface. box □. Range Range

INSTRUCTIONS FOR COMPLETING REGISTRATION FORM

General Instructions

- A person who owns an "Existing Well" shall register the well, pursuant to A.R.S. 45-593, by filing this form in <u>duplicate</u> with the Department of Water Resources not later than midnight June 14, 1982. The form must be completed and signed. Failure to do so will constitute a violation of A.R.S. 45-593, and may subject the well owner to injunction and/or civil penalties, pursuant to A.R.S. Title 45, Article 12.
- 2. An "Existing Well" means, (1) a well which was drilled on or before June 12, 1980 and which is not abandoned or sealed, or (2) a well which was not completed on or before June 12, 1980, but for which a Notice of Intention to Drill was on file with the Arizona Water Commission on or before June 12, 1980.
- 3. No registration fee is required for Exempt Wells. A \$10.00 registration fee must accompany registration forms for all Non-Exempt Wells.
- 4. An "Exempt Well" means a well having a pump with a maximum capacity of not more than 35 gallons per minute which is used to withdraw groundwater. An Exempt Well may include the non-commercial irrigation of not more than 1 acre of land.
- 5. A "Non-Exempt Well" means a well that is not an "Exempt Well".

INSTRUCTIONS FOR REGISTRATION QUESTIONS

- 1. The Registrant must be the owner of the well and may be an individual, public or private corporation, company, partnership, firm, association, society, estate, trust, any other private organization or enterprise, the United States, any state, territory or country or a governmental entity, political subdivision or municipal corporation organized under or subject to the constitution and laws of this State.
- If you own an existing irrigation well drilled at any time, or any other type of well drilled on or after June 20, 1968, you should have an assigned control and/or file number. Write these numbers in item 2. If you do not know the number, please explain the reason on the form or on an attached sheet.
- 3. a. Fill in the Section, Township and Range in all cases if it is available.
 - b. If the well is in a subdivision and you have this information, give the subdivision name, Lot Number, and Address.
- 4. Show all purposes for which the water is used with the
- 5. If the well is used for irrigation, give the number of acres irrigated in 1980 from the well.
- 6. If the owner of the land is an individual, give the last name, first name, middle initial. If the owner of the land is a corporation, partnership, first, setc., fill in the appropriate title.
- 7. Complete the section on Well Data with the most accurate information available to you. If the data is not available, write N/A in the blanks.
- 8. Give the legal description of the place of use of the water. If place of use is in a subdivision and legal description is not available, give the subdivision name, Lot Number and/or address on the blank line.
- 9. The person in whose name a well is registered shall notify the Department of any change in ownership and shall keep all information on the registration record current and accurate. A form entitled "Change of Well Information/Ownership" is available for this purpose. A blank form will be furnished with the returned duplicate copy of the registration form.

DEPARTMENT OF	WATER RESOURCES		
99 East Vi	rginia Avenue		
	te 100		
· Phoenix, A	rizona 85004		
CHANGE OF WE	LL INFORMATION		
Registration Number 55- 631445			
,		23 (4-12)	dđ
I request the following information be cha	nged in Well File Number		
	<u></u>		
		<u></u>	
	1 (1)		
·			
Date October 15 , 19 85	Kult		
······································	Signature of Well Own	er	
	Kent Fitch		
STATEMENT OF CHA	NGÉ OF WELL OWNERSHIP		
I, Kent Fitch	, state that I	am (no lon	ger) the
(maxe) owner of the well described below:			
		_	
Township 4S Range 12E Section 23	$\underline{}, \underline{} \underline{SE } \underline{\overset{1}{4} } \underline{SE } \underline{\overset{1}{4} } \underline{\qquad}$	¹	м
Registration #556314451	File No. <u>D(4-12)23</u> dd		
Kent Fitch	Rick Bader		
Previous Owner	New Owner		
The Fitch Corporation	Dobson-Bader		
514 South Drew, Suite A	Rt. 1, Box 8		
Address	Address		
Mesa, AZ 85202	Higley,	AZ	85236
City State Zip	City	State	Zip

NOTE: ARS \$45-593 requires that the Department be notified of change of well ownership and that the well owner is required to keep the Department's Well Registration records current and accurate. Well data and ownership changes must be submitted within <u>30 days</u> after changes take place.

NOTE: SAVE THIS FORM TO REPORT FUTURE CHANGES IN OWNERSHIP OR WELL DATA SUCH AS PUMP CAPACITY, ETC. WATER R DEP MED

DWR-55-51-12/83

DEPARTMENT OF WATER RESOURCES

•

- -

99 EAST VIRGINIA AVENUE

PHOENIX ARIZONA #5004

	P40	ENIX, ARIZONA 85004		
	••••••••••••••••••••••••••••••••••••••	ON OF EXIST		
	READ INSTRUCTIONS ON BA			ETING
	PRINT OR TYP	PE - FILE IN	DUPLICATE	
	•	· .		48
	A	RIZONA PT. OF	FOR OFFIC REGISTRATION NO. 55	E USE ONLY
	REGISTRATION FEE (CHECK ONE)			
E	KEMPT WELL (NO CHARGE)	NR 24 P1 :17	FILE NO. D(4-12 FILED MAR 2419	82 AT 1:17 pm
N	DN-EXEMPT WELL - \$10.00	WATER	INA	J. J
	n	200010-0	АМА	
1.	Name of Registrant: <u>Trade Cup Research</u> Fatch Ph Strater Cool (1995)	, USTIERING LARF	. I KEINT Fotch	PRES.
	STAR RTICOOLIUSIS 458 SO. 48 BH	Row Mian	42	85202
	(Address)	(City)	(State)	(Zip)
2.	File and/or Control Number under previo	ous groundwater la	w:	
	78-115432			
	(File Number)	(Control Number)	·	
3.	a. The well is located within the $5a$			
	of Township <u>4 See N</u> County of <u>Priva L</u>			& SRB & M, in the
	b. If in a subdivision: Name of subdivi Lot No, Address			
4.	The principal use(s) of water (Exampl	les: irrigation - sto	ockwater - domestic -	municipal - industrial)
	STOCK	٢		·
5.	If for irrigation use, number of acres irr	igated from well	· ·	
6.	Owner of land on which well is located.	. If same as Item	1, check this box 🗵	Q
	(Address)	(City) (State)	(Zip)

	(Address)	(City)	(State)	(Zip)
7.	Well data (If data not available, write N/A)			
	a. Depth of Well	····, ;-····	feet	
	b. Diameter of casing/	//	inches	
	c. Depth of casing/	1/	feet	
	d. Type of casing	1.		
	e. Maximum pump capacity		gallons per minute.	
	f. Depth to water)	feet below land surface	9.
	g. Date well completed ////	(Year)	. •	
8.	The place(s) of use of water. If same as item 3	, check this b	ox □.	
	¼¼¼, Section To	wnship	Range	
	¼¼¼, Section To	wnship	Range	
	Attach additional sheet if necessary.			>
9.	DATE 3-24-82 SIGNATURE OF REGIS		illiam With	5/
	DATE <u>3-24-82</u> SIGNATURE OF REGIS		mmayer	IICROFILMED

INSTRUCTIONS FOR COMPLETING REGISTRATION FORM

General Instructions

- 1. A person who owns an "Existing Well" shall register the well, pursuant to A.R.S. 45-593, by filing this form in duplicate with the Department of Water Resources not later than midnight June 14, 1982. The form must be completed and signed. Failure to do so will constitute a violation of A.R.S. 45-593, and may subject the well owner to injunction and/or civil penalties, pursuant to A.R.S. Title 45, Article 12.
- An "Existing Well" means, (1) a well which was drilled on or before June 12, 1980 and which is 2. not abandoned or sealed, or {2} a well which was not completed on or before June 12, 1980, but for which a Notice of Intention to Drill was on file with the Arizona Water Commission on or before June 12, 1980.
- No registration fee is required for Exempt Wells. A \$10.00 registration fee must accompany regis-3. tration forms for all Non-Exempt Wells.
- An "Exempt Well" means a well having a pump with a maximum capacity of not more than 35 4. gallons per minute which is used to withdraw groundwater. An Exempt Well may include the non-commercial irrigation of not more than 1 acre of land.
- A "Non-Exempt Well" means a well that is not an "Exempt Well". 5.

INSTRUCTIONS FOR REGISTRATION QUESTIONS

- The Registrant must be the owner of the well and may be an individual, public or private corporation, company, partnership, firm, association, society, estate, trust, any other private organization or enterprise, the United States, any state, territory or country or a governmental entity, political subdivision or municipal corporation organized under or subject to the constitution and laws of this State.
- If you own an existing irrigation well drilled at any time, or any other type of well drilled on or 2. after June 20, 1968, you should have an assigned control and/or file number. Write these numbers in item 2. If you do not know the number, please explain the reason on the form or on an attached sheet.
- Fill in the Section, Township and Range in all cases if it is available. 3. a.
 - If the well is in a subdivision and you have this information, give the subdivision name, Lot h Number, and Address.
- Show all purposes for which the water seed of a 4.
- If the well is used for irrigation, give the number of acres irrigated in 1980 from the well. 5.

If the owner of the land is an individual, give the last name, first name, middle initial. If the owner 6 of the land is a corporation, partnership, firm, etc., fill in the appropriate title.

VEISON

- Complete the section on Well Data with the most accurate information available to you. If the data 7. is not available, write N/A in the blanks.
- Give the legal description of the place of use of the water. If place of use is in a subdivision and 8. legal description is not available, give the subdivision name, Lot Number and/or address on the blank line.
- 9. The person in whose name a well is registered shall notify the Department of any change in ownership and shall keep all information on the registration record current and accurate. A form entitled "Change of Well Information/Ownership" is available for this purpose. A blank form will be furnished with the returned duplicate copy of the registration form.

	DEPARTMENT OF	WATER RESOURCES		
		rginia Avenue		
		te 100		
		Arizona 85004		
	Theenix, P	1112011a 05004		
	CHANGE OF WE	LL INFORMATION		
Registration Number 55	631446			
I request the following inf	ormation be cha	anged in Well Fil	e Number <u>D(4-1</u>	2) 23 dd
				· · · · · · · · · · · · · · · · · · ·
· · · · · · · · · · · · · · · · · · ·				
		7		
	· · ·			
Date_October 15	, 19_ 85		jw	······
		P 1	lell Owner	
S	TATEMENT OF CH	Rent Fitch ANCE OF WELL OWNE	ERSHIP	
I, Kent Fitch		, state	e that I am (no lo	onger) the
(news) owner of the well des	cribed below:			
Township_4S Range_12E	_ Section _23_	, <u></u>	<u></u> z	
Registration #55 631446		File No. <u>D(4-12</u>)23 dd	
Kent Fitch		<u>_Rick Bader</u>		
Previous Owner		New Owner		
The Fitch Corporation		Dobson~Bader		
514 South Drew, Suite A	· · · · · · · · · · · · · · · · · · ·	<u>_Rt. 1. Box 8</u>	**************************************	
Address		Address	··· ·	
Mesa, AZ	85202	Higley.	AZ	85236
City State	Zip	City	State	<u>05250</u> Zip
-	•	-		F

NOTE: ARS \$45-593 requires that the Department be notified of change of well ownership and that the well owner is required to keep the Department's Well Registration records current and accurate. Well data and ownership changes must be submitted within <u>30 days</u> after changes take place.

NOTE: SAVE THIS FORM TO REPORT FUTURE CHANGES IN OWNERSHIP OR WELL DATA SUCH AS PUMP CAPACITY ETC. DEF WATER MICROFILMED

DWR-55-51-12/83

				4
•	DEPARTMENT OF WATER RESOL 99 east virginia avenue phoenix, arizona 85004	JRCES		. 4
RE	GISTRATION OF EXISTING	WELLS		
READ INSTRUCT	IONS ON BACK OF THIS FORM	BEFORE COMPLETI	NG	
r.	AINT OR TYPE - FILE, IN DUF	FOR OFFICE US		
REGISTRATION FEE (CHECK Exempt well (NO Charge)	UNE)	BISTRATION NO. 55-63 E NO. D (4-12)31 ED MAR 24 1982 AT	da	
NON-EXEMPT WELL - \$10.00		(DA+E)	(01ME)	
1. Name of Registrant:	Am			
<u>1154 Cv (Kunch - F.</u> 5747 107 6 4 4 19 F <u>- 85328</u> 45 (Address)	itch Playsiter any CORP. King Son An association (City)		<u>کے ملے کی ج</u> (Zip)	
2. File and/or Control Number 78-11449,8 (File Number) 175428	r under previous groundwater law: 35(Control Number)			
3. a. The well is located with of Township <u>4</u> County of <u>PIA</u> b. If in a subdivision: Na	thin the <u>4 _5E _4</u> <u></u>	2 <i>/≅ ⊧</i> E/W, G & S	SRB & M, in the	
4. The principal use(s) of wate	er (Examples: irrigation - stockw			· •,
ي	Tock	ater - domestic - mui	nicipal - industrial)	
5. If for irrigation use, numbe	11		nicipal - industrial}	
6. Owner of land on which w	er of acres irrigated from well vell is located. If same as Item 1, o			
-	TOCK r of acres irrigated from well rell is located. If same as Item 1, o (City) lable, write N/A)		nicipal - industrial} 	
 Owner of land on which w (Address) Well data (If data not avai a. Depth of Well b. Diameter of casing c. Depth of casing 	PTBCK er of acres irrigated from well vell is located. If same as Item 1, o (City) lable, write N/A)	(State) (State) - feet - inches - feet - gallons per minute. - feet below land sur	(Zip)	
 Owner of land on which wards (Address) Well data (If data not avairal a. Depth of Well	TOCK r of acres irrigated from well rell is located. If same as Item 1, o (City) lable, write N/A)	(State) (State) _ feet _ inches _ feet _ gallons per minute. _ feet below land sur _ feet below land sur 	(Zip)	

INSTRUCTIONS FOR COMPLETING REGISTRATION FORM

General Instructions

- 1. A person who owns an "Existing Well" shall register the well, pursuant to A.R.S. 45-593, by filing this form in <u>duplicate</u> with the Department of Water Resources not later than midnight June 14, 1982. The form must be completed and signed. Failure to do so will constitute a violation of A.R.S. 45-593, and may subject the well owner to injunction and/or civil penalties, pursuant to A.R.S. Title 45, Article 12.
- 2. An "Existing Well" means, (1) a well which was drilled on or before June 12, 1980 and which is not abandoned or sealed, or (2) a well which was not completed on or before June 12, 1980, but for which a Notice of Intention to Drill was on file with the Arizona Water Commission on or before June 12, 1980.
- 3. No registration fee is required for Exempt Wells, A \$10.00 registration fee must accompany registration forms for all Non-Exempt Wells.
- 4. An "Exempt Well" means a well having a pump with a maximum capacity of not more than 35 gallons per minute which is used to withdraw groundwater. An Exempt Well may include the non-commercial irrigation of not more than 1 acre of land.
- 5. A "Non-Exempt Well" means a well that is not an "Exempt Well".

INSTRUCTIONS FOR REGISTRATION QUESTIONS

- The Registrant must be the owner of the well and may be an individual, public or private corporation, company, partnership, firm, association, society, estate, trust, any other private organization or enterprise, the United States, any state, territory or country or a governmental entity, political subdivision or municipal corporation organized under or subject to the constitution and laws of this State.
- If you own an existing irrigation well drilled at any time, or any other type of well drilled on or after June 20, 1968, you should have an assigned control and/or file number. Write these numbers in item 2. If you do not know the number, please explain the reason on the form or on an attached sheet.
- 3. a. Fill in the Section, Township and Range in all cases if it is available.
 - b. If the well is in a subdivision and you have this information, give the subdivision name, Lot Number, and Address.
- 4. Show all purposes for which the water is used and the second s

. .

5. If the well is used for irrigation, give the number of acres irrigated in 1980 from the well.

185 MIK SV 61 :11

6. If the owner of the land is an individual, give the last name, first name, middle initial. If the owner of the land is a corporation, partnership, firm, etc., fill in the appropriate title.

VBISONV

- Complete the section on Well Data with the most accurate information available to you. If the data
 is not available, write N/A in the blanks.
- 8. Give the legal description of the place of use of the water. If place of use is in a subdivision and legal description is not available, give the subdivision name, Lot Number and/or address on the blank line.
- 9. The person in whose name a well is registered shall notify the Department of any change in ownership and shall keep all information on the registration record current and accurate. A form entitled "Change of Well Information/Ownership" is available for this purpose. A blank form will be furnished with the returned duplicate copy of the registration form.

		· · ·		
	DEPARTMENT OF	WATER RESOURCES		
		Irginia Avenue		
		ite 100		
	Phoenix, A	Arizona 85004		
	CHANGE OF WI	ELL INFORMATION		
Registration Number 556	31442			
I request the following infor	rmation be cha	anged in Well File Nu	umber_D(4-12)3	31 da
·				
	يستريب بالعلي الكالي منها البريس المتشكا الفاسات		-1	
			X	
Date <u>October 15</u>	, 19_ <u>85</u>		<u> </u>	
Date <u>October 15</u> ST/		Signature of Well Kept Fitch		
STA	ATEMENT OF CH	Signature of Well Kent Fitch ANGE OF WELL OWNERSH	IP	onger) the
ST/ I, <u>Kent Fitch</u>	ATEMENT OF CH	Signature of Well Kent Fitch ANGE OF WELL OWNERSH	IP	onger) the
STA	ATEMENT OF CH	Signature of Well Kent Fitch ANGE OF WELL OWNERSH	IP	onger) the
ST/ I, <u>Kent Fitch</u>	ATEMENT OF CH	Signature of Well Kent Fitch ANGE OF WELL OWNERSH	IP at I am (no 1	onger) the
STA I, <u>Kent Fitch</u> (Rgy) owner of the well descr	ATEMENT OF CH ribed below: Section <u>31</u>	Signature of Well Kent Fitch ANGE OF WELL OWNERSH	IP at I am (no 1 ¹	onger) the
STA I, <u>Kent Fitch</u> (ngw) owner of the well descr Township <u>45</u> Range <u>12E</u> Registration #55- <u>631442</u>	ATEMENT OF CH ribed below: Section <u>31</u>	Signature of Well Kent Fitch ANGE OF WELL OWNERSH , state the , <u>NE ¹/4</u> <u>SE ¹/4</u> File No. <u>D(4-12)31</u>	IP at I am (no 1 ¹	onger) the
STA I, <u>Kent Fitch</u> (ngw) owner of the well descr Township <u>45</u> Range <u>12E</u> Registration #55- <u>631442</u>	ATEMENT OF CH ribed below: Section <u>31</u>	Signature of Well Kent Fitch ANGE OF WELL OWNERSH , state the , <u></u> , <u>state the</u>	IP at I am (no 1 ¹	onger) the
STA I, <u>Kent Fitch</u> (REW) owner of the well descr Township <u>45</u> Range <u>12E</u> Registration #55- <u>631442 Kent Fitch</u>	ATEMENT OF CH ribed below: Section <u>31</u>	Signature of Well Kent Fitch ANGE OF WELL OWNERSH , state the , <u>NE</u> ^{1/2} <u>SE</u> ^{1/2} File No. <u>D(4-12)31</u>	IP at I am (no 1 ¹	onger) the
STA I, Kent Fitch (ngw) owner of the well desca Township 4s Range 12E Registration #55-631442 <u>Kent Fitch</u> Previous Owner The Fitch Corporation 514 South Drew, Suite A	ATEMENT OF CH ribed below: Section <u>31</u>	Signature of Well Kent Fitch ANGE OF WELL OWNERSH: ,, state the ,, state the ,, state the , state the 	IP at I am (no 1 ¹	onger) the
STA I, <u>Kent Fitch</u> (new) owner of the well descr Township <u>4s</u> Range <u>12E</u> Registration #55- <u>631442</u> <u>Kent Fitch</u> Previous Owner The Fitch Corporation	ATEMENT OF CH ribed below: Section <u>31</u>	Signature of Well Kent Fitch ANGE OF WELL OWNERSH ,, state the ,, state the ,, state the , state the 	IP at I am (no 1 ¹	onger) the
STA I, <u>Kent Fitch</u> (new) owner of the well desca Township <u>4s</u> Range <u>12E</u> Registration #55- <u>631442</u> <u>Kent Fitch</u> Previous Owner The Fitch Corporation <u>514 South Drew</u> , <u>Suite A</u>	ATEMENT OF CH ribed below: Section <u>31</u>	Signature of Well Kent Fitch ANGE OF WELL OWNERSH: ,, state the ,, state the ,, state the , state the 	IP at I am (no 1 ¹	onger) the

NOTE: ARS §45-593 requires that the Department be notified of change of well ownership and that the well owner is required to keep the Department's Well Registration records current and accurate. Well data and ownership changes must be submitted within <u>30 days</u> after changes take place.

NOTE: SAVE THIS FORM TO REPORT FUTURE CHANGES IN OWNERSHIP OR WELL DATA SUCH AS PUMP CAPACITY, ETC. 26 MICRO

DWR-55-51-12/83

DEPARTMENT OF WATER RESOURCES

Stander L.

99 EAST VIRGINIA AVENUE

PHOENIX, ARIZONA 85004

REGISTRATION OF EXISTING WELLS

READ INSTRUCTIONS ON BACK OF THIS FORM BEFORE COMPLETING PRINT OR TYPE - FILE IN DUPLICATE

· · · · · · · · · · · · · · · · · · ·	r'		
	1 ·	FOR OFFICE US	
REGISTRATION FEE (CHECK ONE)	ARIZONA	REGISTRATION NO. 55-	31447
· · · · · · · · · · · · · · · · · · ·		FILE NO. D[4-12]3	400
XEMPT WELL (NO CHARGE)	12 HAR 24 P1 :17	FILED MAR 24 1982 A	T / : 17 pm
ON-EXEMPT WELL \$10.00	MARTO.	INA	·
	WATER Resources	АМА	
Name of Registrant:	· · · · · · · · · · · · · · · · · · ·		
Name of Registrant: <u>TTEA CUP Rauch FITCH PI SPAR RT COLONGR 85128</u> 458 So. (Address)	LUSTERING LOFT	- KEANT Folch	- PRGS.
(Address)	HEBHEON /413	A = A 2. (State)	85202 (Zip)
		- 1674	(=16)
File and/or Control Number under p	-	aw:	
<u>78-115433</u> (File Number)	35- (Control Number)		
a. The well is located within the	SLO VA NIE VA	14. Section	4
of Township 44 See	N/S, Range /2	E/W, G &	SRB & M, in the
of Township <u>4 So</u> . County of <u>final</u>			
b. If in a subdivision: Name of su			
Lot No, Address			
The principal use(s) of water (Ex	amples: irrigation - st	ockwater - domestic - mu	nicipal - industrial
	с <u>Қ</u>		nicipai - industriai
	eK	·	nicipai - industriai
If for irrigation use, number of acre	eK	 1, check this box 🗆	nicipal - industrial
Sto If for irrigation use, number of acre Owner of land on which well is loc (Address)	сК is irrigated from well ated. If same as Item (Сіт	 1, check this box 🗆	· · · · · · · · · · · · · · · · · · ·
Sto If for irrigation use, number of acre Owner of land on which well is loc	сК is irrigated from well ated. If same as Item (Сіт	 1, check this box 🗆	· · · · · · · · · · · · · · · · · · ·
Sto If for irrigation use, number of acre Owner of land on which well is loc (Address) Well data (If data not available, write	сК is irrigated from well ated. If same as Item (Сіт	, 1, check this box □ y) (State)	· · · · · · · · · · · · · · · · · · ·
Sto If for irrigation use, number of acre Owner of land on which well is loc (Address) Well data (If data not available, writh a. Depth of Well	сК is irrigated from well ated. If same as Item (Сіт		· · · · · · · · · · · · · · · · · · ·
Sto If for irrigation use, number of acre Owner of land on which well is loc (Address) Well data (If data not available, write a. Depth of Well	сК is irrigated from well ated. If same as Item (Сіт	y) (State)	· · · · · · · · · · · · · · · · · · ·
Sto If for irrigation use, number of acre Owner of land on which well is loc (Address) Well data (If data not available, writa. Depth of Well	сК is irrigated from well ated. If same as Item (Сіт	y) (State)	(Zip)
Sto If for irrigation use, number of acre Owner of land on which well is loc (Address) Well data (If data not available, writh a. Depth of Well	cK is irrigated from well ated. If same as Item (Cit te N/A)	y) (State) (State) (State) (State) (State) (State)	(Zip)
Sto If for irrigation use, number of acre Owner of land on which well is loc (Address) Well data (If data not available, writa. Depth of Well b. Diameter of casing c. Depth of casing d. Type of casing e. Maximum pump capacity	cK is irrigated from well ated. If same as Item (Cit te N/A)	y) (State) y) (State) feet feet feet gallons per minute. feet below land su	(Zip)
Sto If for irrigation use, number of acre Owner of land on which well is loc (Address) Well data (If data not available, writh a. Depth of Well	cK es irrigated from well ated. If same as Item (Cit te N/A)	<pre>y) (State) y) (State) y) (State) y) gallons per minute. feet below land su (Year)</pre>	(Zip)
Sto If for irrigation use, number of acre Owner of land on which well is loc (Address) Well data (If data not available, writa. Depth of Well b. Diameter of casing c. Depth of casing d. Type of casing e. Maximum pump capacity f. Depth to water g. Date well completed (Month) The place(s) of use of water. If sam	cK is irrigated from well ated. If same as Item (Cit te N/A) (Day) ne as Item 3, check	 1, check this box (State) feet feet feet gallons per minute. feet below land su (Year) this box 	(Zip)
Sto If for irrigation use, number of acre Owner of land on which well is loc (Address) Well data (If data not available, writa. Depth of Well b. Diameter of casing c. Depth of casing d. Type of casing e. Maximum pump capacity f. Depth to water g. Date well completed (Month) The place(s) of use of water. If sam 1/41/41/4, Section	CK is irrigated from well ated. If same as Item (Cit te N/A) (Day) ne as Item 3, check Township	<pre>y) (State) y) (St</pre>	(Zip)
Sto If for irrigation use, number of acre Owner of land on which well is loc (Address) Well data (If data not available, writa. Depth of Well b. Diameter of casing c. Depth of casing d. Type of casing e. Maximum pump capacity f. Depth to water g. Date well completed (Month) The place(s) of use of water. If sam	CK is irrigated from well ated. If same as Item (Cit te N/A) (Day) ne as Item 3, check Township	<pre>y) (State) y) (St</pre>	(Zip)
Sto If for irrigation use, number of acre Owner of land on which well is loc (Address) Well data (If data not available, writa. Depth of Well b. Diameter of casing c. Depth of casing d. Type of casing e. Maximum pump capacity f. Depth to water g. Date well completed	CK is irrigated from well ated. If same as Item (Cit te N/A) (Day) ne as Item 3, check Township	<pre>1, check this box □ y) (State) feet feet gallons per minute. feet below land su (Year) this box □. Range Range</pre>	(Zip)
Sto If for irrigation use, number of acre Owner of land on which well is loc (Address) Well data (If data not available, writa. Depth of Well b. Diameter of casing c. Depth of casing d. Type of casing e. Maximum pump capacity f. Depth to water g. Date well completed	CK is irrigated from well ated. If same as Item (Cit te N/A) (Day) ne as Item 3, check Township	<pre>1, check this box □ y) (State) feet feet gallons per minute. feet below land su (Year) this box □. Range Range</pre>	(Zip)
Sto If for irrigation use, number of acre Owner of land on which well is loc (Address) Well data (If data not available, writa. a. Depth of Well b. Diameter of casing c. Depth of casing d. Type of casing e. Maximum pump capacity f. Depth to water g. Date well completed	CK is irrigated from well ated. If same as Item (Cit te N/A) (Day) ne as Item 3, check Township	<pre>1, check this box □ y) (State) feet feet gallons per minute. feet below land su (Year) this box □. Range Range</pre>	(Zip)

.

INSTRUCTIONS FOR COMPLETING REGISTRATION FORM

General Instructions

- A person who owns an "Existing Well" shall register the well, pursuant to A.R.S. 45-593, by filing this form in <u>duplicate</u> with the Department of Water Resources not later than midnight June 14, 1982. The form must be completed and signed. Failure to do so will constitute a violation of A.R.S. 45-593, and may subject the well owner to injunction and/or civil penalties, pursuant to A.R.S. Title 45, Article 12.
- An "Existing Well" means, (1) a well which was drilled on or before June 12, 1980 and which is not abandoned or sealed, or (2) a well which was not completed on or before June 12, 1980, but for which a Notice of Intention to Drill was on file with the Arizona Water Commission on or before June 12, 1980.
- 3. No registration fee is required for Exempt Wells. A \$10.00 registration fee must accompany registration forms for all Non-Exempt Wells.
- 4. An "Exempt Well" means a well having a pump with a maximum capacity of not more than 35 gallons per minute which is used to withdraw groundwater. An Exempt Well may include the non-commercial irrigation of not more than 1 acre of land.
- 5. A "Non-Exempt Well" means a well that is not an "Exempt Well".

.

INSTRUCTIONS FOR REGISTRATION QUESTIONS

- The Registrant must be the owner of the well and may be an individual, public or private corporation, company, partnership, firm, association, society, estate, trust, any other private organization or enterprise, the United States, any state, territory or country or a governmental entity, political subdivision or municipal corporation organized under or subject to the constitution and laws of this State.
- If you own an existing irrigation well drilled at any time, or any other type of well drilled on or after June 20, 1968, you should have an assigned control and/or file number. Write these numbers in item 2. If you do not know the number, please explain the reason on the form or on an attached sheet.
- 3. a. Fill in the Section, Township and Range in all cases if it is available.
 - b. If the well is in a subdivision and you have this information, give the subdivision name, Lot Number, and Address.

RESOURCES

- 4. Show all purposes for which the water is used.
- 5. If the well is used for irrigation, gives he manufact of acres irrigated in 1980 from the well.
- 6. If the owner of the land is an individual, give the last name, first name, middle initial. If the owner of the land is a corporation, partnership, firm, etc., fill in the appropriate title.
- 7. Complete the section on Well Data with the most accurate information available to you. If the data is not available, write N/A in the blanks.
- 8. Give the legal description of the place of use of the water. If place of use is in a subdivision and legal description is not available, give the subdivision name, Lot Number and/or address on the blank line.
- 9. The person in whose name a well is registered shall notify the Department of any change in ownership and shall keep all information on the registration record current and accurate. A form entitled "Change of Well Information/Ownership" is available for this purpose. A blank form will be furnished with the returned duplicate copy of the registration form.

DEPARTMENT OF WATER RESOURCES 99 East Virginia Avenue Suite 100 Phoenix, Arizona 85004

CHANGE OF WELL INFORMATION

Registration Number 55- 631447

I request the following information be changed in Well File Number____D(4-12)34 ac

·	·····			
	······	A ADT	Ff	
Date October 15	, 1 <u>9_85</u>	_ Jul fille	/	
		Signature of Well C Went Fitch)wner	
STATEMEN	T OF CHA	NGE OF WELL OWNERSHIP	5	
o ministra di	- 01 0141			
I, Kent Fitch		, state that	: I am (no	longer) the
(XXX) owner of the well described	below:			
Township 4S Range 12E Secti	on 34	. SW & NE &	ł	
Registration #55- 631447	F	ile NoD(4-12)34 a	c	
Kent Fitch		Rick Bader		
Previous Owner		New Owner		
The Fitch Corporation		Dobson-Bader		
514 South Drew, Suite A		Rt. 1, Box 8		
Address		Address		
Mesa, AZ 8	35202	Higley,	AZ	85236
City State	Zip	City	State	Zip

NOTE: ARS §45-593 requires that the Department be notified of change of well ownership and that the well owner is required to keep the Department's Well Registration records current and accurate. Well data and ownership changes must be submitted within 30 days after changes take place.

NOTE: SAVE THIS FORM TO REPORT FUTURE CHANGES IN OWNERSHIP OR WELL DATA SUCH AS PUMP CAPACITY, ETC. 1.2. 8. D. N

DWR-55-51-12/83

AZ DEPARTMENT OF WATER RESOURCES

WELL REGISTRY REPORT - WELLS55

Location D 4	.0 12.0	36 A A	Well R B 55 - 22		AMA NOT W	VITHIN ANY AMA OR INA
Registered Name	TIMIOUS PF 46558 E PE		ECCLESIASTICAL RETI	REAT Fi Application/Iss		WELLS (INTENTS OR APPLICATIONS) 2014
	KEARNEY		AZ 85137			
Owner Driller No. Driller Name Driller Phone County Parcel No. Intended Cap	B-J DRILLIN 520-586-328 PINAL 301-02-001			Watershed Registered Water Uses Registered Well Uses Discharge Method	DONNELLY W UPPER GILA DOMESTIC WATER PROD	RIVER DUCTION GE METHOD LISTED
Well Depth Pump Cap. Draw Down	0.00 0.00 0.00	D	Case Diam Case Depth Water Level Acres Irrig	0.00 0.00 0.00 0.00	Tested Cap CRT Log Finish	0.00 NO CASING CODE LISTED
Contaminati Tribe: GR Comments	ion Site: IC Maintenar		ANY REMEDIAL ACTIO	N SITE		
Places Of Us D Current Action 12/30/2014 Actio	0 14 0 on	DRILLER 8	B A A	ILED		
12/26/2014 Actio 12/23/2014 Actio 12/22/2014 Actio 12/22/2014	4 415 in Comment: 4 360 in Comment: 4 550 in Comment: 4 855 in Comment:	kc-not in im APP SENT kc DRILLING TNV CHANGE C OLD LEGA NOI RECE	PLICATION REVIEW CO pact zone TO LEGAL FOR REVIEN AUTHORITY ISSUED DF WELL LEGAL DESCF L DESC: D(14.0-12.0) 36 IVED FOR A NEW PROE			

ARIZONA DEPARTMENT OF WATER RESOURCES 3550 North Central Avenue, Second Floor Phoenix, Arizona 85012

THIS AUTHORIZATION SHALL BE IN POSSESSION OF THE DRILLER DURING ALL DRILLING OPERATIONS

WELL REGISTRATION NO: 55-224221

AUTHORIZED DRILLER: B-J DRILLING COMPANY, INC.

LICENSE NO: 25

NOTICE OF INTENTION TO DRILL EXEMPT WELL(S) HAS BEEN FILED WITH THE DEPARTMENT BY:

WELL OWNER: TIMIOUS PRODROMAS ECCLESIASTICAL RETREAT 46558 E PEG LEG RD KEARNEY, AZ, 85137

THE WELL(S) IS/ARE TO BE LOCATED IN THE:

NW 1/4 of the NE 1/4 of the NE 1/4 Section 36 Township 4.0 SOUTH Range 12.0 EAST

NO. OF WELLS IN THIS PROJECT: 1

ASSESSOR'S PARCEL NO: 301-2-001

THIS AUTHORIZATION EXPIRES AT MIDNIGHT ON THE DAY OF December 22, 2015

to Murilla

GROUNDWATER PERMITTING AND WELLS

THE DRILLER MUST FILE A LOG OF THE WELL WITHIN 30 DAYS OF COMPLETION OF DRILLING.

NOTICE! The Authorization to drill this well **DOES NOT constitute or guarantee an approval to use the well** for the purpose of withdrawing groundwater for transportation to an Active Management Area (AMA) pursuant to A.R.S. § 45-552, 45-553, 45-554 or 45-555(A) without official prior approval from the Department.



ARIZONA DEPARTMENT of WATER RESOURCES

3550 North Central Avenue, Second Floor Phoenix, AZ 85012 602-771-8500 azwater.gov

December 29, 2014

TIMIOUS PRODROMAS ECCLESIASTICAL RETREAT 46558 E PEG LEG RD KEARNEY, AZ 85137

Registration No. 55- 224221 File Number: D(4-12) 36 AAB

Dear Well Applicant:



JANICE K. BREWER Governor

MICHAEL J. LACEY Director

Enclosed is a copy of the Notice of Intention to Drill (NOI) a well which you or your driller recently filed with the Department of Water Resources. This letter is to inform you that the Department has approved the NOI and has mailed, or made available for download, a drilling authorization card to your designated well drilling contractor. The driller may not begin drilling until he/she has received the authorization, and must keep it in their possession at the well site during drilling.

Well drilling activities must be completed within one year after the date the NOI was filed with the Department. If drilling is not completed within one year, a new NOI must be filed and authorization from this Department received before proceeding with drilling. If the well cannot be successfully completed as initially intended (dry hole, cave in, lost tools, etc.), the well must be properly abandoned and a Well Abandonment Completion Report must be filed by your driller [as required by A.A.C. R12-15-816(F)].

If you change drillers, you must notify the Department of the new driller's identity on a Request to Change Well Information (form 55-71A). Please ensure that the new driller is licensed by the Department to drill the type of well you require. A new driller may not begin drilling until he/she receives a new drilling authorization card from the Department.

If you find it necessary to change the location of the proposed well(s), you may not proceed with drilling until you file an amended NOI with the Department. An amended drilling authorization card will then be issued to the well drilling contractor, which must be in their possession before drilling begins.

Arizona statute [A.R.S. § 45-600] requires registered well owners to file a Pump Installation Completion Report (form 55-56) with the Department within 30 days after the installation of pumping equipment, if authorized. A blank report is enclosed for your convenience. State statute also requires the driller to file a complete and accurate Well Drillers Report and Well Log (form 55-55) within 30 days after completion of drilling. A blank report form was provided to your driller with the drilling authorization card. You should insist and ensure that all of the required reports are accurately completed and timely filed with the Department.

Please be advised that Arizona statute [A.R.S. § 45-593(C)] requires a registered well owner to notify the Department of a change in ownership of the well and/or information pertaining to the physical characteristics of the well in order to keep this well registration file current and accurate. Any change in well information or a request to change well driller must be filed on a Request to Change Well Information form (form 55-71A) that may be downloaded from the ADWR Internet website at www.azwater.gov.

Sincerely,

Groundwater Permitting and Wells Section

		RE(الطاري	0.044				
Water Managem P O Box 36020	Phoenix, Arizona 85067-602 (602) 771-8690 fax	DE 20 ARIZO CF WA (exc	Drill	ARTMEN Not Deepen, Ion-Exempt	Replac	n Active M	dify a V lanageme	\$150 or \$100 FEE Vell ent Area)
 You <u>must</u> include with your Not Check or money order in the a For a well located within an A For a well <u>not</u> located within a the well will be used solely for inclusion and will bare a. 	amount of the appropriate mining ree. MA or INA, the fee is \$150.00. an AMA or INA, the fee is \$100.00 if r domestic purposes (see page 2 an pump with a maximum capacity of n urte. Otherwise, the fee is \$150.00.	id issui	EIVED			WELL 1 55 -		6AAB ON NUMBER 221
FOTION A COUNTY OP	LOCAL HEALTH AUTHORI	TY APP	ROVAL	(if applicable)	1			
water from the proposed well will	LOCAL HEALTH AUTHORI be used for domestic purposes on a within one year before submission t	parcel of I	artment o	f Water Resource	ces. You n	ble county of nust also atta	r local healt ach a site pl	n autnonity an (pg. 3).
HECK ONE County or Local Health Auti (pursuant to A.R.S. § 45-59 Field Inspection P Site Plan Review (Insufficient Information to M COUNTY OR LOCAL AUTHOR	hority Recommends Approval 96 (G) and (F)) erformed Only Jake a Determination			Official Cou	nty or Lo	ocal Seal	or Stamp	
ELEPHONE NUMBER	DATE	cc	DUNTY	OR LOCAL AL	JTHORIT	Y SIGNATL	JRE	
SECTION 2. REGISTRY IN	FORMATION							
Nell Type	Proposed Action	Lc	ocation	of Well		COUNTY IN	ICDE MELL	S LOCATED:
CHECK ONE	CHECK ONE	WE	ELL LOCA	TION ADDRESS (IF ANY)	Dimal		S LOUATED:
K] Exempt	I Drill New Well			In commences of	SECTION	160 ACRE	40 ACRE	10 ACRE
Pump has a maximum capacity	Deepen					NE	NTE 1/	NN
of not more than 35 gpm and	Replace		4 S	12 E	36	PAW 14	INE 74	ACRES
water is not used for irrigation purposes inside an AMA.) (See instructions.)	Modify If Deepening, Replacing or Modify	ving: BC	оок	SESSOR'S PARC		PARCEL	16	
Non-Exempt	ORIGINAL WELL REGISTRATION NUMB	BER 3	01	02	and the second second			
(Pump has a maximum capacity	55 -	ALC: NOT THE OWNER OF THE OWNER OWNER OF THE OWNER OWN	Statement of the local division in the local	Nater Use (/				Yes No
of more than 35 gpm and the well is located outside an AMA.)	MAXIMUM CAPACITY OF ORIGINAL Gallons Per M	15	the group ame as the	ndwater basin w e place where t	here the wine water wi	ell will be dril Il be used?	lled the	X
(See instructions.) DESIGN PUMP CAPACITY	DISTANCE & DIRECTION FROM ORIGINAL W	the second se	WNSHIP (N/S	RANGE (E/W)	SECTION	160 ACRE	40 ACRE	10 ACRE
<35 Gallons Per Minute			14 S	12 E	36	NW	NE	NE
SECTION 3. OWNER INF	OPMATION							
	ORMATION	L	andow	ner (if differer	nt from We	ell Owner)		
Well Owner			and the second division of the second divisio	OF COMPANY,	GOVERNME	NT AGENCY,	OR INDIVIDI	UAL
FULL NAME OF COMPANY ORGAN	IZATION, OR INDIVIDUAL							
FULL NAME OF COMPANY ORGAN	ZATION, OR INDIVIDUAL	ETREAT	Т					
FULL NAME OF COMPANY, ORGAN TIMIOUS PRODROMAS	IZATION, OR INDIVIDUAL B ECCLESIASTICAL RI	ETREAT						
FULL NAME OF COMPANY, ORGAN TIMIOUS PRODROMAS MAILING ADDRESS 46558 E PEG LEG F	S ECCLESIASTICAL R	ETREAT	T IAILING AI	DRESS				
FULL NAME OF COMPANY, ORGAN TIMIOUS PRODROMAS MAILING ADDRESS 46558 E PEG LEG F CITY / STATE / ZIP CODE	B ECCLESIASTICAL R	ETREAT	T IAILING AI					
FULL NAME OF COMPANY, ORGAN TIMIOUS PRODROMAS MAILING ADDRESS 46558 E PEG LEG F CITY / STATE / ZIP CODE KEARNEY, AZ 8513	8 ECCLESIASTICAL R 2D 7	ETRBAT	T IAILING AI	DDRESS				
FULL NAME OF COMPANY, ORGAN TIMIOUS PRODROMAS MAILING ADDRESS 46558 E PEG LEG F CITY / STATE / ZIP CODE KEARNEY, AZ 8513 CONTACT PERSON NAME AND TIT	8 ECCLESIASTICAL R 2D 7	ETRBAT	T IAILING AI	DRESS				
FULL NAME OF COMPANY, ORGAN TIMIOUS PRODROMAS MAILING ADDRESS 46558 E PEG LEG F CITY / STATE / ZIP CODE KEARNEY, AZ 8513 CONTACT PERSON NAME AND TIT FATHER ANGELO	ECCLESIASTICAL R D 7 LE	ETRBAT	T IAILING AN	DDRESS				
FULL NAME OF COMPANY, ORGAN TIMIOUS PRODROMAS MAILING ADDRESS 46558 E PEG LEG F CITY / STATE / ZIP CODE KEARNEY, AZ 8513 CONTACT PERSON NAME AND TIT FATHER ANGELO TELEPHONE NUMBER	ECCLESIASTICAL RI RD 7 LE FAX	ETRBAT	T IAILING AN	DDRESS		FAX		
FULL NAME OF COMPANY, ORGAN TIMIOUS PRODROMAS MAILING ADDRESS 46558 E PEG LEG F CITY / STATE / ZIP CODE KEARNEY, AZ 8513 CONTACT PERSON NAME AND TIT FATHER ANGELO TELEPHONE NUMBER	ECCLESIASTICAL R D 7 LE	ETRBAT	T IAILING AN	DDRESS				
FULL NAME OF COMPANY, ORGAN TIMIOUS PRODROMAS MAILING ADDRESS 46558 E PEG LEG F CITY / STATE / ZIP CODE KEARNEY, AZ 8513 CONTACT PERSON NAME AND TIT FATHER ANGELO TELEPHONE NUMBER	ECCLESIASTICAL RI RD 7 LE FAX	ETREAT M C C	T IAILING AI CITY / STA CONTACT TELEPHON	DDRESS TE / ZIP CODE PERSON NAME A IE NUMBER				
FULL NAME OF COMPANY, ORGAN TIMIOUS PRODROMAS MAILING ADDRESS 46558 E PEG LEG F CITY / STATE / ZIP CODE KEARNEY, AZ 8513 CONTACT PERSON NAME AND TIT FATHER ANGELO TELEPHONE NUMBER 520-840-0094 SECTION 4. Ouestions	ECCLESIASTICAL RI	ETREAT M C C	T IAILING AI CITY / STA CONTACT TELEPHON	DDRESS				
FULL NAME OF COMPANY, ORGAN TIMIOUS PRODROMAS MAILING ADDRESS 46558 E PEG LEG F CITY / STATE / ZIP CODE KEARNEY, AZ 8513 CONTACT PERSON NAME AND TIT FATHER ANGELO TELEPHONE NUMBER 520-840-0094 SECTION 4. Questions 1. Is the proposed well site with system, sewer disposal area	ECCLESIASTICAL RI D 7 1E FAX 520-868-0015 in 100 feet of a septic tank , landfill, hazardous materials or	ETREAT M C C	T IAILING AN CITY / STA CONTACT TELEPHON No If	DDRESS TE / ZIP CODE PERSON NAME A IE NUMBER	ND TITLE	FAX	2. R12-15-81	18).
FULL NAME OF COMPANY, ORGAN TIMIOUS PRODROMAS MAILING ADDRESS 46558 E PEG LEG F CITY / STATE / ZIP CODE KEARNEY, AZ 8513 CONTACT PERSON NAME AND TIT FATHER ANGELO TELEPHONE NUMBER 520-840-0094 SECTION 4. Questions 1. Is the proposed well site with system, sewer disposal area petroleum storage area or ta	FAX 5 20-868-0015 in 100 feet of a septic tank , landfill, hazardous materials or nk? r identification number	ETREAT M C C T Yes 1	T IAILING AN ITY / STA CONTACT TELEPHON No If X P	DDRESS TE / ZIP CODE PERSON NAME / IE NUMBER Yes: ou must also realler	UND TITLE	FAX iance (A.A.C		
FULL NAME OF COMPANY, ORGAN TIMIOUS PRODROMAS MAILING ADDRESS 46558 E PEG LEG F CITY / STATE / ZIP CODE KEARNEY, AZ 8513 CONTACT PERSON NAME AND TIT FATHER ANGELO TELEPHONE NUMBER 520-840-0094 SECTION 4. Questions 1. Is the proposed well site with system, sewer disposal area petroleum storage area or ta	ECCLESIASTICAL RI FAX 520-868-0015 in 100 feet of a septic tank , landfill, hazardous materials or nk? r identification number L, Lot 35 Well, Smith Well, etc.)? well to be located within an	ETREAT C C T Yes I X	T IAILING AN INTY / STAT CONTACT TELEPHON NO II K Y K Y K Y K Y K	DDRESS TE / ZIP CODE PERSON NAME A E NUMBER Yes: ou must also re-	quest a var quest a var s a replace wells on th al form A.F	FAX iance (A.A.C ment well and le land is not 3.S. § 45-454	d the total n increasing, I(C) & (D).	umber of you must als

DWR 55-40 (REVISED 2/2012) Page 1 of 3

2

1.2	2	
D	.2	
~		

Notice of Intent to Drill,	Deepen, Replace or Modify a	Well	WELL REGISTRATION NUMBER		
SECTION 5. DRILLING AUTHORIZATION		SECTION 6. WATER / SITE INFORMATION			
Drilling Firm		Principal Use of Water	Other Uses of Water		
BJ DRILLING CO.	, INC.	CHECKONE Irrigation	CHECK ALL THAT APRLY		
DWR LICENSE NUMBER	ROC LICENSE NUMBER	Commercial	Commercial		
TELEPHONE NUMBER	FAX 520-623-1010	Ki Domestic	Domestic Municipal		
MALING ADDRESS PO BOX 815 CITY / STATE / 2/P CODE BENSON, AZ 85602 DATE CONSTRUCTION IS SCHEDULED TO BEGIN		🔲 Industrial	Industrial		
		Stock	X Stock		
FEBRUARY, 2015		Other" (please specify):	Other" (please specify):		

NOTE: If this is a Notice of Intent to construct a new well that will be used for the purpose of withdrawing groundwater for transportation to an Active Management Area (AMA) pursuant to A.R.S. § 45-552, 45-553, 45-554 or 45-555(A), the authorization to drill the well issued in association with this Notice shall not be considered the approval to transport groundwater to an AMA. (see instructions.)

• :	Barehol	e	-						· Casing	-				-		
	FACE	1-10-10-1		DEPTN FROM SURFACE		-	NAT	ERM	LTYPE (T)	-	PE	F	RAT	IONT	YPE(T)	
FROM (reet)	70 (faint)	BOREHOLE DIAMETER (Inches)	FROM (feet)	TO (feet)	OUTER DIAMETER (Inches)	STEEL	PVG	A88	IF OTHER TYPE, DESCRIBE	BLANK OR NONE	WIRE WRAP	SHUTTER SCREEN	BALLS KNIFE	SLOTTED .	IF OTHER TYPE DESCRIBE	GROUTING MATERIAL
1	20	11	+1	20	1	Xe	:			X						Coment
21	600	7	20	600	5	ľ	X		•	X					Sec. 1	
600	B00	5	600	800	5		X		1 2 4 4 	1		_		X		
						1	-	-		1.	L	-	L			
	[-	-	-		+	-	-	-	-		
		·				-	-			+	-	-	-	-		
					1		-	-		+-	1	1	1.	-	· · · ·	

* ADWR well construction standards require a surface seal consisting of a minimum of 20 feet of stael cesing. Cement grout must be used to fill the annular space between the surface cesing and the borehole. (A.A.C. R12-15-8:11(B))

The Department's issuance of an authorization to drill a well is not a determination of whither witter withdrawn from the well is legally stofact woter or growthwater. The legal nature of the water withdrawn from the well-may be the subject of court action in the fature as part of a determination of surface water rights in your area. If there are court proceedings that could affect your well, you will be notified and be given the opportunity to participate. If you have questions regarding the legal nature of the water to be withdrawn from your proposed well, please consult with an experienced civil engineer, hydrologin or water rights attorney.

For the preposes of determining appropriate fees outside AMAs or INAs, "domestic purposes" is defined as "sees related to the supply, service and activities of households and private residences and includes the application of water to less than 2 acres of land to produce plants or parts of plants for sale or human consumption, or for use as feed for livestock, range livestock or pository, as such terms are defined in A.R.S. § 3-1201."

SECTION 8. OPTIONAL BY PROPERTY OWNER AND WELL OWNER ONLY	
By checking this box; I hereby provide ADWR parmission to anter the property for the purpose	of taking water level
measurements at this well. (See instructions.)	
ECTION 9. WELL OWNER AND PROPERTY OWNER SIGNATURE	
state that this notice is filed in compliance with A.R.S. § 45-596 and is complete and correct to the be	st of my knowledge and belief.
YPE OF PRINT NAME AND TITLE	
JONATURE OF WELL OWNER	DAYS 12/17/14
IGNATURE OF LANDOWNER, IF APPLICABLE (SHE INSTRUCTIONS)	DATE

Notice of Intent to Drill, Deepen, Replace or Modify a Well



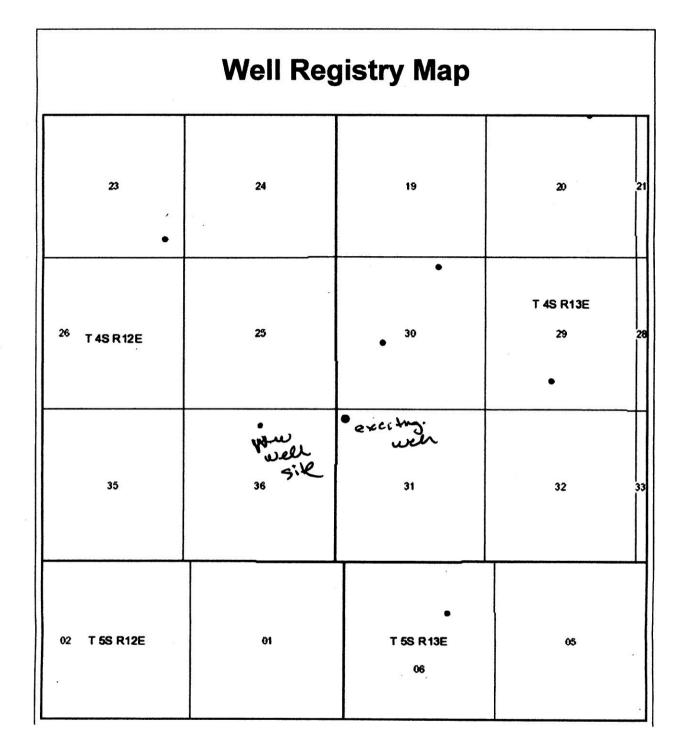
CHECK ONE: A FILING MANUALLY

FILING ELECTRONICALLY	*DRILLER'S E-MAIL ADDRESS:	1 COL	INTY APPROVAL CODE
*COUNTY OR LOCAL HEALTH AUTHOR	RITY APPROVAL CODE	the second se	
*COUNTY OR LOCAL HEALTH AUTOM If applicant is filing this NOI electronically via the Al approval by providing a County Approval Code.	DWR website and County approval is required, per		
WELL SITE PLAN			
NAME OF WELL OWNER	COUNTY ASSESSOR'S PA BOOK		PARCEL

- If this well will be a domestic well on 5 acres or less, please draw the following: (1) the boundaries of your property; (2) the proposed well location; (3) the locations of all septic tank systems and sewer systems on the property or within 100 feet of the well location, even if on neighboring properties; and (4) any permanent structures on the property that may aid in locating the well. If the parcel is vacant land or lacks a septic tank or sewer system, please indicate this.
- Indicate the distance between the proposed well location and any septic tank system or sewer system.

	W
	1" = ft
INTY OR LOCAL AUTHORITY NAME AND TITLE	Official County or Local Seal or Stamp
JNTY OR LOCAL AUTHORITY SIGNATURE	





httne // disush anuater nov/Wall Peristry / Drint Dage any

55-224221

0/11/2014

۰.

Q

55-224221

Forms		
Administr		
Divisions		
News		
FAQs		
Glossary		
About Us		
Contact U	ls / Locat	ions
Improven Rights (IP		Possessory

.

Menu

Prop 117

Senior Freeze

Change of Address Exemptions

Can't find something? Tell us!

Frequent Questions

- General Questions
- Appraisal
- Business Personal Property
- Maps/Splits
- Tax Area Code

Parcel Search* Start a New Search open 🕀 3 Search Results (2 Entries) Parcel Details (301-02-0010) open 4 0 Previous year valuations are subject to change as prescribed in the Arizona Revised Statutes. All changes in value may not be reflected in this data. For updated/correct figures, please refer to the Treasurer's Office website. S Link to This Parcel Print View Parcel Number 301-02-0010 shows the following information for Tax Year: 2015 Vitax Year Chart 301-02-0010 (Taxing TIMIOS PRODROMOS **Primary Owner: Parcel Number:** Information CCLESIASTICAL RETREAT Range: 12E Name 2: Section: 25 Township: 04S Not Available Atlas Number: 044-25 In C/O: Map: Property Description: (What is this?) **Tax Bill Mailing Address** 34522 N SCOTTSDALE RD STE Address: PAT MNG PROP SUR #2395 CACTUS; SUMMIT 505 WELLS; ADDIE; SUNLIGHT NONE SUCH EUREKA City: SCOTTSDALE #4; VANITY FAIR; HECTOR 160.00 AC AZ State: 85266 Zip Code: Property Address (Location): Date of Sale: 8/29/2008 Sale Amount: \$2,300,000.00 46558 E PEG LEG RD KEARNY AZ 85137 Document(s): 2009-091915 VIEW MAP 2008-082672 2008-082671 Property Address refers to a geographical location: it may not match the mailing address city or zip code 2005-029124 1999-058492 Subdivision: Phase: Block: Lot: Unit: Slide: Cabinet: Imp: 1.00 Item: Mobile Home Yard Improvements Grnd Fir Perim: 1 Const year: 1997 Stories: Single Family Residential Imp: 2.00 Item: Grnd Fir Perim: 465 Const year: 1999 4403 Total Sq. Ft.: Stories: Residential Yard Improvements Imp: 3.00 Item: **Const year:** 1999 Grnd Flr Perim: 1 Total Sq. Ft.: Stories: 1 ----! "-1 1 0 00 2 > 2020

Size Indicator:	Acres					
Tax Area Code:	0300 (Rates current as of 2013)					
Use Code:	9270					
Land Legal Class:	02RL - Vacant Land / Non-Profit Imp					
Impr. Legal Class:	03I - Owner Occupied Residential					
Full Cash Value (FCV):	\$379,551.00					
Limited Value (LPV):	\$379,551.00					
Real Property Ratio:						
Assessed FCV:	\$41,680.00					
Assessed LPV:	sessed LPV: \$41,680.00					

*The data presented on this website is deemed reliable but not guaranteed. This information should be used for informational use only and does not constitute a legal document for the description of these properties. The Pinal County Assessor's Office disclaims any responsibility or liability for any direct or indirect damages resulting from the use of this data.



Pinal County Government 31 N. Pinal Street Florence, AZ 85132 520.509.3555 (Local) 888.431.1311 (Toil Free)



Arizona Department of Water Resources

3550 N Central Ave. Phoenix A7 85012

Cus	tomer:			FIR		03012				
P.O.	DRILLING BOX 815 ISON, AZ 8	COMPANY, 85602	INC.				Receipt #: Office: Receipt Date: Sale Type: Cashier:		N OFFICE 2/2014	
Item No.	Index	AOBJ	Descriptio	n		Ref ID		Qty	Unit Price	Ext Price
108	15245	4439-06	NOTICE OF INTEN	T TO DRILL	WELL	224221	an olympication extension in contract	1	150.00	150.00
		S 6					REC	CEIPT	TOTAL:	150.00
Paymen	t type: Cl	HECK	r							
Amount	t Paid: \$1	50.00		Check #	6665	56				
Paymen	t Received	Date: 12/22	2/2014		2					

Notes:

05-3391		
Crowder	, T.J.	

DEPARTMENT OF WATER RESOURCES

99 EAST VIRGINIA AVENUE Phoenix, arizona 85004

REGISTRATION OF EXISTING WELLS

READ INSTRUCTIONS ON BACK OF THIS FORM BEFORE COMPLETING PRINT OR TYPE – FILE IN DUPLICATE

FOR OFFICE USE ONLY REGISTRATION FEE (CHECK ONE) EXEMPT WELL (NO CHARGE) Ima NON-EXEMPT WELL - \$10.00 Ima 1. Name of Registrant:
REGISTRATION FEE (CHECK ONE) EXEMPT WELL (NO CHARGE) NON-EXEMPT WELL - \$10.00 I. Name of Registrant:
EXEMPT WELL (NO CHARGE) Ima NON-EXEMPT WELL - \$10.00 Ima 1. Name of Registrant: Ima Ima Ima 1. Name of Registrant: Ima Ima Ima 1. Name of Registrant: Ima Ima Ima
NON-EXEMPT WELL - \$10.00 Image: Control Number Image: Control Number Image: Control Number 1. Name of Registrant:
1. Name of Registrant:
THE STATE OF ARIZONA - STATE LAND DEPARTMENT 1624 W ADAMS PHOENIX ARIZONA 85007 (Address) (City) (State) (Zip) 2. File and/or Control Number under previous groundwater law:
THE STATE OF ARIZONA - STATE LAND DEPARTMENT 1624 W ADAMS PHOENIX ARIZONA 85007 (Address) (City) (State) (Zip) 2. File and/or Control Number under previous groundwater law:
1624 W ADAMS PHOENIX ARIZONA 85007 (Zip) (Address) (City) (State) (Zip) 2. File and/or Control Number under previous groundwater law:
35- (File Number) • 3. a. The well is located within theNE½_SE¼_SW¼, Section29 of Township4SRange13EG & SRB & M, in County ofPina1 b. If in a subdivision: Name of subdivision Lot No, Address 4. The principal use(s) of water (Examples: irrigation - stockwater - domestic - municipal - industr
35- (File Number) • 3. a. The well is located within the <u>NE ½ SE ¼ SW ¼</u> , Section <u>29</u> of Township <u>48</u> Range <u>13E</u> G & SRB & M, in County of <u>Pina1</u> . b. If in a subdivision: Name of subdivision <u>Lot No</u> , Address 4. The principal use(s) of water (Examples: irrigation - stockwater - domestic - municipal - industr
 3. a. The well is located within the <u>NE ¼ SE ¼ SW ¼</u>, Section <u>29</u> of Township <u>4S</u> <u>Range 13E</u> <u>G & SRB & M</u>, in County of <u>Pina1</u>. b. If in a subdivision: Name of subdivision <u>Lot No.</u>, Address 4. The principal use(s) of water (Examples: irrigation - stockwater - domestic - municipal - industr
of Township 4S Range 13E G & SRB & M, in County of Pina1 b. If in a subdivision: Name of subdivision
County ofPinal b. If in a subdivision: Name of subdivision Lot No, Address 4. The principal use(s) of water (Examples: irrigation - stockwater - domestic - municipal - industr
 b. If in a subdivision: Name of subdivision
Lot No, Address 4. The principal use(s) of water (Examples: irrigation - stockwater - domestic - municipal - industr
4. The principal use(s) of water (Examples: irrigation - stockwater - domestic - municipal - industr
5. If for irrigation use, number of acres irrigated from well
5. If for irrigation use, number of acres irrigated from well
5. It for irrigation use, number of acres irrigated from well
6. Owner of land on which well is located. If same as Item 1, check this box $oldsymbol{\mathbb{X}}$
NOT APPLICABLE (Address) (City) (State) (Zip)
7. Well data (If data not available, write N/A)
a. Depth of Well N/A
b. Diameter of casing8 inches
c. Depth of casing26feet
d. Type of casing Steel
e. Maximum pump capacity <u>N/A</u> gallons per minute.
f. Depth to water26feet below land surface.
g. Date well completed <u>N/A</u> (Month) (Day) (Year)
8. The place(s) of use of water. If same as Item 3, check this box \Box .
¼¼, Section Township Range
¼¼ , Section Township Range
Attach additional sheet if necessary.
9. DATE June 14, 1982 SIGNATURE OF REGISTRANT STATE LAND COMMISSIONER

INSTRUCTIONS FOR COMPLETING REGISTRATION FORM

General Instructions

- A person who owns an "Existing Well" shall register the well, pursuant to A.R.S. 45-593, by filing this form in <u>duplicate</u> with the Department of Water Resources not later than midnight June 14, 1982. The form must be completed and signed. Failure to do so will constitute a violation of A.R.S. 45-593, and may subject the well owner to injunction and/or civil penalties, pursuant to A.R.S. Title 45, Article 12.
- 2. An "Existing Well" means, (1) a well which was drilled on or before June 12, 1980 and which is not abandoned or sealed, or (2) a well which was not completed on or before June 12, 1980, but for which a Notice of Intention to Drill was on file with the Arizona Water Commission on or before June 12, 1980.
- 3. No registration fee is required for Exempt Wells. A \$10.00 registration fee must accompany registration forms for all Non-Exempt Wells.
- 4. An "Exempt Well" means a well having a pump with a maximum capacity of not more than 35 gallons per minute which is used to withdraw groundwater. An Exempt Well may include the non-commercial irrigation of not more than 1 acre of land.
- 5. A "Non-Exempt Well" means a well that is not an "Exempt Well".

INSTRUCTIONS FOR REGISTRATION QUESTIONS

- The Registrant must be the owner of the well and may be an individual, public or private corporation, company, partnership, firm, association, society, estate, trust, any other private organization or enterprise, the United States, any state, territory or country or a governmental entity, political subdivision or municipal corporation organized under or subject to the constitution and laws of this State.
- If you own an existing irrigation well drilled at any time, or any other type of well drilled on or after June 20, 1968, you should have an assigned control and/or file number. Write these numbers in item 2. If you do not know the number, please explain the reason on the form or on an attached sheet.
- 3. a. Fill in the Section, Township and Range in all cases if it is available.
 - b. If the well is in a subdivision and you have this information, give the subdivision name, Lot Number, and Address.
- 4. Show all purposes for which the water is used.
- 5. If the well is used for irrigation, give the number of acres irrigated in 1980 from the well.
- 6. If the owner of the land is an individual, give the last name, first name, middle initial. If the owner of the land is a corporation, partnership, firm, etc., fill in the appropriate title.
- 7. Complete the section on Well Data with the most accurate information available to you. If the data is not available, write N/A in the blanks.
- 8. Give the legal description of the place of use of the water. If place of use is in a subdivision and legal description is not available, give the subdivision name, Lot Number and/or address on the blank line.
- 9. The person in whose name a well is registered shall notify the Department of any change in ownership and shall keep all information on the registration record current and accurate. A form entitled "Change of Well Information/Ownership" is available for this purpose. A blank form will be furnished with the returned duplicate copy of the registration form.

3 /4

	ARIZONA DEPARTMENT OF WATER RESOURCES Records Management Section P.O. Box 458, Phoenix, Arizona 85001-0458 (602) 771-8527 * (800) 352-8488 www.water.az.gov	Well Abandonment Completion Report						
Th ab	view instructions prior to completing form e drilling firm or single well licensee must file this report andonment (A.R.S. § 45-594, A.A.C. R12-15-816)	AT within 30 days of completion of	FILE NUMBER D(4-13) 30 ABA WELL REGISTRATION NUMBER 55- 615338					
	SECTION 1. ABANDONMENT AUTHORIZATION	hormation Management						
	Drilling Firm							
To:	HIGH DESERT DRILLING & PUMP, LLC	DWR LICENSE NUMBER						
Mai	ADDRESS HC01 BOX 3357	TELEPHONE NUMBER						
	CITY/STATE /2/P ORACLE, AZ 85623	Fax						

SECTION	2. RE	GISTRY INF	ORMAT	ION	······						
Well Ow	ner Inf	ormation									
FULL NAME OF	F COMPAN	Y, ORGANIZATION	OR INDIVIDUA	NL.		CONTACT PERSON NAME AND TITLE					
AZ STATE	LAND	DEPT,									
MA/LING ADD	RESS					TELEPHORE NUMBER					
PHOENIX,	AZ 85	007				-					
Location	of Wa	1									
WELL LOCATIO	ON ADDRE	SS (IF ANY)				LATITUDE			LONGITUDE		
					-	0		-N	0	· ·	·w
						Degrees	Minutes	Seconds	Degrees	Micutes	Seconds
TOWNSHIP (N/S)	RANGE (B	W) SECTION	160 ACRE	40 AORE	10 ACRE	LAND SURFAC	E ELEVATION AT	WELL			
45	136	30	AIC	444	ANC .		<u> </u>		Feet	Above Sea L	evel
	1.50	- ~	NE _{1/4}	MW 1/4	₩£ 1/4	METHOD OF LA	TITUDE / LONG	TUDE (CHECK O	NE;	GPS: Ha	nd-Heid
COUNTY ASSES	SOR'S PA	ROEL ID NUMBER				USGS OL	гад Мар	Conventional S	urvey	GPS: Su	rvey-Grade
воок	i	MAP		PARCEL		*IF GPS WAS L	ISED, GEOGRAPI	HC COORDINAT	E DATUM (CHEC	K ONE)	
	0	0				NAD-83	Other (p	lease specify):			

SECTION 3.			
Questions	Yes	No	Explanation :
 To your knowledge, is there any information that exists which indicates that the water in this well has been, may be or is contaminated ? 		X	IF YES, EXPLAIN (ATTACH ADDITIONAL PAGE IF NECESSARY)
 Is there another well name or identification number associated with this well? (e.g., MW-1, PZ-4, Lot 29 Well, Smith Well, etc.) 		×	IF YES, PLEASE STATE
 Prior to abandonment, did the well have 20' of surface casing AND 20' of grout in the annular space surrounding the casing ? 		X	If No, was the top 20' of casing removed prior to setting the cement plug ? Yes X No
4. Was the well backfilled above the cement plug ?		Х	
5. Was the well casing video logged ?		Х	
6. Why was the well abandoned? Old CASING	colle	q se	, well want dry

BWR 55-58 (REViSED 03/07/08) Page 1 of 2

4

Well	Abandonment	Completion	Report
------	-------------	------------	--------

WELL REGISTRATION NUMBER

SECTIO	N 4. ORIO	10	AI	W	11	00	NC	TDI	ATI/	AN DEC	ICH.		ah -	delition		ne ''		o d					
	ng Boreh	_		**6			113	TKU	011	Exis					na⊧pa (toti	·	_			поч	viedo		·
	FROM	T				DEP	тн	FROM		1	_				E (T		_		-		-	TYPE (T)	
	FACE		REH				URF.								DTHER		NON	٩.	CREEN	FE			
FROM (feet)	TO (feet)	DI	MET	ER		ROM (feet)		TC (fee		DIAMETEI (inches)	STEEL	PVC	ABS	Т	YPE, SCRIB		BLANK OR NONE	WIRE WRAP	SHUTTER SCREEN	MILLS KNIFE	SLUTTED	IF OTHER TYPE, DESCRIBE	IF ANY (Inches)
0	70		B			0	-+	ъ		65/B	X							-					
								of ca		g: iar Mate		bod	to th	e bes	Fair t of yo		_		200	r			
DEPTH	FROM	Γ								MATERI					,.			1009	Ť			FILTER	PACK
SURI	FACE		Ι	۲,	NITE THE	BEN	ITON	ITE											T				
FROM (feet)	TO (feet)	NONE	CONCRETE	NEAT CEMENT	CEMENT-BENTONITE GROUT	GROUT	CHIPS	PELLETS		IF OT H	ER TYI		ANN SCRIE		MATE	RIA	L.			SAND	GRAVEL		ŝize
0	ъ			1					U	inkno	w	<u>ر</u>											· · · · · · · · · · · · · · · · · · ·
	I 5. ACT U WR's Well A									DESIG	N (ati	ach a EPTH	iddit I TO	WATE	cage i R Belov					DA	TE A	BANDONMEN	
	Casi	ng	Tre	atm	ient		-		T		<u></u>	·····	,		Seall					ite	ial		
DEPTH	FROM				1EN		YP	E (T)	DEPTH	FRO		Τ		TERI						T		1
SURF	ACE	E	CRAPE	H	OVA marks)	IF (DESC	r Typ Ribe	€		FACE							H SC VTON	, UDS	s É		MIXING RATIO	VOLUME
FROM (feet)	TO (heet)	SOMAR JET	BRUSH OR SCRAPE	MILLS KNIFE	CASING REMOVAL (explaint in Remarks)	IF C PE SPAC OF PI THAT	CASI RFO DESC DESC DESC DESC ERFC	NG WA RATED RIBE AND S DRATIC RE ADD	UZE	FROM (feet)	1	Ю 18t }	NEAT CEMENT	CONCRETE	CEMENT-BENTONITE GROUT	GROUT	GROUT	CHIPS	PELLETS	SAND		by (check ane) Weight Voiume	OF MATERIAL USED (cubic feet)
0	30					V	ъ	R		0	2	>	K	'						1			11 - F43
20	70					h	pr	R		20	זר	>	Ţ						X		L		1550 165
				_									╀							-	╀		
ECK ONE	bandonm		_				Vell /	bando					Er	npla Check	Cem	ent	M	ethe	od (l of (Sea	ling or Fill	Material
Alterna	ird Me thoo ative 1 ative 2	ן י ר] Va	arian	/e 4: ca Op ve 5		Ľ] c)ther (plea	se spec	Hfy)		ם ב	ravity ressu	rə (3				
Alterna		L.,	┙╓╴	-		ce Op		4						_ 1i	remie	Pu	mр	eđ					

I state that this notice is filed in compliance with A.R.S. § 45-594 and A.A.C. R12-1	5-916 and is complete and correct to the best of my knowledge and belief	
TYPE OR PRINT NAME AND TITLE		÷
	SIGNATURE OF QUALIFYING PARTY DATE	
	mu + me	

OWR 55-58 (REVISED 03/07/06) Page 2 of 2

L

ARIZONA DEPARTMENT OF WATER RESOURCES WATER MANAGEMENT SUPPORT SECTION 35500 M. Central Avenue 5000 M. Central Avenue 3000 M. Central Avenue MBANDON WELL REGISTRATION NO: 55-61533 AUTHORIZED BRILLER: HIGH DESERT DRILLING & PUMP, LLC UCE OF INTENTION NO: 55-61533 AUTHORIZED BRILLER: HIGH DESERT DRILLING & PUMP, LLC UCE OF INTENTION TO ABANDON AN EXEMPT WELL(S) HAS BEEN FLED WITH THE DEPARTMENT BY: WELL OWNER: AS STATE LAND DEPT, 1616 W ADAMS PHOENX, AZ 86007 THE WELL OWNER: AS STATE LAND DEPT, 1616 W ADAMS PHOENX, AZ 86007 THE WELL OWNER: AS STATE LAND DEPT, 1616 W ADAMS PHOENX, AZ 86007 THE WELL OWNER: AS STATE LAND DEPT, 1616 W ADAMS PHOENX, AZ 86007 THE WELL OWNER: AS STATE LAND DEPT, 1616 W ADAMS PHOENX, AZ 86007 THE WELL OWNER: AS STATE LAND DEPT, 1616 W ADAMS PHOENX, AZ 86007 THE WELL OWNER: AS STATE LAND DEPT, 1616 W ADAMS PHOENX, AZ 86007 THE WELL OWNER: AS STATE LAND DEPT, 1616 W ADAMS PHOENX, AZ 86007 THE WELL OWNER: AS STATE LAND DEPT, 1616 W ADAMS PHOENX, AZ 86007 THE WELL OWNER: AS STATE LAND DEPT, 1616 W ADAMS PHOENX, AZ 86007 THE WELLS IN THIS PROLECT: 1 THE AUTHORIZED IN THE RE ''S SECTION 30 TOWNSHIP 4 SOUTH RANGE 13 EAS NO. OF WELLS IN THIS PROLECT: 1 THS AUTHORIZED IN THE 20TH ON THE 20TH DAY OF MARCH, 2007 WATER MUST FILE A WELL ABANDONMENT COMPLETION REPORT WITHIN 30 DAYS OF ABANDONMENT

ARIZONA DEPARTMENT OF WATER RESOURCES

3550 N. Central Avenue, Phoenix, Arizona 85012 Telephone (602) 771-8500 Fax (602) 771-8691

May 01, 2006



Janet Napolitano Governor

Herbert R. Guenther Director

AZ STATE LAND DEPT, 1616 W ADAMS PHOENIX, AZ 85007

Registration No. 55-615338 File No. D(4-13) 30 ABA

Dear Applicant:

Enclosed is a copy of the Notice of Intent (NOI) to Abandon a Well. This NOI, which was recently filed with this Department is being returned to you as evidence of your compliance with ARS § 45-594; R12-15-816. The enclosed Well Owners Notification of Abandonment is to be submitted when the well has been properly abandoned. The well abandonment card and Abandonment Completion Report forms have been sent to your driller. He may not begin abandonment until he has received the well abandonment card. If you change drillers, you must supply this Department with the new driller's identity. Well abandonments shall be performed only by alicensed well drilling contractor or single well licensee.

ARS §45-594; R12-15-816(K) requires the registered well owner to submit a Well Owners Notification of Abandonment form within thirty (30) days after the abandonment of the well. It also requires the driller to furnish this Department a complete and accurate Well Abandonment Report within thirty (30) days after completion of abandonment. You should insist, and ensure, that both of these are done.

Sincerely,

famy Hancock

Tiffany Hancock NOI Unit Water Management Support Section

Enclosures

Arizona Department of Water Resources Groundwater Management Support Section P.O. Box 458 • Phoenix, Arizona 85001-0458 (602) 417-2470 • (800) 352-8488 www.water.az.gov	Notice of Intent to NO FEE Abandon a Well
 Review instructions and the Well Abandonment Handbook prior to completing form with black or blue ink. You <u>must</u> include with your Notice: Well construction diagram showing all existing well construction features listed in Section 5 and the proposed abandonment specifications listed in Section 6. ** PLEASE PRINT CLEARLY ** 	$\begin{array}{c ccccccccccccccccccccccccccccccccccc$
SECTION 1. REGISTRY INFORMATION	Location of Well
Well Type	WELL LOCATION ADDRESS (IF ANY)
Domestic Monitor / Piezometer Mail Stock Geotechnical Irrigation Mineral Exploration Municipal Other (please specify):	TOWNSHIP IN/STRANGE (E/W) SECTION 150 ACRE 10 ACRE 10 ACRE 4 5 13 E 30 ME 1/4 NW 1/4 NE 1/4 LATITUDE LATITUDE Degrees Minutes Seconds Degrees Minutes Seconds COUNTY ASSESSOR'S PARCEL ID NUMBER
ORIGINAL WELL OWNER (IF KNOWN) ASLP	BOOK MAP PARCEL
ORIGINAL WELL DRILLING FIRM (IF KNOWN) DRILL DATE (IF KNOWN)	PINA
SECTION 2. OWNER INFORMATION	
Well Owner	Landowner (if different from Well Owner)
FULL NAME OF COMPANY ORGANIZATION, OR INDIVIDUAL	FULL NAME OF COMPANY, GOVERNMENT AGENCY, OR INDIVIDUAL
1616 W. Adams	MAILING ADDRESS
CITY/STATE/ZIPCODE Phoenix Az 85007	CITY/STATE721P CODE MAR 3 U 711
CONTACT PERSON NAME AND TITLE	
TELEPHONE NUMBER FAX	TELEPHONE NUMBER
SECTION 3. ABANDONMENT AUTHORIZATION	

SECTION 3. ABANDONME	NT AUTHORIZATION			
Drilling Firm		Consultant (if applicable	*)	
	Inlling though the	CONSULTING FIRM	······································	
DWA LICENSE NOMBER	A-4 C-53	CONTACT PERSON NAME		
12120 896 2750	For Squise	TELEPHONE NUMBER	FAX	
		E-MAIL ADDRESS		


SECTION 4.			
Questions	Yes	No	If Yes:
 To your knowledge, is there any information that exists which indicates that the water in this well has been, may be, or is contaminated? 		X	EXPLAIN (ATTACH ADDITIONAL PAGE IF NECESSARY)
Is there another well name or identification number associated with this well?		X	PLEASE STATE
3. Was the well casing video logged?		X	
4. Why is the well being abandoned?	ц	x11	has gone day

1

DWR 55-38 (REVISED 12/19/03) Page 1 of 2

Notice of Intent to Abandon a Well

Provide a well construction diagram showing all existing well construction features listed in Section 5 and the proposed abandonment specifications listed in Section 6.



SECTIO	N 5. ORI	GINAL WE	LL CONS	TRUCTIO	N DESIGN	(att	ach	ad	ditional page i	ne	ede	d)				
	sting Bor	ehole			Existi				(to the best o	y y						
	FACE			FACE			MAT	ΈRΙ,	ALTYPE(T)		PE	1	r –	ION .	TYPE (I)	
FROM (feet)	TO (feet)	BOREHOLE DIAMETER (Inches)	FROM (feet)	TO (feet)	OUTER DIAMETER (Inches)	STEEL	PVC	ABS	IF OTHER TYPE, DESCRIBE	BLANK OR NONE	WIRE WRAP	SHUTTER SCREEN	MILLS KNIFE	SLOTTED	IF OTHER TYPE, DESCRIBE	SLOT SIZE IF ANY (inches)
0	70	8	0	סר	678	X	3									

Condition of casing: Good Fair X Poor

				-	E	xisti	ing I		utar Material (to the best of your knowledge)			
DEPTH									ANNULAR MATERIAL TYPE (T)			LTER PACK
SURI			ETE	NT OR ROUT	T	BE	NTON	<u> </u>			Ŧ	
FROM (fest)	TO (feet)	NONE	CONCRE	NEAT CEME CEMENT G	CEMENT-BEN GROU	GROUT	CHIPS	PELLETS	IF OTHER TYPE OF ANNULAR MATERIAL, DESCRIBE	SAND	GRAVEL	SIZE
0	70								uyknown			
				ļ								

SECTION 6. PROPOSED WELL ABANDONMENT DESIGN (attach additional page if needed) DATE ABANDONNENT is TO BEGIN Refer to ADWR's Well Abandonment Handbook for additional information. DATE ABANDONNENT is TO BEGIN

Ca	ISING			пеп					<u> </u>	ealin	ng o	r Fil	I M	ater	tal			
			TREA	THEN	IT TYPE (T)					M/	ATER	AL TY]	1
FACE		W		- 3	IF OTHER TYPE, DESCRIBE	SUR	FACE				Щ	ш.						-
TO (feet)	SONAR JET	BRUSH OR SCRAI	MILLS KNIFE	SING Datin	DESCRIBE SPACING AND SIZE	FROM (feet)	TO (feet)	NEAT CEMENT	CONCRETE	SAND-CEMENT GROUT	CEMENT-BENTONI GROUT	SAND-BENTONITI GROUT	GROUT	CHIPS	PELLETS	SAND	MIXING RATIO by (check one) Weight Volume	ESTIMATED VOLUME OF MATERIAL (cubic (est)
20					noue	0	20	X								<u> </u>		943
0			ļ.,,,,		none	20	70								Χ			1630 lbs
ed Aband	onm	ent	Me	thoc	(See Well Abandon	ment Handl	ook)	Em	pla	cem	ent	Meti	hod	of	Seal	ing	ot Fill Ma	iterial
ndard Meti rnative 1 mative 2	hođ		⊐ Va Alt ⊒ Va	urianc Cerna Irianc	e Option * tive 5: e Option 1* * re	quires a lett	er		Gra Prei Trei	vity ssure nie	Pum	ped	-					
	TO (feet) 20 20 20 20 20 20	tFROM tFACE to (feet) tar average to the the the the the the the the the the	TO (Teet) TO (Teet) TO (Teet) TO Contraction TO TO TO Contraction TO TO TO TO TO TO TO TO TO TO	TROM IFACE TREA I TO ((feet) I TO ((feet) I VINOS NO HSDNW I 20 I PO I 20 I 100 I 20 I 100 I 20 I 20 I 20 I 20 I 20 I 100 I 20 I 20	TO (feet) TREATMEN BUILD INVIGE TO (feet) Image: State	TO (feet) III V V V V V V V V V V V V V V V V V V	TO TREATMENT TYPE (T) TO Image: Stress of the stress of t	TO TO <th< td=""><td>H FROM BFACE TREATMENT TYPE (T) U U U IF OTHER TYPE, DESCRIBE DEPTH FROM SURFACE TO (reet) U U U IF OTHER TYPE, DESCRIBE DEPTH FROM SURFACE TO (reet) U U U IF CASING IS TO BE PERFORATED, DESCRIBE FROM (feet) TO (feet) 20 IF OTHER TYPE, U DESCRIBE FROM (feet) TO (feet) IF CASING IS TO BE PERFORATED, DESCRIBE FROM (feet) TO (feet) TO U 20 IF OTHER TYPE, U DESCRIBE FROM (feet) TO U IF CASING IS TO BE PERFORATIONS TO BE ADDED FROM (feet) TO U IF U 20 IF OTHER TYPE, U DESCRIBE FROM (feet) TO U IF U IF U 20 IF OTHER TYPE, U IF CASING IS TO BE PERFORATED, IF CASING IS TO BE PE</td><td>H FROM BFACE TREATMENT TYPE (T) BEACH TO (fset) DEPTH FROM SURFACE TO (fset) U U U U U U U U U U U U U U U U U U U</td><td>H FROM BFACE TREATMENT TYPE (T) DEPTH FROM SURFACE Multiple TO (reet) U S U S U S IF OTHER TYPE, DESCRIBE OR DEPTH FROM SURFACE U S U S<td>H FROM BFACE TREATMENT TYPE (T) IF OTHER TYPE, DESCRIBE DEPTH FROM SURFACE MATER TO (fset) III SURFACE IIII IIII SURFACE IIIIIIIIIIIIIIIIIIIIIIIIIIIIIIIIIIII</td><td>H FROM BFACE TREATMENT TYPE (I) DEPTH FROM SURFACE MATERIAL TYPE (I) IF CASE IF OTHER TYPE, DESCRIBE DEPTH FROM SURFACE IIIIIIIIIIIIIIIIIIIIIIIIIIIIIIIIIIII</td><td>H FROM BFACE TREATMENT TYPE (T) BFACE DEPTH FROM SURFACE MATERIAL TYPE (MATERIAL TYPE (SURFACE TO (reet) III VA VA VA VA VA VA VA VA VA VA VA VA VA</td><td>H FROM BFACE TREATMENT TYPE (T) DEPTH FROM SURFACE MATERIAL TYPE (T) TO (fset) H V V V V V V V V V V V V V V V V V V V</td><td>H FROM BFACE TREATMENT TYPE (T) DEPTH FROM SURFACE MATERIAL TYPE (T) TO (feet) III OUNDATERIAL TYPE (T) IF OTHER TYPE, DESCRIBE DEPTH FROM SURFACE III OUNDATERIAL TYPE (T) TO (feet) III OUNDATERIAL TYPE (T) IF OTHER TYPE, DESCRIBE DEPTH FROM SURFACE III OUNDATERIAL TYPE (T) TO (feet) III OUNDATERIAL TYPE (T) III OUNDATERIAL TYPE (T) IIII OUNDATERIAL TYPE (T) TO (feet) IIII OUNDATERIAL TYPE (T) IIIII OUNDATERIAL TYPE (T) IIIIIIIIIIIIIIIIIIIIIIIIIIIIIIIIIIII</td><td>H FROM IFACE TREATMENT TYPE (T) DEPTH FROM SURFACE MATERIAL TYPE (T) IFACE IF OTHER TYPE, DESCRIBE OR IF OTHER TYPE, DESCRIBE OR DEPTH FROM SURFACE MATERIAL TYPE (T) TO (feet) IF OTHER TYPE, DESCRIBE OR IF OTHER TYPE, TO DESCRIBE OF PERFORATED, DESCRIBE OF PERFORATED, DESCRIBE OF PERFORATIONS TO BE ADDED IF OTHER TYPE, TO (feet) IF OTHER TYPE, IF OTHER TYPE, TO DESCRIBE OF PERFORATED, DESCRIBE OF PERFORATED, DESCRIBE</td><td>FROM IFACE TREATMENT TYPE (T) DEPTH FROM SURFACE MATERIAL TYPE (T) TO (feet) III OTHER TYPE. UIII OSCIDE SURFACE III OTHER TYPE. DESCRIBE OR IIII OTHER TYPE. DESCRIBE OR IIII OTHER TYPE. DESCRIBE OR IIIIIIIIIIIIIIIIIIIIIIIIIIIIIIIIIIII</td></td></th<>	H FROM BFACE TREATMENT TYPE (T) U U U IF OTHER TYPE, DESCRIBE DEPTH FROM SURFACE TO (reet) U U U IF OTHER TYPE, DESCRIBE DEPTH FROM SURFACE TO (reet) U U U IF CASING IS TO BE PERFORATED, DESCRIBE FROM (feet) TO (feet) 20 IF OTHER TYPE, U DESCRIBE FROM (feet) TO (feet) IF CASING IS TO BE PERFORATED, DESCRIBE FROM (feet) TO (feet) TO U 20 IF OTHER TYPE, U DESCRIBE FROM (feet) TO U IF CASING IS TO BE PERFORATIONS TO BE ADDED FROM (feet) TO U IF U 20 IF OTHER TYPE, U DESCRIBE FROM (feet) TO U IF U IF U 20 IF OTHER TYPE, U IF CASING IS TO BE PERFORATED, IF CASING IS TO BE PE	H FROM BFACE TREATMENT TYPE (T) BEACH TO (fset) DEPTH FROM SURFACE TO (fset) U U U U U U U U U U U U U U U U U U U	H FROM BFACE TREATMENT TYPE (T) DEPTH FROM SURFACE Multiple TO (reet) U S U S U S IF OTHER TYPE, DESCRIBE OR DEPTH FROM SURFACE U S U S <td>H FROM BFACE TREATMENT TYPE (T) IF OTHER TYPE, DESCRIBE DEPTH FROM SURFACE MATER TO (fset) III SURFACE IIII IIII SURFACE IIIIIIIIIIIIIIIIIIIIIIIIIIIIIIIIIIII</td> <td>H FROM BFACE TREATMENT TYPE (I) DEPTH FROM SURFACE MATERIAL TYPE (I) IF CASE IF OTHER TYPE, DESCRIBE DEPTH FROM SURFACE IIIIIIIIIIIIIIIIIIIIIIIIIIIIIIIIIIII</td> <td>H FROM BFACE TREATMENT TYPE (T) BFACE DEPTH FROM SURFACE MATERIAL TYPE (MATERIAL TYPE (SURFACE TO (reet) III VA VA VA VA VA VA VA VA VA VA VA VA VA</td> <td>H FROM BFACE TREATMENT TYPE (T) DEPTH FROM SURFACE MATERIAL TYPE (T) TO (fset) H V V V V V V V V V V V V V V V V V V V</td> <td>H FROM BFACE TREATMENT TYPE (T) DEPTH FROM SURFACE MATERIAL TYPE (T) TO (feet) III OUNDATERIAL TYPE (T) IF OTHER TYPE, DESCRIBE DEPTH FROM SURFACE III OUNDATERIAL TYPE (T) TO (feet) III OUNDATERIAL TYPE (T) IF OTHER TYPE, DESCRIBE DEPTH FROM SURFACE III OUNDATERIAL TYPE (T) TO (feet) III OUNDATERIAL TYPE (T) III OUNDATERIAL TYPE (T) IIII OUNDATERIAL TYPE (T) TO (feet) IIII OUNDATERIAL TYPE (T) IIIII OUNDATERIAL TYPE (T) IIIIIIIIIIIIIIIIIIIIIIIIIIIIIIIIIIII</td> <td>H FROM IFACE TREATMENT TYPE (T) DEPTH FROM SURFACE MATERIAL TYPE (T) IFACE IF OTHER TYPE, DESCRIBE OR IF OTHER TYPE, DESCRIBE OR DEPTH FROM SURFACE MATERIAL TYPE (T) TO (feet) IF OTHER TYPE, DESCRIBE OR IF OTHER TYPE, TO DESCRIBE OF PERFORATED, DESCRIBE OF PERFORATED, DESCRIBE OF PERFORATIONS TO BE ADDED IF OTHER TYPE, TO (feet) IF OTHER TYPE, IF OTHER TYPE, TO DESCRIBE OF PERFORATED, DESCRIBE OF PERFORATED, DESCRIBE</td> <td>FROM IFACE TREATMENT TYPE (T) DEPTH FROM SURFACE MATERIAL TYPE (T) TO (feet) III OTHER TYPE. UIII OSCIDE SURFACE III OTHER TYPE. DESCRIBE OR IIII OTHER TYPE. DESCRIBE OR IIII OTHER TYPE. DESCRIBE OR IIIIIIIIIIIIIIIIIIIIIIIIIIIIIIIIIIII</td>	H FROM BFACE TREATMENT TYPE (T) IF OTHER TYPE, DESCRIBE DEPTH FROM SURFACE MATER TO (fset) III SURFACE IIII IIII SURFACE IIIIIIIIIIIIIIIIIIIIIIIIIIIIIIIIIIII	H FROM BFACE TREATMENT TYPE (I) DEPTH FROM SURFACE MATERIAL TYPE (I) IF CASE IF OTHER TYPE, DESCRIBE DEPTH FROM SURFACE IIIIIIIIIIIIIIIIIIIIIIIIIIIIIIIIIIII	H FROM BFACE TREATMENT TYPE (T) BFACE DEPTH FROM SURFACE MATERIAL TYPE (MATERIAL TYPE (SURFACE TO (reet) III VA VA VA VA VA VA VA VA VA VA VA VA VA	H FROM BFACE TREATMENT TYPE (T) DEPTH FROM SURFACE MATERIAL TYPE (T) TO (fset) H V V V V V V V V V V V V V V V V V V V	H FROM BFACE TREATMENT TYPE (T) DEPTH FROM SURFACE MATERIAL TYPE (T) TO (feet) III OUNDATERIAL TYPE (T) IF OTHER TYPE, DESCRIBE DEPTH FROM SURFACE III OUNDATERIAL TYPE (T) TO (feet) III OUNDATERIAL TYPE (T) IF OTHER TYPE, DESCRIBE DEPTH FROM SURFACE III OUNDATERIAL TYPE (T) TO (feet) III OUNDATERIAL TYPE (T) III OUNDATERIAL TYPE (T) IIII OUNDATERIAL TYPE (T) TO (feet) IIII OUNDATERIAL TYPE (T) IIIII OUNDATERIAL TYPE (T) IIIIIIIIIIIIIIIIIIIIIIIIIIIIIIIIIIII	H FROM IFACE TREATMENT TYPE (T) DEPTH FROM SURFACE MATERIAL TYPE (T) IFACE IF OTHER TYPE, DESCRIBE OR IF OTHER TYPE, DESCRIBE OR DEPTH FROM SURFACE MATERIAL TYPE (T) TO (feet) IF OTHER TYPE, DESCRIBE OR IF OTHER TYPE, TO DESCRIBE OF PERFORATED, DESCRIBE OF PERFORATED, DESCRIBE OF PERFORATIONS TO BE ADDED IF OTHER TYPE, TO (feet) IF OTHER TYPE, IF OTHER TYPE, TO DESCRIBE OF PERFORATED, DESCRIBE OF PERFORATED, DESCRIBE	FROM IFACE TREATMENT TYPE (T) DEPTH FROM SURFACE MATERIAL TYPE (T) TO (feet) III OTHER TYPE. UIII OSCIDE SURFACE III OTHER TYPE. DESCRIBE OR IIII OTHER TYPE. DESCRIBE OR IIII OTHER TYPE. DESCRIBE OR IIIIIIIIIIIIIIIIIIIIIIIIIIIIIIIIIIII

I state that this notice is filed in compliance with A.R.S. § 45-594 and A.A.C. R	12-15-816 and is complete and correct to the best of my knowledge and belief.	···
TYPE OR PRINT NAME AND TITLE	SIGNATURE OF WELL OWNER	DATE
TYPE OR PRINT NAME AND TITLE MAR 3 0 2006	SIGNATURE OF LANDOWNER, IF APPLICABLE (SEE INSTRUCTIONS)	DATE

DWR 55-38 (REVIGED 12/19/03) Page 2 of 2

Existing Well 55-615338 k 6" steel casing Well records indicate well was drilled in 1947. Casing has deteriorated and collapsed aver it self. Wall is dry. Plugging Diagrahm

Neat Assuming 8" hole Cement - Assuming 8" hole $-20' \cdot \frac{.349 + f^3}{10.51} (20 + f) = 7 - ft^3$ MAR 3 0 2006 $Holding \ 30\% = \frac{9.54^3}{2}$ 3"chip Bendenite Hole-plug - Assuming B" hok 25.1 165 (from Mfg.) $25.1 \frac{15}{54} (5077) = 1255165$ Adding 308 = 1630 165

Janet Napolitano Governor

Mark Winkleman State Land

Commissioner

Arizona State Land Department



1616 West Adams Street Phoenix, AZ 85007 www.land.state.az.us

April 12, 2006

Danita Haywood Arizona Department of Water Resources 3550 North Central Avenue Phoenix, AZ 85012-2105

Re: Arizona Department of Water Resources Notice of Intent to Abandon a Well -ASLD Grazing Lease Number 05-3391

Dear Ms. Haywood:

This letter is the Arizona State Land Department's authorization to properly abandon groundwater well ID no. 55-615338 according ADWR regulations relating to well abandonment. If you have any questions, you may contact me at (602) 542-2670.

Sincerely,

Stal tra

Stephen J. Tighe Water Resource Specialist Water Rights and Agriculture Section



SJT/

c: Cody Hatfield, Grazing Section, Natural Resources Division, ASLD James Sicard, Water Rights and Agriculture Section, Natural Resources Division, ASLD

05-3391 Crowder, T.J.

DEPARTMENT OF WATER RESOURCES $\boldsymbol{\kappa}$

÷ *

98 EAST VIRGINIA AVENUE Phoenix, Arizona 85004

REGISTRATION OF EXISTING WELLS

READ INSTRUCTIONS ON BACK OF THIS FORM BEFORE COMPLETING PRINT OR TYPE – FILE IN DUPLICATE

			FOR OFFICE US	
REGISTRATION FEE (CHECK ONE)]	REGISTR	D(4-13)	015338 30 ABA
EMPT WELL (NO CHARGE) 😨		FILED	6/14/82 .	4:35p
DN-EXEMPT WELL - \$10.00		INA	(DATE)	TIME
		ABAA	-	
Name of Registrant:			· · · · · ·	· · · · · · · · · · · · · · · · · · ·
THE STATE OF ARIZONA	- STATE LAN	ND DEPART	MENT	
1624 W. ADAMS (Address)	· · · · ·	PHOENIX (City)	ARIZONA (State)	85007 (Zip)
File and/or Control Number under pr	revious groundwa	ter law:		
	35	· · · · · · · · · · · · · · · · · · ·		
(File Number)	(Control Num	ber)		· .
a. The well is located within the _	<u>NE</u> ¼ <u>NW</u>	_% <u>NE</u> _%	, Section30	
of Township <u>4S</u>			G &	SRB & M, in th
County of Pinal		,		•
b. If in a subdivision: Name of sul	division			
Lot No, Address		·		
The principal use(s) of water (Exa S If for irrigation use, number of acres	Stockwater	well		nicipal - industria
The principal use(s) of water (Exa s If for irrigation use, number of acres Owner of land on which well is loca	Stockwater s irrigated from ated. If same as	well		nicipal - industrial
The principal use(s) of water (Exa s If for irrigation use, number of acres Owner of land on which well is loca NOT APPLIC	Stockwater s irrigated from ated. If same as	well Item 1, check	< this box I	
The principal use(s) of water (Exa s If for irrigation use, number of acres Owner of land on which well is loca <u>NOT APPLIC</u> (Address)	Stockwater s irrigated from ated. If same as ABLE	well		nicipal - industrial
The principal use(s) of water (Exa s If for irrigation use, number of acres Owner of land on which well is loca <u>NOT APPLIC</u> (Address) Well data (If data not available, writ	Stockwater s irrigated from ated. If same as ABLE e N/A)	well Item 1, check (City)	< this box I	
The principal use(s) of water (Exa s If for irrigation use, number of acres Owner of land on which well is loca <u>NOT APPLIC</u> (Address) Well data (If data not available, writ a. Depth of Well	Stockwater s irrigated from ated. If same as ABLE ae N/A) 94	well Item 1, check (City)	< this box I	
The principal use(s) of water (Exa If for irrigation use, number of acres Owner of land on which well is loca <u>NOT APPLIC</u> (Address) Well data (If data not available, writ a. Depth of Well b. Diameter of casing	Stockwater s irrigated from ated. If same as ABLE e N/A) 94 8	well Item 1, check (City) fee inc	(State) (State)	
The principal use(s) of water (Exa If for irrigation use, number of acres Owner of land on which well is loca <u>NOT APPLIC</u> (Address) Well data (If data not available, writ a. Depth of Well b. Diameter of casing c. Depth of casing	Stockwater s irrigated from ated. If same as ABLE te N/A) 94 8	well Item 1, check (City) fee inc	(State) (State)	· · · · · · · · · · · · · · · · · · ·
The principal use(s) of water (Exa If for irrigation use, number of acres Owner of land on which well is loca <u>NOT APPLIC</u> (Address) Well data (If data not available, writ a. Depth of Well b. Diameter of casing c. Depth of casing d. Type of casing	Stockwater s irrigated from ated. If same as ABLE e N/A) 94 8 Stee1	well	< this box 🗵 (State) et ches et	(Zip)
The principal use(s) of water (Exa If for irrigation use, number of acres Owner of land on which well is loca <u>NOT APPLIC</u> (Address) Well data (If data not available, writ a. Depth of Well b. Diameter of casing c. Depth of casing c. Depth of casing d. Type of casing e. Maximum pump capacity	Stockwater s irrigated from ated. If same as ABLE e N/A) 94 8 Stee1 A	well	< this box IX (State) et ches et llons per minute.	(Zip)
The principal use(s) of water (Exa If for irrigation use, number of acres Owner of land on which well is loca <u>NOT APPLIC</u> (Address) Well data (If data not available, writ a. Depth of Well	Stockwater s irrigated from ated. If same as ABLE e N/A) 94 8 Stee1 A 70	well Item 1, check (City) fee fee gal gal	< this box IX (State) et ches et llons per minute.	(Zip)
The principal use(s) of water (Exa If for irrigation use, number of acres Owner of land on which well is loca NOT APPLIC (Address) Well data (If data not available, writ a. Depth of Well b. Diameter of casing c. Depth of casing c. Depth of casing d. Type of casing e. Maximum pump capacity f. Depth to water	Stockwater s irrigated from ated. If same as ABLE as N/A) 94 8 Stee1 A 70 (Day)	well Item 1, check (City) fee fee fee gal fee gal fee	< this box I	(Zip)
The principal use(s) of water (Exa If for irrigation use, number of acres Owner of land on which well is loca <u>NOT APPLIC</u> (Address) Well data (If data not available, writh a. Depth of Well b. Diameter of casing c. Depth of casing c. Depth of casing d. Type of casing e. Maximum pump capacity f. Depth to water g. Date well completed/A	Stockwater s irrigated from ated. If same as ABLE a N/A) 94 8 Stee1 A 70 (Day) ne as Item 3, ch	well Item 1, check (City) (City) (City) fee gal (Year) reck this box	< this box IX (State) et ches et llons per minute. et below land sur IX.	(Zip)
The principal use(s) of water (Exa If for irrigation use, number of acres Owner of land on which well is loca <u>NOT APPLIC</u> (Address) Well data (If data not available, writ a, Depth of Well b. Diameter of casing c. Depth of casing c. Depth of casing d. Type of casing e. Maximum pump capacity f. Depth to water g. Date well completed IMonth) The place(s) of use of water. If sam	Stockwater s irrigated from ated. If same as ABLE te N/A) 94 8 Stee1 A 70 (Day) ne as Item 3, ch Townsł	well Item 1, check (City) (City) (City) (City) generation fee generation (Year) (Year) weck this box	k this box ∑ (State) et ches et llons per minute. et below land sur [X]. Range	(Zip)
The principal use(s) of water (Exa S If for irrigation use, number of acres Owner of land on which well is loca <u>NOT APPLIC</u> (Address) Well data (If data not available, writh a. Depth of Well	Stockwater s irrigated from ated. If same as ABLE a N/A) 94 8 Stee1 A 70 (Day) ne as Item 3, ch Townsh	well Item 1, check (City) (City) (City) fee gal gal (Year) nip	c this box X (State) (State) et (Ions per minute. et below land sur [X].	(Zip)
The principal use(s) of water (Exa S If for irrigation use, number of acres Owner of land on which well is loca <u>NOT APPLIC</u> (Address) Well data (If data not available, writh a. Depth of Well	Stockwater s irrigated from ated. If same as ABLE a N/A) 94 8 Stee1 A 70 (Day) ne as Item 3, ch Townsh Townsh	well Item 1, check (City) (City) (City) fee gal gal (Year) nip	(State) (State) et ches et llons per minute. et below land sur [I]. Range Range	(Zip)

INSTRUCTIONS FOR COMPLETING REGISTRATION FORM

General Instructions

- 1. A person who owns an "Existing Well" shall register the well, pursuant to A.R.S. 45-593, by filing this form in <u>duplicate</u> with the Department of Water Resources not later than midnight June 14, 1982. The form must be completed and signed. Failure to do so will constitute a violation of A.R.S. 45-593, and may subject the well owner to injunction and/or civil penalties, pursuant to A.R.S. Title 45, Article 12.
- 2. An "Existing Well" means, (1) a well which was drilled on or before June 12, 1980 and which is not abandoned or sealed, or (2) a well which was not completed on or before June 12, 1980, but for which a Notice of Intention to Drill was on file with the Arizona Water Commission on or before June 12, 1980.
- 3. No registration fee is required for Exempt Wells. A \$10.00 registration fee must accompany registration forms for all Non-Exempt Wells.
- 4. An "Exempt Well" means a well having a pump with a maximum capacity of not more than 35 gallons per minute which is used to withdraw groundwater. An Exempt Well may include the non-commercial irrigation of not more than 1 acre of land.
- 5. A "Non-Exempt Well" means a well that is not an "Exempt Well".

INSTRUCTIONS FOR REGISTRATION QUESTIONS

- The Registrant must be the owner of the well and may be an individual, public or private corporation, company, partnership, firm, association, society, estate, trust, any other private organization or enterprise, the United States, any state, territory or country or a governmental entity, political subdivision or municipal corporation organized under or subject to the constitution and laws of this State.
- 2. If you own an existing irrigation well drilled at any time, or any other type of well drilled on or after June 20, 1968, you should have an assigned control and/or file number. Write these numbers in item 2. If you do not know the number, please explain the reason on the form or on an attached sheet.
- 3. a. Fill in the Section, Township and Range in all cases if it is available.
 - b. If the well is in a subdivision and you have this information, give the subdivision name, Lot Number, and Address.
- 4. Show all purposes for which the water is used.
- 5. If the well is used for irrigation, give the number of acres irrigated in 1980 from the well.
- 6. If the owner of the land is an individual, give the last name, first name, middle initial. If the owner of the land is a corporation, partnership, firm, etc., fill in the appropriate title.
- 7. Complete the section on Well Data with the most accurate information available to you. If the data is not available, write N/A in the blanks.
- 8. Give the legal description of the place of use of the water. If place of use is in a subdivision and legal description is not available, give the subdivision name, Lot Number and/or address on the blank line.
- 9. The person in whose name a well is registered shall notify the Department of any change in ownership and shall keep all information on the registration record current and accurate. A form entitled "Change of Well Information/Ownership" is available for this purpose. A blank form will be furnished with the returned duplicate copy of the registration form.

÷.			$\mathbf{\lambda}$			×4
P	ORM W*2 3M 8-40	JAHN-TYLER	~			AND DEPARTMENT WATER DIVISION TATE OF ARIZONA
, e	and the second	M P	FOISTRATIC	ON OF WELL		
R	egistration of well e	xisting as of Oct. 3, 1945 is her	reby made and filed wi		ioner as required by Sactio	on 5, Chapter 12, Senate
в	ill No. 3, Seventeent	th Legislature, First Special Sessi H. <u>Frank</u> Engl	ion 1945.			na standard a standard Na standard a
	1. Owner Z/.		200	Name	4	
		<u>polidge Hrizo</u> i	<u>na</u>	Address	in Cr	
	2. Lessee or Ope	trator		Name	e MAD	1/1-
				Address	State WATER 201	150
	3. Driller	na an a	an a	en de la sector de la sector	- David Division	W New Street
		and the second		Name	Medes C	/
	4. Location of w	ell: Twp. <u>45</u> Rge	13E Sect	Address ion 30	EVANEVAS	NET VA
`	T, EUÇULIUN UL W	cu, 1 			IQ-acre subdivision	
:	5. Total depth of h	ole_ <u>70ff</u> ,	DESCRIPTIC	NN UF WELL		
	6. Type of casing_	None	n an an an Araba an Araba. An Araba an Araba an Araba	-		
	7. Diameter and le	ngth of casingin. from		in. from	o	əmto
	8. Method of seali	ng at reduction points				
	9. Perforated from	to f	íromto	from	tofrom	to
i	10. Size of cuts			_Number cuts per foot		All the second
	it. If screen was in	istalled: Longthft. D)iamin, Typ	8		
	12. Method of const	truction Dug	drille	d, dug, driven, bored, jette	d. etc.	
	13. Date completed	Prior to 1910 Month	9 Year	_ Despened	Month	Year
	14. Depth to water	when drilled		₩1, 44, 5 ¹ , 12, 14, 14, 14, 14, 14, 14, 14, 14, 14, 14		
	15. Present depth to	ing well, so state. o water <u>3.0</u> _		t. Date of measurement	October 19	46
		ing well, so state. from which depth measurements	were made, and give se	a-level elevation if availa	ole	
				<u> </u>		
	17. If flowing well,	state method of flow regulation.				
			DISCHA	RGE DATA		
	18. Well discharge.		gal. per min. or cu.	it. per sec. or miner's inche	.	
•	19. Method of disc	harge measurement	wei	, orifice, current meter, et		
1	20. Drawdown	ft.				
	21. Annual discharg	ge in acre-feet, or number of ho	ours pumped: 1944		hrs. 1945	hr
	22. Purpose of use.	Stock Water	ing	on item A S	ubra	and ¹ Constants The Constants of Constants
	23. Place of usez (See 24)	TwpRgo	Section		subdivision	Acres
		TwpRge	Section	- Article -	subdivision	Acres
	24. If well is part of	of irrigation system of Irrigation	1 District, Association o			je oprese en
			hinne	of Project	64	5881
		ER HAR DE LA H	M M M M M M M M	sta sta	ich wel	(17. 4. 12) 31
				D	NOT WRITE IN THIS	PACE
		EQUIPMENTERATIA	Indu ill	TLU	OFFICE RECORD	
	25. Kind of pump.	tuckene suck	er pump	Received	3-20-47	by1j
		turbine, contrifug	jal, etc.	Filed.	<u>4-10-47</u> File No. (D-4:	<u> </u>
	and the second second second	Gasoline		- Cross-referenced [N	File Mo.	
	26. Kind of power.	electric, natural g	nas etc.	. Closs-laterancen fi		

ARIZONA DEPARTMENT OF WATER RESOUR Operations Division, 500 North Third Street Phoenix, Arizona 85004 Telephone (602)417-2470

REQUEST FORM TO CHANGE WELL INFORMATIO OWNERSHIP * DRILLER

Please complete the appropriate section of this request form and return to the above address with applicable fee. <u>NOTE</u>: A.R.S.§45-593.C requires that the Department be notified of change of well ownership and that the new owner is required to keep the Department's Well Registration records current and accurate. Well data and ownership changes must be submitted within thirty (30) days after changes take place.

<u>SAVE THIS FORM</u> TO REPORT FUTURE CHANGES IN OWNERSHIP, <u>CHANGES IN ADDRESS</u>, OR CHANGE IN WELL DATA SUCH AS PUMP CAPACITY, CORRECTION OF LEGAL DESCRIPTION, CHANGE OF WELL DRILLER AND AMENDING INFORMATION PREVIOUSLY FILED.

1. CHANGE OF WELL INFORMATION

NO FEE REQUIRED

RECORDS M

<u>NOTE:</u> If the location of the proposed well changes after drilling authority has been issued, attach a \$10.00 reissue fee for each well.

 Well Registration No. 55-615338
 File No. D(4-13)30 ABA
 (If known)

I/We request the following well information be changed:____

Date Completed: (ADD) "12/31/1964"

64588/ Please Note: Well registration numbers 55-665881 and 55-615338 are duplicate registrations on this well. Parchuck at ASLD Date March 5, 1996 J. Signature of Current Well Owner

Date March 5, 1996 . Signature of Current Well Owner______ State Land

ENTERED MAR 1 3 1996

2. STATEMENT OF CHANGE OF WELL OWNERSHIP

\$10.00 FEE REQUIRED

(If known)

Zip

If this change consists of more than one well and the names are common: attach a \$10.00 fee. Otherwise, each well requires a separate \$10.00.

I,_____, state that I am the Previous/New Owner of the well described below:

<u>4</u> <u>4</u>; Section <u>Township</u> <u>Range</u> 10 acre 40 acre 160 acre

File No.

Well Registration No. 55-_____

PRINT Previous Owner's Name

Mailing Address

City State

Mailing Address

State

PRINT New Owner's Name

City

Telephone

Telephone

Date_____Signature of Previous/New Owner_

Zip

DWR-55-71-8/94(Rev) State Land Commissioner

			161710
	•	WATER RESOURCES	131415 IOI 1010
	PHOENIX.	ARIZONA 85004	
	DECISTRATION		
		DF EXISTING WELLS	
	READ INSTRUCTIONS ON BACK	DF THIS FORM BEFORE COMPLI - FILE IN DUPLICATE	THUE SULLE SAMT
	PRINT OF TTPE	- FILE IN DUPLICATE	811
		FOR OFFICE	USE ONLY
	REGISTRATION FEE (CHECK ONE)	REGISTRATION NO. 55-	
F	(EMPT WELL (NO CHARGE)	FILE NO. D(4-13)	
	DN-EXEMPT WELL - \$10.00	FILED (DATE)	AT(TIME)
1.	Name of Registrant:	АМА	
••	. I. Now was don	1	
	Astan Rt. Box 152.	Kearny aring	85237
in	(ADD: R.R. # 1 Bot 144	State)	80736
2.	File and/or Control Number under previous g	oundwater law:	
	(File Number) (Coi	trol Number) NW	
3.	a. The well is located within the $///E$ %	SHV % NE % Section *	70
	of Township 45 N/S,	Range $/RE$ E/W, G	& SRB & M, in th
	County of final	·	
	b. If in a subdivision: Name of subdivision		
			· · · · · · · · · · · · · · · · · · ·
	Lot No, Address		
л	Lot No, Address		
4.	Lot No, Address	rigation - stockwater - domestic -	
4.	Lot No, Address		
4. 5.	Lot No, Address	rigation - stockwater - domestic -	
5.	Lot No, Address The principal use(s) of water (Examples: i	rigation - stockwater - domestic -	
5.	Lot No, Address The principal use(s) of water (Examples: i Attockwater If for irrigation use, number of acres irrigated	rigation - stockwater - domestic -	
	Lot No, Address The principal use(s) of water (Examples: i Attockwater If for irrigation use, number of acres irrigated	rigation - stockwater - domestic -	
5.	Lot No, Address The principal use(s) of water (Examples: in <i>Attackwater</i> If for irrigation use, number of acres irrigated Owner of land on which well is located. If s <i>State Jourd</i> (Address)	rigation - stockwater - domestic - I from well ame as Item 1, check this box 🗆	municipal - industrial
5.	Lot No, Address The principal use(s) of water (Examples: i <i>Stockwatur</i> If for irrigation use, number of acres irrigated Owner of land on which well is located. If s	rigation - stockwater - domestic -	municipal - industrial
5.	Lot No, Address The principal use(s) of water (Examples: in <i>Stockwater</i> If for irrigation use, number of acres irrigated Owner of land on which well is located. If s <i>State Source</i> (Address) Well data (If data not available, write N/A)	rigation - stockwater - domestic - I from well ame as Item 1, check this box (City) (State)	municipal - industrial
5.	Lot No, Address The principal use(s) of water (Examples: i <i>Stockwatur</i> If for irrigation use, number of acres irrigated Owned of land on which well is located. If s <i>Caddress</i> Well data (If data not available, write N/A) a. Depth of Well70	rigation - stockwater - domestic - I from well ame as Item 1, check this box (City) (State) feet feet inches	municipal - industrial
5.	Lot No. , Address The principal use(s) of water (Examples: if If for irrigation use, number of acres irrigated Owner of land on which well is located. If s (Address) Well data (If data not available, write N/A) a. Depth of Well Diameter of casing c. Depth of casing d. Type of casing	rigation - stockwater - domestic - I from well ame as Item 1, check this box (City) (State) (City) feet feet feet feet feet feet feet	municipal - industrial
5.	Lot No. , Address The principal use(s) of water (Examples: if If for irrigation use, number of acres irrigated Owner of land on which well is located. If s (Address) Well data (If data not available, write N/A) a. Depth of Well Diameter of casing c. Depth of casing d. Type of casing e. Maximum pump capacity	rigation - stockwater - domestic - I from well ame as Item 1, check this box (City) (State) (City) feet feet feet feet feet gallons per minu	municipal - industrial (Zip)
5.	Lot No. , Address The principal use(s) of water (Examples: if for irrigation use, number of acres irrigated) If for irrigation use, number of acres irrigated Owner of land on which well is located. If s (Address) Well data (If data not available, write N/A) a. Depth of Well Diameter of casing c. Depth of casing d. Type of casing e. Maximum pump capacity f. Depth to water	rigation - stockwater - domestic - I from well ame as Item 1, check this box (City) (State) (City) feet feet feet feet feet gallons per minu	municipal - industrial (Zip)
5.	Lot No, Address The principal use(s) of water (Examples: i <i>Stockwatur</i> If for irrigation use, number of acres irrigated Owner of land on which well is located. If s <i>State January</i> (Address) Well data (If data not available, write N/A) a. Depth of Well b. Diameter of casing c. Depth of casing d. Type of casing e. Maximum pump capacity f. Depth to water pate well completed	rigation - stockwater - domestic - I from well ame as Item 1, check this box (City) (State) (City) feet feet feet feet feet gallons per minu	municipal - industrial (Zip)
5.	Lot No, Address The principal use(s) of water (Examples: i <i>Stockwatur</i> If for irrigation use, number of acres irrigated Owner of land on which well is located. If s <i>State January</i> (Address) Well data (If data not available, write N/A) a. Depth of Well b. Diameter of casing c. Depth of casing d. Type of casing e. Maximum pump capacity f. Depth to water pate well completed	rigation - stockwater - domestic - I from well ame as Item 1, check this box (City) (State) (City) (State) (City) (State) gallons per minu feet below land (Year)	municipal - industrial (Zip)
5.	Lot No. , Address The principal use(s) of water (Examples: if If for irrigation use, number of acres irrigated Owner of land on which well is located. If s (Address) Well data (If data not available, write N/A) a. Depth of Well 10 b. Diameter of casing c. Depth of casing d. Type of casing e. Maximum pump capacity f. Depth to water g. Date well completed	rigation - stockwater - domestic - I from well ame as Item 1, check this box (City) (State) (City) (State) (City) (State) (State) feet gallons per minu feet below land Day) (Year)	municipal - industrial (Zip) te. surface.
5.	Lot No, Address The principal use(s) of water (Examples: i <i>Stockwatur</i> If for irrigation use, number of acres irrigated Owned of land on which well is located. If s <i>Caddress</i> Well data (If data not available, write N/A) a. Depth of Well b. Diameter of casing c. Depth of casing d. Type of casing e. Maximum pump capacity f. Depth to water g. Date well completed (Month) (The place(s) of use of water. If same as Iter	rigation - stockwater - domestic - I from well ame as Item 1, check this box □ (City) (State) (City) (State) (City) (State)	municipal - industrial (Zip) te. surface.
5.	Lot No. , Address The principal use(s) of water (Examples: if If for irrigation use, number of acres irrigated Owned of land on which well is located. If s (Address) Well data (If data not available, write N/A) a. Depth of Well 10 10 b. Diameter of casing c. Depth of casing g. Date well completed 16 16 17 16 16 17 17 16 18 17 19 10 10 10 11 10 12 10 13 16 14 14 14 14 15 16 16 17 17 16 16 17 17 16 18 17 19 16 10 17 14 14 14 14 16 16 <td>rigation - stockwater - domestic - I from well ame as Item 1, check this box □ (City) (State) (City) (State) (City) (State)</td> <td>municipal - industrial (Zip) te. surface.</td>	rigation - stockwater - domestic - I from well ame as Item 1, check this box □ (City) (State) (City) (State) (City) (State)	municipal - industrial (Zip) te. surface.
5. 6. 7.	Lot No. , Address The principal use(s) of water (Examples: if If for irrigation use, number of acres irrigated Owned of land on which well is located. If s (Address) Well data (If data not available, write N/A) a. Depth of Well 10 b. Diameter of casing c. Depth of casing d. Type of casing g. Date well completed 16 Well completed 17 Ya4, Section 16 Ya4, Section 17 Ya4, Section	rigation - stockwater - domestic - I from well ame as Item 1, check this box □ (City) (State) (City) (State) (City) (State) (City) (State) (State) (City) (State) (Sta	municipal - industrial (Zip) te. surface. ge
5.	Lot No. , Address The principal use(s) of water (Examples: if If for irrigation use, number of acres irrigated Owned of land on which well is located. If s (Address) Well data (If data not available, write N/A) a. Depth of Well 10 10 b. Diameter of casing c. Depth of casing g. Date well completed 16 16 17 16 16 17 17 16 18 17 19 10 10 10 11 10 12 10 13 16 14 14 14 14 15 16 16 17 17 16 16 17 17 16 18 17 19 16 10 17 14 14 14 14 16 16 <td>rigation - stockwater - domestic - I from well ame as Item 1, check this box □ (City) (State) (City) (State) (City) (State) (City) (State) (State) (City) (State) (Sta</td> <td>municipal - industrial (Zip) te. surface. ge</td>	rigation - stockwater - domestic - I from well ame as Item 1, check this box □ (City) (State) (City) (State) (City) (State) (City) (State) (State) (City) (State) (Sta	municipal - industrial (Zip) te. surface. ge

INSTRUCTIONS FOR COMPLETING REGISTRATION FORM

General Instructions

- A person who owns an "Existing Well" shall register the well, pursuant to A.R.S. 45-593, by filing this form in <u>duplicate</u> with the Department of Water Resources not later than midnight June 14, 1982. The form must be completed and signed. Failure to do so will constitute a violation of A.R.S. 45-593, and may subject the well owner to injunction and/or civil penalties, pursuant to A.R.S. Title 45, Article 12.
- 2. An "Existing Well" means, (1) a well which was drilled on or before June 12, 1980 and which is not abandoned or sealed, or (2) a well which was not completed on or before June 12, 1980, but for which a Notice of Intention to Drill was on file with the Arizona Water Commission on or before June 12, 1980.
- 3. No registration fee is required for Exempt Wells. A \$10.00 registration fee must accompany registration forms for all Non-Exempt Wells.
- 4. An "Exempt Well" means a well having a pump with a maximum capacity of not more than 35 gallons per minute which is used to withdraw groundwater. An Exempt Well may include the non-commercial irrigation of not more than 1 acre of land.
- 5. A "Non-Exempt Well" means a well that is not an "Exempt Well".

INSTRUCTIONS FOR REGISTRATION QUESTIONS

- The Registrant must be the owner of the well and may be an individual, public or private corporation, company, partnership, firm, association, society, estate, trust, any other private organization or enterprise, the United States, any state, territory or country or a governmental entity, political subdivision or municipal corporation organized under or subject to the constitution and laws of this State.
- 2. If you own an existing irrigation well drilled at any time, or any other type of well drilled on or after June 20, 1968, you should have an assigned control and/or file number. Write these numbers in item 2. If you do not know the number, please explain the reason on the form or on an attached sheet.
- 3. a. Fill in the Section, Township and Range in all cases if it is available.
 - b. If the well is in a subdivision and you have this information, give the subdivision name, Lot Number, and Address.
- 4. Show all purposes for which the water is used.
- 5. If the well is used for irrigation, give the number of acres irrigated in 1980 from the well.
- 6. If the owner of the land is an individual, give the last name, first name, middle initial. If the owner of the land is a corporation, partnership, firm, etc., fill in the appropriate title.
- Complete the section on Well Data with the most accurate information available to you. If the data is not available, write N/A in the blanks.
- Give the legal description of the place of use of the water. If place of use is in a subdivision and legal description is not available, give the subdivision name, Lot Number and/or address on the blank line.
- 9. The person in whose name a well is registered shall notify the Department of any change in ownership and shall keep all information on the registration record current and accurate. A form entitled "Change of Well Information/Ownership" is available for this purpose. A blank form will be furnished with the returned duplicate copy of the registration form.

.

ARIZONA DEPARTMENT OF WATER RESOUR Operations Division, 500 North Third Street Phoenix, Arizona 85004 Telephone (602)417-2470

REQUEST FORM TO CHANGE WELL INFORMATION OWNERSHIP * DRILLER

Please complete the appropriate section of this request form and return to the above address with applicable fee. NOTE: A.R.S. §45-593.C requires that the Department be notified of change of well ownership and that the new owner is required to keep the Department's Well Registration records current and accurate. Well data and ownership changes must be submitted within thirty (30) days after changes take place.

SAVE THIS FORM TO REPORT FUTURE CHANGES IN OWNERSHIP, CHANGES IN ADDRESS, OR CHANGE IN WELL DATA SUCH AS PUMP CAPACITY, CORRECTION OF LEGAL DESCRIPTION, CHANGE OF WELL DRILLER AND AMENDING INFORMATION PREVIOUSLY FILED.

1. **CHANGE OF WELL INFORMATION**

NOTE: If the location of the proposed well changes after drilling authority has been issued, attach a \$10.00 reissue fee for each well.

Well Registration No. 55- <u>615338</u>	File No. <u>D(4-13)30</u>	ABA		(If known)
I/We request the following well information be	changed:	,. <u> </u>		
Date Completed: (ADD) "12/31/1964"				
Please Note: Well registration numbers 55-665	5881 881 and 55-615338 web at ASLD	are duplicate r	egistrations on the	s well.
Date March 5, 1996, Signature of Curr	rent Well'Owner_		Cara	000
ENTEREDM	10 1 0 1000	State Land	hmissioner	at the second
2. <u>STATEMENT OF CHANGE OF</u>	4K 1 3 1996 WELL OWNER	снір	\$10 00 F	EE REQUIRED
If this change consists of more than one well a requires a separate \$10.00.				
¼¼¼; Section	Township		Range	
10 acre 40 acre 160 acre	10000000p		100.050	
Well Registration No. 55	File No			(If known)
PRINT Previous Owner's Name		PRINT Nev	v Owner's Name	<u></u>
Mailing Address		Mailing Add	lress	,
City State Zip		City	State	Zip
Telephone		Telephone		
DateSignature of Previous/				
DWR-55-71-8/94(Rev)	State L	and Commissio	oner	

NO FEE REQUIRED

RDS

2

Operations Division, 500 North Third Street Phoenix, Arizona 85004 Telephone (602)417-2470

MAR 1 2 1995

3. **REQUEST TO CHANGE WELL DRILLER**

\$10.00 FEE REQUIRED FOR EACH WELL

This request must be received by this Department and the Drill Card issued to the <u>new drilling firm</u> <u>PRIOR</u> to the drilling or completion of any well.

Well Registration No. 55	File No
Original Well Driller	New Well Driller
Mailing Address	Mailing Address
City State Zip	City State Zip
ADWR License Number	ADWR License Number
R.O.C. License Number	R.O.C. License Number
Typed or Printed Name of Well Owner Signature of	of Well Owner Date

The fee for well ownership and reissue of drill card (change of driller) is authorized by R-12-15-151, effective June 30, 1994.

DWR-55-71-8/94(Rev)

Operations Division, 500 North Third Street Phoenix, Arizona 85004 Telephone (602) 417-2470

3. REQUEST TO CHANGE WELL DRILLER

\$10.00 FEE REQUIRED FOR EACH WELL

This request must be received by this Department and the Drill Card issued to the <u>new drilling firm</u> <u>PRIOR</u> to the drilling or completion of any well.

Well Registration	No. 55	

Original Well Driller

المدقولة بالم

Mailing Address

ADWR License Number

R.O.C. License Number

New Well Driller

File No.

Mailing Address

ADWR License Number

R.O.C. License Number

Typed or Printed Name of Well Owner

Signature of Well Owner

Date

The fee charge for well ownership and reissue of drill card is authorized by R12-15-151, effective June 30, 1994.

DWR-55-71-8/94(Rev)

•	500 North Third Street Telephone (602) 417-2470	D <u>EGEIVE</u>
REQUEST FORM TO CH OWNERS	ANGE WELL INFORM HIP * DRILLER	GROUNDWATER I
Please complete the appropriate section address with applicable fee. <u>NOTE</u> : A.R.S.§ of well ownership and that the new owner is required and accurate. Well data and ownership changes must	45-593.C. requires that the De to keep the Department's W	nd return to the above epartment be notified of change ell Registration records current
<u>SAVE THIS FORM</u> TO REPORT FUTURE CHA CHANGE IN WELL DATA SUCH AS PUMP CA CHANGE OF WELL DRILLER AND AMENDIN	PACITY, CORRECTION	OF LEGAL DESCRIPTION,
1. <u>CHANGE OF WELL INFORMATION</u>		NO FEE REQUIRED
NOTE: If the location of the proposed well changes af fee for each well.		
Well Registration No. 55- <u>665881</u>	File No. D040	130 30 CA (If known)
I/We request the following well information be change	ed: LOCATION : (DR	URTE) "NE SW SRC.
THS RIJE (ADD) NE NWA		
2. <u>STATEMENT OF CHANGE OF WELL</u> If this change consists of more than one well and the n requires a separate \$10.00.		•
I,, state that I	am the Previous/New Owner	of the well described below:
<u>10 acre 40 acre 160 acre</u> ¹ /4; Section	Township	Range
Well Registration No. 55	File No	(If known)
PRINT Previous Owner's Name	PRINT New Own	er's Name
PRINT Previous Owner's Name Mailing Address	PRINT New Own	er's Name
		er's Name State Zip
Mailing Address	Mailing Address	

Operations Division, 500 North Third Street Phoenix, Arizona 85004 Telephone (602) 417-2470

3. <u>REQUEST TO CHANGE WELL DRILLER</u>

\$10.00 FEE REQUIRED FOR EACH WELL

This request must be received by this Department and the Drill Card issued to the <u>new drilling firm</u> <u>PRIOR</u> to the drilling or completion of any well.

Well Registration I	No. 55	File No
Original Well Dril	ler	New Well Driller
Mailing Address		Mailing Address
ADWR License N	umber	ADWR License Number
R.O.C. License Nu	umber	R.O.C. License Number
Typed or Printed	Name of Well Owner Sigr	nature of Well Owner Date
The fee charge effective June 3		issue of drill card is authorized by R12-15-151,
DWR-55-71-8/	94(Rev)	
	1	

Operations Division, 500 North Third Street Phoenix, Arizona 85004 Telephone (602) 417-2470 APR 2 5 1995

REQUEST FORM TO CHANGE WELL INFORMATION OWNERSHIP * DRILLER

Please complete the appropriate section of this request form and return to the above address with applicable fee. <u>NOTE</u>: A.R.S.§45-593.C. requires that the Department be notified of change of well ownership and that the new owner is required to keep the Department's Well Registration records current and accurate. Well data and ownership changes must be submitted within thirty (30) days after changes take place.

<u>SAVE THIS FORM</u> TO REPORT FUTURE CHANGES IN OWNERSHIP, <u>CHANGES IN ADDRESS</u>, OR CHANGE IN WELL DATA SUCH AS PUMP CAPACITY, CORRECTION OF LEGAL DESCRIPTION, CHANGE OF WELL DRILLER AND AMENDING INFORMATION PREVIOUSLY FILED.

1. <u>CHANGE OF WELL INFORMATION</u>

NO FEE REQUIRED

NOTE: If the location of the proposed well changes after drilling authority has been issued, attach a \$10.00 reissue fee for each well.

 Well Registration No. 55-_____
 File No._____(If known)

I/We request the following well information be changed:

Date_____ Signature of Current Well Owner_____

.

2. <u>STATEMENT OF CHANGE OF WELL OWNERSHIP</u>

\$10.00 FEE REQUIRED

If this change consists of more than one well and the names are common: attach a \$10.00 fee. Otherwise, each well requires a separate \$10.00.

SHIRLEY A. ALDRIDGE				
I, JESSE C. ALDRIDGE, state that I am the P	reviou s/New	Owner of	the well de	scribed below:
NE 1/4 NE 1/4 Stor 1/4; Section 30	Fownship	45	Range/	3E
10 acre 40 acre 160 acre		ENTER	EDAPR	<u>3 E</u> 2 8 1995
Well Registration No. 55- <u>645881</u>	File No. D	s(4-13)	130 AB	(If known)
H+J SHUNWAY FARMS	SHIRL JESS	ћУ А- <u>КС-</u>	ALDRIC	och
PRINT Previous Owner's Name	PRINT Ne	ew Owner's	Name	
<u>1140 К. LINDA LANK</u> Mailing Address	POB Mailing Ad	<u>OX 190</u> ddress		
CHANDLER AZ 85775 City State Zip	KEARN	17	AZ	85237
City State Zip	City	•	State	Zip
	602	- 918-1	9108	
Telephone	Telephone		~	\wedge
Date <u>4.25-95</u> Signature of Previous/New Well Owner.	Des	ne	<u>, CI</u>	dig
DWR-55-71-8/94(Rev)	$\overline{\mathcal{O}}$			

500 North Third Street, Phoenix, Arizona 85004 Telephone (602) 417-2470 Fax (602) 417-2422



November 1, 2000

A J DONELSON MORROW BOX 666 KEARNY AZ 85237

Re: Denial of Notice of Intention to Drill Well Number 55-615338

Dear APPLICANT:

The Department of Water Resources notified you by letter on AUGUST 8, 2000 that your application to drill Well Number 55-615338 was incomplete. Pursuant to Arizona Revised Statutes (A.R.S.) § 41-1074(B), a list of the specific deficiencies preventing your application from being complete was provided to you in that letter. The completeness review time frame was suspended by the AUGUST 8, 2000 incomplete letter, and you were given sixty (60) days within which to provide the requested information. Our records indicate that you did not do so.

Therefore, pursuant to Arizona Administrative Code R12-15-401, the Department hereby denies your application.

The Departments decision to deny your application is an appealable agency action. In order to appeal this decision, you must request an appeal within thirty (30) days from receipt of this letter. A summary of the appeals process and appeal form is enclosed should you wish to pursue this option.

Alternatively, you may submit a new Notice of Intention for authority to drill at this particular location. To expedite the process, please include the information missing in your original Notice of Intention to Drill.

Should you have any questions, please contact the Department of Water Resources at (602) 417-2470.

Sincerely,

guilas

Jèannie Aguilar Water Resource Technician

500 North Third Street, Phoenix, Arizona 85004 Telephone (602) 417-2470 Fax (602) 417-2422



August 8, 2000

A J DONELSON MORROW BOX 666 KEARNY AZ 85237

Assigned Referenced Number: 55-615338

PLEASE RETURN ALL PAPERS

Dear Applicant:

The Department of Water Resources recently received your Notice of Intent to **Drill, Deepen**, **Replace, or Modify A Well**. However, our review indicates that the filing(s) is incomplete under the Groundwater Management Act for the following reason(s):

(A) Landowner Info. Incomplete:

(C) County not Given:
(D) Book, Map, Parcel Incorrect:
(E) Number of Acres Not Given:
(F) Legal Description Incomplete:
Incomplete Quarter Sections
Incomplete/Incorrect Section
Incomplete/Incorrect Township
Incomplete/Incorrect Range
(G) Recommendation Not Selected:
(H) Date Of Approval Not Given:
(1) Well owner Info. Incomplete:
(2) Action Requested (check one):
(3) Starting Date Not Given:
(4) Casing To Be Used (answer all):
(5) Design Capacity of Pump :
(6) Lessee Info. Incomplete:
(7) Primary Water Use Not Given:
(8) Other Water Uses Not Given:

(9) Place of Use Incomplete (refer to "F"):	
(10) Type of Well (check one):	
(11) Select One (define "other"):	
(12) Select "Yes" or "No":	
(13) Incomplete Driller Information:	
(14) Printed Name/Title Not Given:	
(15) Incorrect/Unauthorized Signature:	
Requires Current Forms:	
Please Refer to the Attached Letter:	
Requires \$10.00 Filing Fee:	
•	

Other Reason(s):			
·····	. <u>.</u>	•	
Initials			

In accordance with A.R.S § 45-596; Paragraph D, this application is being returned as a "statement of determination", requesting information necessary to make it correct and complete. If the necessary information is not received by the Department within sixty (60) days, the application may be denied. You would then have to re-initiate the N.O.I. process to receive a drilling authority for this location. If you have any questions, please contact the Groundwater Management Support Section at (602) 417-2470. ATTACH THIS CHECK LIST WHEN RESUBMITTING THE COMPLETED NOTICE OF INTENT AND RETURN TO BOX 458, PHOENIX, ARIZONA 85004-3003. YOU MAY ALSO CONTACT YOUR DRILLER OR COUNTY ASSESSORS OFFICE FOR ASSISTANCE PERTAINING TO THE NECESSARY INFORMATION THAT IS REQUIRED TO COMPLETE YOUR APPLICATION.

Groundwater Management Support Section 500 North Third Street, Phoenix, Arizona 85004 Telephone 602 417-2470 Fax 602 417-2422 August 8, 2000



JANE DEE HULL Governor

RITA PEARSON MAGUIRE Director

A.J. Donelson Morrow Box 666 Kearny, AZ 85237

RE: Well Registration 55-615338

Well File D (4-13) 30 ABA

Dear Mr. Morrow:

Your application to deepen an exempt well was received again on August 2, 2000. The Department has determined that it is still incomplete and incorrect. Because the land on which you wish to construct/deepen the well is owned by the Arizona State Land Department, you must provide a letter from that agency authorizing construction of the well. To date, the Arizona State Land Department is unaware of any application from a lessee to deepen a well on Section 30. They consider deepening a well to constitute construction of an improvement, and they must be notified.

According to our records, the well, 55-615338, is owned by the Arizona State Land Department. If you wish to change ownership of this improvement, you should file a Change of Ownership form (attached) and get their permission.

We still need to know what kind of casing you will be using in the well. You have indicated on your application that you propose to place PVC casing in the well below the surface to an apparent total depth of 300 feet. Even if you are deepening a well, the well construction standards specify steel casing to at least 20 feet below the surface. If you wish to construct the well with materials different from the standards, you must request a variance in writing. Your driller can help you with the variance request.

In accordance with A.R.S. § 45-596.D, this application is being returned to you requesting information necessary to make it complete and correct. If the necessary information is not received by the Department within sixty (60) days, the application may be denied. You would then have to re-initiate the Notice of Intent to Drill process to receive a drilling authority for this location.

1

If you have any questions, please call the Groundwater Management Support Section at 602-417-2470. Thank you for your cooperation.

Sincerely,

i

Andarry Na

.

Alan R. Dulaney

attachments

GROUN -MAIL TO: 1 FOR MORE II	ONA DEPARTMENT OF WATER RESOUR DWATER MANAGEMENT SUPPORT SE P. O. BOX 458, PHOENIX, ARIZONA 85 NFORMATION CALL: MONICA ORTIZ 66 TION TO DRILL, DEEPEN, REPLACE OF	CTION 001-0458 02-417-2470 OLINDWATER MGT
PROPOSED WELL (LISTED BELOW) WILL BE US APPLICABLE COUNTY OR LOCAL HEALTH AUT	COUNTY ASSESSOR'S PARCEL ID INFORMATION: DEEEEBOOKMAPPARCEL# OF ACRI	LAND 20 OR FEWER ACRES, THE X BEFORE SUBMISSION TO THE COUNTY ASSESSOR'S OFFICE. A285237 STATE ZP OFFICIAL SEAL OR
F. $\frac{NE}{10AC}$ = $\frac{NW}{40AC}$ = $\frac{NE}{160AC}$ = $\frac{NE}{COUNTY}$ of COUNTY OF COUN	TOWNSHIP 4 NS RANGE 13 EW R LOCAL AUTHORITY ENDORSEMENT ORMATION TO MAKE A DETERMINATION; VARIA	NCE REQUIRED (EXPLANATION ATTACHED)
1. OWNER OF WELL: A.Z. State Land Dest. NAME CURRENT MAILING ADDRESS CITY STATE CURRENT MAILING ADDRESS ORIT DEEPEN 2. ACTION REQUESTED: DEEPEN DRILL NEW WELL DEEPEN MODIFY REPLACE WELL REGISTRATION NO 55- C/5 3 3 % FOR A REPLACEMENT WELL PROVIDE: MAX. CAPACITY OF THE ORIGINAL WELL MAX. CAPACITY OF THE ORIGINAL WELL: FEET 3. CONSTRUCTION WILL START ABOUT: MONTH MONTH COLT; YEAR JUAMETER: C DEPTH: JUAMETER: C DEPTH: JOWNHOLE CASING: DIAMETER: COLT: JUAMETER: C DEPTH: COLT: JUAMETER:	6. LESSEE OF LAND OF WELL SITE: <u>A.J. Dorugon MORROW</u> NAME Rauch Boy 6666 CURRENT MAILING ADDRESS <u>Karmy A 2. 85237</u> CITY STATE ZIP TELEPHONE: <u>520 363 5232</u> 7. PRINCIPAL USE OF WATER: (BE SPECIFIC) <u>2 Cattle Armena</u> 8. OTHER USES OF WATER: (BE SPECIFIC). <u>MORROW</u> REGISTRATION NO. 55- DATE FILED FILE NO. AMA/INA W/S S/B PROCESSED BY DATE MAILED	9. PLACE OF USE GLEGAL DESCRIPTION OF LANDI: <u>AVE '4 AVW '4 AVE</u> '4 SECTION <u>3</u> (10AC 40AC 160AC TWNSHP <u>4 NS</u> RNG <u>3 pw</u> 10. TYPE OF WELL (CHECK ONE): EXEMPT <u>NON-EXEMPT</u> 11. CHECK ONE: RESIDENTIAL <u>STOCKWATER</u> 12. IS THE PROPOSED WELLSITE WITHIN 100 FEET OF A SEPTIC TANK SYSTEM, SEWER DISPOSAL AREA, LANDFILL, HAZARDOUS MATERIALS OR PETROLEUM STORAGE AREAS AND TANKS? YES <u>NO</u> 13. DRILLING FIRM: <u>160 4 Codar Are</u> . MAILING ADDRESS <u>AVE AND ADDRESS</u> <u>160 4 Codar Are</u> . MAILING ADDRESS <u>160 701 0031</u> TELEPHONE NO. <u>369</u> DWR LICENSE NUMBER <u>C-5 3</u> ROC LICENSE CATEGORY

I STATE THAT THIS NOTICE IS FILED IN COMPLIANCE WITH A.R.S. § 45-5%, IS COMPLETE AND CORRECT TO THE BEST OF MY KNOWLEDGE AND BELIEF AND THAT I UNDERSTAND THE LIMITATIONS AND CONDITIONS SET FORTH ON THE REVERSE SIDE OF THIS FORM.

owner/manager	A Dramond Rauch	Coffondom DV	Jorow	29 mby 2	000
14. TYPE OR PRINT NAME AND TITLE	15. SIGNATURE OF LA	NDOWNER/LESSEE OF WELLSITE		OK. DATE	
		6			

DWR 55-40 (REV 9/99)

Dear Mr. Delaney, Dear Mr. Delaney, Dear Mr. Delaney, Delaney, Thankyon for your letter offune 23. Since A sent you my application for a new well, our thinking has changed. It now appears a better more would be to dapen well # 55-615338. At is now 94' deep with an s" steel casing. We would propose to go down inside this casing to a maximum depth of 300ft. Hope-Jully we will find more waterdown there. Currently we are setting 200gal. per day pumped with a solar panel and low volumn pump-not enough. When I bought the A Diamond Kanch from Jesse Aldridge at was my understanding that I was the owner of

The improvements (fences, carrals, wells, windmills, etc.) made on State Land. If This is not the case and I need to make application to the State Land Board, please advise by calling 505-4669403 or sending me a letter of Gen. Del., Larmy, N.M. 87540 where I will be until Sept. 12 Down Thank you Sincerely, Don Monor

	EPARTMENT OF WATER RESOURCES North Third Street, Phoenix, Arizona 85004 Telephone (602) 417-2470 Fax (602) 417-2422	$\left \right $
/-J2612 312 668	June 23, 2000 D E B V E M M G \sim 2 2000	1
A J DONELSON MORROW BOX 666 KEARNY AZ 85237	GROUNDWATER MGT	
Assigned Referenced Number: 55	PLEASE RETURN	

Dear Applicant:

The Department of Water Resources recently received your Notice of Intent to **Drill, Deepen, Replace, or Modify A Well**. However, our review indicates that the filing(s) is incomplete under the Groundwater Management Act for the following reason(s):

(A) Landowner Info. Incomplete:	(9) Place of Use Incomplete (refer to "F"):
(C) County not Given:	(10) Type of Well (check one):
(D) Book, Map, Parcel Incorrect:	(11) Select One (define "other"):
(E) Number of Acres Not Given:	(12) Select "Yes" or "No":
(F) Legal Description Incomplete:	(13) Incomplete Driller Information:
Incomplete Quarter Sections	(14) Printed Name/Title Not Given:
Incomplete/Incorrect Section	(15) Incorrect/Unauthorized Signature:
Incomplete/Incorrect Township	Requires Current Forms:
Incomplete/Incorrect Range	Please Refer to the Attached Letter:
(G) Recommendation Not Selected:	Requires \$10.00 Filing Fee:
(H) Date Of Approval Not Given:	
(1) Well owner Info. Incomplete:	
(2) Action Requested (check one):	Other Reason(s):
(3) Starting Date Not Given:	
(4) Casing To Be Used (answer all):	
(5) Design Capacity of Pump :	
(6) Lessee Info. Incomplete:	
(7) Primary Water Use Not Given:	· · · · · · · · · · · · · · · · · · ·
(8) Other Water Uses Not Given:	
	Initials 4T

In accordance with A.R.S § 45-596; Paragraph D, this application is being returned as a "statement of determination", requesting information necessary to make it correct and complete. If the necessary information is not received by the Department within sixty (60) days, the application may be denied. You would then have to re-initiate the N.O.I. process to receive a drilling authority for this location. If you have any questions, please contact the Groundwater Management Support Section at (602) 417-2470. ATTACH THIS CHECK LIST WHEN RESUBMITTING THE COMPLETED NOTICE OF INTENT AND RETURN TO BOX 458, PHOENIX, ARIZONA 85004-3003. YOU MAY ALSO CONTACT YOUR DRILLER OR COUNTY * ASSESSORS OFFICE FOR ASSISTANCE PERTAINING TO THE NECESSARY INFORMATION THAT IS REQUIRED TO COMPLETE YOUR APPLICATION.


Groundwater Management Support Section 500 North Third Street, Phoenix, Arizona 85004 Telephone 602 417-2470 Fax 602 417-2422 June 22, 2000



JANE DEE HULL Governor

RITA PEARSON MAGUIRE Director

A.J. Donelson Morrow Box 666 Kearny, AZ 85237



RE: Well File D (4-13) 30 ABA

Dear Mr. Morrow:

Your application to drill an exempt well was received again on June 15, 2000. The Department has determined that it is incomplete and incorrect. First, you did not enclose the required \$10.00 fee. If the land on which you wish to construct the well is owned by the Arizona State Land Department, which it appears to be, you must provide a letter from that agency authorizing construction of the well. To date, the Arizona State Land Department is unaware of any application from a lessee to construct a well on Section 30. If the land on which you wish to construct the well is privately owned by another person, the landowner must sign the application. Also, if the land is in private ownership, you must provide the book map and parcel number from the Pinal County Tax Assessor's Office where the proposed well is to be located, plus the exact size of that parcel. If the parcel is 20 acres or less in size, and any of the water is to be used for domestic purposes, you must provide a site plan drawing to scale showing the locations of the proposed well, the septic system, all other structures, and the lot lines, and the drawing must demonstrate at least 100 feet of separation between the well and the septic system, and Pinal County must endorse the application.

We need to know what kind of casing you will be using in the well. You have indicated on your application that you propose to place PVC casing in the well below the surface to an apparent total depth of 300 feet. The well construction standards specify steel casing to at least 20 feet below the surface. If you wish to construct the well with materials different from the standards, you must request a variance in writing. Your driller can help you with the variance request.

In item 2 you have indicated that this will be a new well, but you have also shown two wells that you want to replace. In our records you are not listed as the well owner of either well. One well, 55-645881, is owned by a Jesse Aldridge. The other well, 55-615338, is owned by the Arizona State Land Department. We strongly recommend that you abandon the older wells near the proposed wells in order to keep contamination from entering the aquifer through those older wells. I have enclosed abandonment forms in case you would like to abandon the two older wells.

In accordance with A.R.S. § 45-596.D, this application is being returned to you requesting information necessary to make it complete and correct. If the necessary information is not received by the Department within sixty (60) days, the application may be denied. You would then have to re-initiate the Notice of Intent to Drill process to receive a drilling authority for this location.

If you have any questions, please call the Groundwater Management Support Section at 602-417-2470. Thank you for your cooperation.

Sincerely,

R Inlow Na

Alan R. Dulaney

attachments

ß \mathbb{N} **AUG** = 2 2000 GROUND

ARIZONA DEPARTMENT OF WATER RESOURCES WELL REPORT

Quad	<u>Town</u>	<u>Range</u>	<u>Sect</u>	<u>Q160</u>	<u>Q40</u>	<u>Q10</u>	<u>Reg No.</u>	Full Name	<u>City</u>	Well <u>Depth</u>	Case <u>Depth</u>	Case <u>Diameter</u>		Pump <u>(GPM)</u>	Drill <u>Date</u>	Drill <u>Lic No</u>		Wtr- <u>shed</u>	Log <u>CRT</u>
D	4.0	13.0	30	A	в	Α	645881	ALDRIDGE, JESSE, PO BOX 190	KEARNY, AZ 85237	70.00	0.00	0.00	20.00	0.00	12/31/191	8 0	J	15	
D	4.0	13.0	30	A	в	A	615338	AZ STATE LAND DEPT, 1616 W ADAMS	PHOENIX, AZ 85007	94.00	0.00	8.00	70.00	0.00	12/31/198	64 0	J	15	
ſĊ	<i>c</i>	<u>)</u>	61						End Of Report										

	<u> </u>	5
22	-	Z
Ŵ		E
	N	A
<u>rico</u>	ģ	N
es	99	Z
പ്പ	-	B
	r=	GR

• •• •

500 North Third Street, Phoenix, Arizona 85004 Telephone (602) 417-2470 Fax (602) 417-2422

June 23, 2000

A J DONELSON MORROW **BOX 666 KEARNY AZ 85237**

Assigned Referenced Number: 55-

(2) Action Requested (check one): (3) Starting Date Not Given: (4) Casing To Be Used (answer all): (5) Design Capacity of Pump :

(8) Other Water Uses Not Given:

Dear Applicant:

The Department of Water Resources recently received your Notice of Intent to Drill, Deepen, Replace, or Modify A Well. However, our review indicates that the filing(s) is incomplete under the Groundwater Management Act for the following reason(s):

(A) Landowner Info. Incomplete:	(9) Place of Use Incomplete (refer to "F"):
(C) County not Given:	(10) Type of Well (check one):
(D) Book, Map, Parcel Incorrect:	(11) Select One (define "other"):
(E) Number of Acres Not Given:	(12) Select "Yes" or "No":
(F) Legal Description Incomplete:	(13) Incomplete Driller Information:
Incomplete Quarter Sections	(14) Printed Name/Title Not Given:
Incomplete/Incorrect Section	(15) Incorrect/Unauthorized Signature:
Incomplete/Incorrect Township	Requires Current Forms:
Incomplete/Incorrect Range	Please Refer to the Attached Letter:
(G) Recommendation Not Selected:	Requires \$10.00 Filing Fee:
(H) Date Of Approval Not Given:	, in the second s
(1) Well owner Info. Incomplete:	

	(11) Select One (define "other"):	
	(12) Select "Yes" or "No":	
	(13) Incomplete Driller Information:	
	(14) Printed Name/Title Not Given:	
	(15) Incorrect/Unauthorized Signature:	
I	Requires Current Forms:	
	Please Refer to the Attached Letter:	<u> </u>
	Requires \$10.00 Filing Fee:	<u> </u>
	Other Decemarica)	
	Other Reason(s):	
		<u> </u>

(6) Lessee Info. Incomplete: (7) Primary Water Use Not Given:

Initials	T

In accordance with A.R.S § 45-596; Paragraph D, this application is being returned as a "statement of determination", requesting information necessary to make it correct and complete. If the necessary information is not received by the Department within sixty (60) days, the application may be denied. You would then have to re-initiate the N.O.I. process to receive a drilling authority for this location. If you have any questions, please contact the Groundwater Management Support Section at (602) 417-2470. ATTACH THIS CHECK LIST WHEN RESUBMITTING THE COMPLETED NOTICE OF INTENT AND RETURN TO BOX 458, PHOENIX, ARIZONA 85004-3003. YOU MAY ALSO CONTACT YOUR DRILLER OR COUNTY ASSESSORS OFFICE FOR ASSISTANCE PERTAINING TO THE NECESSARY INFORMATION THAT IS **REOUIRED TO COMPLETE YOUR APPLICATION.**

PLEASE RETURN **ALL PAPERS**

Groundwater Management Support Section 500 North Third Street, Phoenix, Arizona 85004 Telephone 602 417-2470 Fax 602 417-2422 June 22, 2000



JANE DEE HULL Governor

RITA PEARSON MAGUIRE Director

A.J. Donelson Morrow Box 666 Kearny, AZ 85237

RE: Well File D (4-13) 30 ABA

Dear Mr. Morrow:

Your application to drill an exempt well was received again on June 15, 2000. The Department has determined that it is incomplete and incorrect. First, you did not enclose the required \$10.00 fee. If the land on which you wish to construct the well is owned by the Arizona State Land Department, which it appears to be, you must provide a letter from that agency authorizing construction of the well. To date, the Arizona State Land Department is unaware of any application from a lessee to construct a well on Section 30. If the land on which you wish to construct the well is privately owned by another person, the landowner must sign the application. Also, if the land is in private ownership, you must provide the book map and parcel number from the Pinal County Tax Assessor's Office where the proposed well is to be located, plus the exact size of that parcel. If the parcel is 20 acres or less in size, and any of the water is to be used for domestic purposes, you must provide a site plan drawing to scale showing the locations of the proposed well, the septic system, all other structures, and the lot lines, and the drawing must demonstrate at least 100 feet of separation between the well and the septic system, and Pinal County must endorse the application.

We need to know what kind of casing you will be using in the well. You have indicated on your application that you propose to place PVC casing in the well below the surface to an apparent total depth of 300 feet. The well construction standards specify steel casing to at least 20 feet below the surface. If you wish to construct the well with materials different from the standards, you must request a variance in writing. Your driller can help you with the variance request.

In item 2 you have indicated that this will be a new well, but you have also shown two wells that you want to replace. In our records you are not listed as the well owner of either well. One well, 55-645881, is owned by a Jesse Aldridge. The other well, 55-615338, is owned by the Arizona State Land Department. We strongly recommend that you abandon the older wells near the proposed wells in order to keep contamination from entering the aquifer through those older wells. I have enclosed abandonment forms in case you would like to abandon the two older wells.

In accordance with A.R.S. § 45-596.D, this application is being returned to you requesting information necessary to make it complete and correct. If the necessary information is not received by the Department within sixty (60) days, the application may be denied. You would then have to re-initiate the Notice of Intent to Drill process to receive a drilling authority for this location.

If you have any questions, please call the Groundwater Management Support Section at 602-417-2470. Thank you for your cooperation.

Sincerely,

Ala Randoney

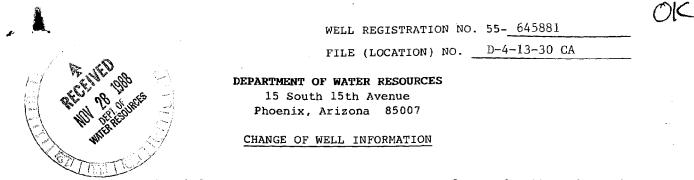
Alan R. Dulaney

attachments

ARIZONA DEPARTMENT OF WATER RESOURO GROUNDWATER MANAGEMENT SUPPORT SEC MAIL TO: P. O. BOX 458, PHOENIX, ARIZONA 8500 FOR MORE INFORMATION CALL: MONICA ORTIZ 602 NOTICE OF INTENTION TO DRILL, DEEPEN, REPLACE OR M	TION UU JUN 5 2000 C
PLEASE COMPLETE ALL ITEMS IN THE BOX BELOW DOWN TO COUNTY OR LOCAL AUTHORI PROPOSED WELL (LISTED BELOW) WILL BE USED FOR DOMESTIC PURPOSES ON A PARCEL OF APPLICABLE COUNTY OR LOCAL HEALTH AUTHORITY MUST ENDORSE ALL ITEMS IN THE BO DEPARTMENT OF WATER RESOURCES. ITEMS C, D, E, AND F MAY BE AVAILABLE FROM YOUR	F LAND 20 OR FEWER ACRES, THE DX BEFORE SUBMISSION TO THE
A. J. Donelson MORRow Box 666 Kearny, AZ_ 85237 LANDOWNER'S NAME CURRENT MAILING ADDRESS CITY	STATE ZIP
B. TELEPHONE NO. 500 363 5232 COUNTY ASSESSOR'S PARCEL ID INFORMATION: 50 5 466 9403 C. WELL LOCATED IN Prince COUNTY D. E. BOOK MAP PARCEL # OF ACT	OFFICIAL SEAL OR RES STAMP
WELL/LAND LOCATION (MUST BE COMPLETED AS REQUESTED): F NE_{4} $N = 1000$ for the section 30 township 4 ng range 13 few LOCAL AUTHORITY ENDORSEMENT CHECK ONE:	
G. RECOMMEND APPROVAL; INSUFFICIENT INFORMATION TO MAKE A DETERMINATION; VARL H. DATE AUTHORIZED SIGNATURE	ANCE REQUIRED (EXPLANATION ATTACHED)
1. OWNER OF WELL: A.J. Donelan Merror 6. LESSEE OF LAND OF WELLSITE: # NAME Same Same same # CURRENT MAILING ADDRESS Same Same Same # CITY STATE ZIP CURRENT MAILING ADDRESS ZIP TELEPHONE NUMBER Same Same State ZIP State Same Same State ZIP 2. ACTION REQUESTED: DEEPEN 7. PRINCIPAL USE OF WATER: (BE SPECIFIC) MODIFY REPLACE Max Same Same Well REGISTRATION NO 55- GAS 358 Same Same Same FOR A REPLACEMENT WELL PROVIDE: Same	9. PLACE OF USE (LEGAL DESCRIPTION OF LAND): <u>NE 44 NW 44 NE 44 SECTION 30</u> 10AC 40AC 160AC TWNSHP <u>4 NS</u> RNG <u>13</u> <u>BW</u> 10. TYPE OF WELL (CHECK ONE): EXEMPT <u>NON-EXEMPT</u> 11. CHECK ONE: RESIDENTIAL STOCKWATER <u></u> 12. IS THE PROPOSED WELLSITE WITHIN 100 FREET OF A SEPTIC TANK SYSTEM, SEWER DISPOSAL AREA, LANDFILL, HAZARDOUS MATERIALS OR PETROLEUM STORAGE AREAS AND TANKS? YES <u>NO</u> <u>V</u>
DISTANCE FROM THE ORIGINAL WELL: FOR DEPARTMENT USE ONLY 7.5 FEET 3. CONSTRUCTION WILL START ABOUT: DATE FILED MONTHYEAR_2000 FILE NO. D(4-(3) 30 (ACA) 4. TYPE OF CASING FOR PROPOSED WELL: SURFACE CASING: 9. CC W/S DIAMETER: SUPTH: 3. CONSTRUCTION WILL START ABOUT: MAAINA MONTHYEAR_2000 AMAAINA 4. TYPE OF CASING FOR PROPOSED WELL: W/S SURFACE CASING: PVC DIAMETER: S''* DEPTH: 3. COOLET PROCESSED BY DOWNHOLE CASING: DEPTH: 3. COOLET MO	13. DRILLING FIRM: <u>T</u> <u>DUNGAN</u> <u>Dr. //ingCz</u> NAME <u>100 Y</u> <u>CodAn</u> <u>Aue</u> MAILING ADDRESS <u>MI AMI</u> , <u>Hz</u> <u>85539</u> CITY <u>800-701-003</u> TELEPHONE NO. <u>3169</u> DWR LICENSE NUMBER C-53
5. DESIGN PUMP CAPACITY: Scal. Min_GALLONS PER MINUTE ISTATE THAT THIS NOTICE IS FILED IN COMPLIANCE WITH A P. S. 845-596 IS COMPLETE AND CORRECT TO THE REST OF	ROC LICENSE CATEGORY
ISTATE THAT THIS NOTICE IS FILED IN COMPLANCE WITH A.R.S. § 45-596, IS COMPLETE AND CORRECT TO THE BEST OF THE LIMITATIONS AND CONDITIONS SET FORTH ON THE REVERSE SIDE OF THIS FORM.	- 14 Jun 2000

1

55-40 (RE4 5/55)



I request the following information be changed against the referenced well registration number:

· · · · · · · · · · · · · · · · · · ·				
ate	. 19			
	,	Signatu	re of Well Owner	
	STATEMENT OF	CHANGE OF WELL	OWNERSHIP	
. Harvey C. Shumway - H	<u>& J Shumway Far</u>	<u>ms</u> , stat	e t en i energ e	CT 2 199
new) owner of the well (in the second se	
'ownship_4N • Range_1	<u>3E</u> Section_3(<u>) </u>	kkk	
Registration #55645881	·	File No	-13-30 CA ABA	
United Bank of Sterling		<u>H & J Shumway</u>	Farms	•
revious Owner		New Owner (PR	INT NAME)	.1
	v	H+J Shin	any farme by	Nanaka
	~	New Owner (SI	GNATURE)	
P.O. Box 1592		<u>1140 East Lir</u>	da Lane	
Address		Address		
Sterling, Colorado	80751	Chandler	Arizona	85225
blelling, outorado		City		

<u>NOTE</u>: ARS \$45-593 requires that the begaliment be notified of change of well ownership and that the well owner is required to keep the Department's Well Registration records current and accurate. Well data and ownership changes must be submitted within <u>30 days</u> after changes take place.

NOTE: SAVE THIS FORM TO REPORT FUTURE CHANGES IN OWNERSHIP OR WELL DATA SUCH AS PUMP CAPACITY, ETC.

DWR-55-51-7/88

10M7 mons Buy 666 Kearny Az 85237 Alan Dalaney A2. Dept of Water Res 500 No. 320 St. ŝ 3 5 NATER M 8 2000 6 hoenix, Az. 85004 Re: well 55-615338 Well jile D (4-13) 30 ABA 15 Jg=4. 2000 DIAMOND RANCH Dear Mr. Dulaney, A have contacted Mp. Cynthia Stefanovic MAZ State Land Dest. and form making opplication to deepen well # 55-615338. Their of serval may take as long as 2 mo. To review. When I hear from them A with be back in contact. Thank yor, ap. Donelson Morrow **"**著新生活的现在。

3. s							
Arizona Department of Wate Water Management Division P.O. Box 36020, Phoenix, AZ (602) 771-8627 • (602) 771-86 • www.azwater.gov •	Pump Installation Completion Report						
 Review instructions prior to completing The registered well owner should file the following installation of pump equipme 	his report with the l	Department	within 30 2 2013	days	WELL	NUMBER REGISTRATIO	
** PLEASE PRINT CLEARLY **				1			
SECTION 1. REGISTRY INFORMATION							
Well Owner FULL NAME OF COMPANY, ORGANIZATION, OR INDIVID ARIZONA STRIE LANC	UAL DEPT.	Location WELL LOCAT	ION ADDRES				
MAILING ADDRESS			13E	30	SE 1/4	40 ACRE N 6 1/4	10 ACRE SE 1/4
PHOEALEX AZ 85	5007	воок	ESSOR'S PA	RCEL ID NUN MAP	IBER (MOST F	RECENT)	
CONTACT PERSON NAME AND TITLE BUB HARDINE: ASLD WATER	RIGHTS SECTON	COUNTY WH	ERE WELL IS	LOCATED		L	
602-542-2692		PER	VAL				
SECTION 2. EQUIPMENT INSTALLED		Pitless A		ICTIONS FOR	R DEFINITION)		
Pump Type		Was a pitl				es	
CHECK ONE	a lenge meteren mennez not orrenez.				🗌 N	-	
Air Lift Rotary		IF YES, DEPT	H BELOW GF	OUND LEVEL	_ THE DEVICE	WAS INSTALI	_ED Feet
Bucket Submersit	ble	Power Ty	pe		A THUR AND A PAR	Straight martin	
Centrifugal Turbine	······································	CHECK ONE			· —		
☐ Jet ☐ Other (plea	ise specnyj.	🗌 Electri	Engine c Motor ne Engine		Windr	al Gas nill (please spe <i>Pow ER</i>	
		HORSE POW	ER RATING O	F MOTOR		·····	
25'	Gallons Per Minute						
DATE WELL TESTED C STATIC WATER LEVEL (A) $2OS$ Feet Below Land Surface C PUMPING WATER LEVEL (B) 640 640 Feet Below Land Surface DRAWDOWN [(B) - (A)] 440 Feet Below Land Surface C TEST PUMPING RATE C $2OS$ Gallons Per Minute DURATION OF PUMP TEST (Minimum 4 Hours) Hours TOTAL PUMPING LIFT 640 FOR FLOWING WELL, Feet	Method of Dischar	– Stopwatc Lift		CHECK ONE Air Li Electi	ne ric Measur	ing Water ing Line (S ecify):	
MEASURED SHUT IN HEAD	······						
I HEREBY CERTIFY that the above statements SIGNATURE OF WELL OWNER	are true to the best of	of my knowle	dge and be	lief accord	Ing to A.R.S		
	1/1		u			-72-	7013
DWR 55-56 (REVISED 06/2010) Page 1 of 1							

ARIZONA STATE **E M** LAND DEPARTMENT

Janice K. Brewer Governor

Vanessa P. Hickman State Land Commissioner

November 27, 2013

Arizona Department of Water Resources Water Management Division P.O. Box 36020 Phoenix, AZ 85067-6020

Dear ADWR Staff:

Enclosed is the "Pump Installation Completion Report" for ADWR Well Registration No. 55-221504.

If you have any questions, please contact me at (602) 542-2672.

Sincerely,

Bob Harding

Hydrologist Water Rights Section Natural Resources Division Arizona State Land Department

RH: pcr

Enclosure

Cc: Well File (55-221504) Lease File (05-3391) Read File

Serving Arizona's Schools and Public Institutions since 1915

Information Manage	oenix, Arizona 85067-3589	Well Driller Report							
 This report should be prepared of the standard should be prepared of the		d filed with the De	partment within	D(4-13) 30 WELL REGISTRATIO 55-22150 PERMIT NUMBER (1	N NUMBER) 4				
SECTION 1. DRILL	ING AUTHORIZATION								
Drilling Firm									
NAME		DWR LICENSE	NUMBER						
ADDRESS 360 W. INDUSTRIAL	& PUMP, INC.	530 TELEPHONE N	1460-00						
	DRIVE	928-636-42							
		FAX			-				
CHINO VALLEY, AZ	86323-9154								
SECTION 2. REGISTRY INF	ORMATION								
Well Owner		Location of							
FULL NAME OF COMPANY, ORGANIZATION O	RINDIVIDUAL	WELL LOCATION ADD	RESS (IF ANY)						
AVEN ASSOCIATES, LLC.		TOWNSHIP (N(S)) RANG	ELEWI SECTION 160	ACRE 40 ACRE	10 ACRE				
7400 N. ORACLE ROAD #131				1 114 NE 114	1 Sh 1/4				
CITY / STATE / ZIP		LATITUDE		GITUDE					
TU00001 AT 05704		0 , <u>"N</u> 0 , <u>"W</u>							
TUCSON, AZ 85704		Degrees Minutes Seconds Degrees Minutes Seconds METHOD OF LATITUDE / LONGITUDE (CHECK ONE) *GPS: Hand-Held *GPS: Hand-Held *GPS: Hand-Held							
CONTACT PERSON NAME AND TITLE		USGS Quad Map Conventional Survey SPS: Survey-Grade							
TELEPHONE NUMBER 520-797 1393	EAX	LAND SURFACE ELEV		Feet At	ove Sea Level				
WELL NAME (e.g., MW-1, PZ-3, Lot 25 Well, Sn	nith Well, etc.)	METHOD OF ELEVATION (CHECK ONE) *GPS: Hand-Held							
		USGS Quad Map Conventional Survey Srade							
			EOGRAPHIC COORDINATE DAT	L					
		NAD-83	Other (please specify):	,					
				PARCEL ID NUMBER					
		COUNTY	BOOK	MAP	PARCEL				
				0 0					
SECTION 3. WELL CONSTR	RUCTION DETAILS								
Drill Method	Method of Well De	evelopment	Method of Sealin	g at Reduction	n Points				
CHECK ONE	CHECK ONE		CHECK ONE						
	Airlift		⊠–None						
Air Rotary									
Dual Rotary									
Mud Rotary	Other (please	specify)	Other (pl	ease specify)					
Reverse Circulation									
Driven	3								
Jetted	Condition of Well		Construction Da						
Air Percussion / Odex Tu	bing CHECK ONE		DATE WELL CONSTRUCTION						
Other (please specify)	X Capped		EST. 4-20-2 DATE WELL CONSTRUCTION						
	Pump Installe	ed	DATE WELL CONSTRUCTION E_{st} . $5 - 2 - 2i$						
	· · · · · · · · · · · · · · · · · · ·		ILST. J-L-L	11-					

I state that this notice is filed in compliance with A.R.S. § 45-596 and is complete and correct to the best of my knowledge and belief.						
DRILLING FIRM	Drillings	Pump Inc.	SIGNATURE OF QUALIFYING PARTY	5/20/12		
		·				

DWR-55-55 (Revised 03/07/06) Page 1 of 4

Well Driller Report and Well Log

WELL REGISTRATION NUMBER 55-221504

SECTION 4. WELL CONSTRUCT	ON DESIGN (AS BUILT	 (attach additional page if needed) 	ed)
DEPTH OF BORING	Feet Below Land Surface	DEPTH OF COMPLETED WELL	Feet Below Land Surface

Water Level Information				and the second second	
STATIC WATER LEVEL	DATE MEASURED	TIME MEASURED	IF FLOWING WELL	, METHOD OF FLOW	REGULATION
Est 300 Feet Below Land Surface			□Valve	Other:	

2434464	Borehole							्।	nstalled Cas	ing								
	DEPTH FROM SURFACE							MA	TE	RIA	L TYPE (X)	PE	RF	<u> </u>	ATI(NC	TYPE (X)	
SURF			SUR	FACE	1					NE	AP .	EEN	ШЧЕ	e		SLOT SIZE		
FROM (feet)	TO (feet)	BOREHOLE DIAMETER (inches)	FROM (feet)	TO (feet)	OUTER DIAMETER (inches)	STEEL	PVC	ABS	IF OTHER TYPE; DESCRIBE	BLANK OR NONE	WIRE WRAP	SHUTTER SCREEN	MILLS KNIFE	SLOTTED	IF OTHER TYPE, DESCRIBE	IF ANY (inches)		
0	19	10"	-1	19	71	X				X								
19	1695'			_								ļ			None			
										-								
										ļ			ļ			· · · · · · · · · · · · · · · · · · ·		
						<u> </u>	ļ				ļ		ļ					
						ļ	ļ				ļ	ļ						
						ļ	_				 		ļ	-				
						ļ	ļ			-	ļ	ļ	ļ					
				<u> </u>		<u> </u>	<u> </u> .							L	<u> </u>	<u> </u>		

					130		Cilian		Installed Annular Material			
DEPTH	FROM						ANN	NUL	AR MATERIAL TYPE (X)			FILTER PACK
	FACE	-	Γ	<u>د</u> _	ЦЕ	BEN	ITON	ITE				
FROM (feet)	TO (feet)	NONE	CONCRETE	NEAT CEMENT OR CEMENT GROUT	CEMENT-BENTON GROUT	GROUT	CHIPS	PELLETS	IF OTHER TYPE OF ANNULAR MATERIAL, DESCRIBE	SAND	GRAVEL	SIZE
0	19			K								
			ľ									
			1			l -						
		-										
				<u> </u>								
				İ		 						
	<u> </u>				1		†					
					1							

		and Well Log	WELL REGIST 55- 22	RATION NUMBER								
SECTION 5. GEOLOGIC LOG OF WELL												
EPTH FF	OM SURFACE	DESCRIPTION		Check (X) every interval where water								
ROM (feet)	TO (feet)			was encountered								
0	1695	Granite Decomposed Granite										
	-											
		· ·										
			· · · ·									
				a constant of the state								
		i i i i i i i i i i i i i i i i i i i										
				· · ·								

LEGEND DIAMOND DRILL HOLE LOG Page 1 of 13. Contractor Del Rib Drilling Bearing ____ Project Peg Leg Well State/County AZ/Pinal Started 3-13-12 Logged By DMB Angle Vert Drill Type Versa - Drill Completed 4-11-12 Coordinates Total Depth 1700 ft Elevation _____ Hole PL-1 (Site C) Analyses NHok/Gppm) Gpm Description Milon Graphic Log Recovery Blank Areas as Interval clay silice fron c **Rock Type and Alteration** Mineralization LLD Notes Depth Run Core % Rec 0-10: Oracle Granite (Qtz Monz) \$2. 17 . t orange, weathered it limmitic wil clay in fractures 44 *2 $\rho\varepsilon_g$ 10-40: Oracle Granite (1) 20 Gray biotite stz monz w/ orange limba after py in fracture zones Fresh py on fractures starting incar so' 10 Base of ox new 40' 40-59: Porph Grandiorite (?) 55 40 Gray w/ small feld + grz phenos, plus abund biotife-some as shreddy aggregates (secondary 1) z-3% diss py 2 . e ** 5% 51 60 59-229: Q12 Monzonite (?) Gray w/ biotite and fiesh salman pink tispar, <1%, py miner epidote t. chlorite 969 80 3 near go': to cpy w/ 63 stz-epid alta ÷. pyrite increases to about 27 near 100, much of it is societed w/ biotite Also note abound grt below 100-some could be gtz verns (4 few chips of gtz i py by ser on fr's) 100 120 PEg 10 ÷. 140

LEGENO **DIAMOND DRILL HOLE LOG** Page 2 of 13 Bearing Project Contractor Started Logged By Angle State/County ____ Drill Type Completed Hole $P_{1}-1$ Coordinates Total Depth Elevation Analyses Description Recovery Graphic Log clay silics fron ox My a Assa Mar Sample **Rock Type and Alteration** Interval Mineralization Depth Notes Run Core % Rec *** All Quartz Monz. 11 18 p€g same as before 160 -Variable pyrite = 20,5% to 3% 180-T 200-1. Near 220'- start to see cont greenish servy alta, plus more chlor 220 <u>subile color-altin change</u> 2.29-280: Chloritic Orz Monz Pale greenish-gray, bio mossily altd to chlor, w/ some seric (from fracture zones?) 1-3%, diss py 4 9 2.40 15 18 1 p€ŋ Local zones w/ abund pick Kspar 10 N.C. 2.60 93 1 CTO AND 250

DIAMOND DRILL HOLE LOG LEGENU Page 3 of 13 Project Bearing Started Contractor State/County_ Logged By Angle Completed ____ Drill Type Hole PL-1 Coordinates Total Depth_ Elevation Analyses Recovery Graphic Log Description clay anica iron ox ANO ASSAY AGU Rock Type and Alteration Sample Interval. Notes Mineralization Depth Run Core % Rec 280 - 400: Quartz Monz ** Similar to 59'-229' Pinkish-gray, generally firsh w/ only minor chlor, about 1% py 300 pEg 320 Spot check W/Niton Mar 335'-chloritic chips W/Py 5 chloritic zone w/ higher sulfides plus tr ser, 334'-334' Q. 340 -2 30 pm Cu 18 360 380 pEg النہے۔ 18 - 18 میں کی 460 400 - 520: Chlorific Gtz Monz 5imilar to 229'-280' 37 420

x

55-221504

Proje State	ct /County _			Started	D] ed		OLE LOG	Bearing Angle					[[
Hole	<u>PL-1</u>		·····	Total De	pth	Elevation		Coordinates							
Rе	соv	ery		G	raphi	c Log	Des	cription		An	alys	es I 1Víi	107		
Depth	Run	Core	% Rec	Notes	clay silica tron o:	Mineralization	Rock Typ	pe and Alteration	Interv		Sample	And	Ag	Assa	
								/t greenish-gray, feld alta to pale olor, bio mostly all	weakly E						
		P€g					generally	<170 diss py						22	
1111	-														
80 1 1 1						• •		•							
20							520-600: (Similar to	Qtz Monz 260-400'			·				
40		P€g					Nearly un Chlortza bi	-altered w/ wkly 0, 21% pyrite							
									 				1	18	

					DI	AMOND DRILL HOL	E LO		E al	7	LEGEND	[]				
Project State/County Hole _ PL - 1.			Started Contractor Bearing Completed Drill Type Angle						Page <u>5</u> of <u>13</u> Logged By							
Re	со	very	,	Gr	aphi	c Log	1	Description	A	nalys	es Nito	- <u>-</u>				
Depth	Run	Core	% Rec	Notes	clay silica iron ox	Mineralization		Rock Type and Alteration	Interval	Sample	CU	Mo	Assay			
580		.⊥ p€g														
600				WL probably near 600' according to driller			6	ob-629: Chloritic Qtz Monz similar to 400'-520'			45					
620-		× ₩ 90 P ₩		At G35': 6 incl diffuse siled band Go" to CA (low angle)			6:	29 - 640: Granodiorite Porphyry SPOT CORE 635'-639': Dk gray gd por u/ small plag + bio phenos in gindmiss			<i>111</i> 51		47			
660	•						P N 3	SPOT CORE 635'-639': Dk gray gd por u/ small plag + bio phenos in gindinss if fn gr bio plus gtz(?); 3-5% diss iv (plus possible tr cpy?) Jarrow unlts of calcite + gtz-py of about .* 1, cA (calcite x-cuts gtz) One 1/1* gtz-py vein near 637, 50° to cA			47					

640 -760: Qt-z Monz generally fiesh, tr py

-

640-

660.

680-

p£g

LEGEND

DIAMOND DRILL HOLE LOG LEGEND Page 6 of 13 Project Bearing Started Contractor Logged By State/County ____ Angle Drill Type Completed _____ n Hole PL-1 Coordinates ____ Total Depth_ Elevation Analyses Recovery Description Graphic Log clay silica iron ox Cu Mo Losav **Rock Type and Alteration** Interval Sample Mineralization -54 Depth Notes Run Core % Rec Quartz Monz nearly un-altered except for minor chlor t epid 720 peg Switched to 8 74 tri-come bit at 730' 70 140 -18 -41 760 -760-775: Granodior Porphyry DK gray, minor chlor, bio-rich, about 170 pyrite, ser on some fi's × gdr * 39 米 775-790: Chloritic Otz Monz 55 780 <1% ry £€9 190-795 Gd Por 795-935: Granodiovite (1) 4 800 + Med gray, bio-rich, fractured w/ weak chlor-ser alter in fractures + c.17. diss py accessory magnetite common Lgd 820 Ŧ 4 possible zone of gtz verns, 830-890 (chips of gtz w/mmor py t ser) 43 4 38 lgło

221 LEGENO DIAMOND DRILL HOLE LOG Page 7 of 13 П Bearing Project Contractor Started_ Logged By_ Angle _____ Drill Type State/County_ Completed Coordinates . Hole PL-1 Total Depth Elevation Analyses <u>Niter</u> Description Graphic Log Recovery clay since hon ox Mo CU ASSO Cu Sample Interval **Rock Type and Alteration** Mineralization Core % Rec. Notes Depth Run 74 14. Granstiante-same as previous 81 60 Becomes increasingly fractured 4 subtle increase in subtides here 855 to about 1-275 Also note more grz units below \$30' (rough drilling) 76 860-Ŧ 89 870-890': sericite -clay-chlor =alteralimzone :,: /+ Lgd 66 and a start 880t 53 Ŧ 63 4 900 --0 69 е. 53 ÷ 4 920t 58 935-995; Chloritic Otz Monz. Greenish-gray w/ pirk Kspargrams, biotite plartly alta to chlorite, pale green scricite (?) in some plag. grains, × 190 diss py 1 10 1 940 -X 1 1 PEg 14 1 960 N 1 * × 19 980

~.3 **DIAMOND DRILL HOLE LOG** LEGEND Page 8 of 13 Project_ Bearing Started Contractor Logged By_ State/County Drill Type Angle Completed Hole PL-1 Coordinates. Total Depth Elevation Analyses Nithow Recovery Description Graphic Log cfay Siliça Von o MD ASSAV Cu Interval Sample **Rock Type and Alteration** Depth Run Core % Rec Notes Mineralization Prz Monz-pale greenish-gray, altd to chlor + ser; probably well-factured 118 1pEg 995 - 1007: Alafus Dike-grayish black w/ small olivene phenos plos hb phenos 1000 4-4-1007-1050: Chloritic Q1z Monz Similar to 935'-995' Partly alt 1 to chlor + pale green sericite ideal 27. oxidited ser-lim chips, 1007'-1015' Tr pyritc, minor epidate 1020 9€9 1035'-1047': about 2-570 chips of limbuilt serinite - could be cave but probably a deeply axidized flatture zone 1040 One 812 chip near 1045' w/ c.py + possible Mosz 36 +---1050 - 1286: Grandliprite 1060-Similar to 795'-935' Gray, bio-rich, bio portly alted to ragged -looking-chlor ~170 disc py 4 t L9d 1080limonite after py on a few fractures + 4 <u>,</u> 1100 + ÷ 4 4

DIAMOND DRILL HOLE LOG LEGENO Page 9 of 13 Project_ Bearing _____ Contractor Started Logged By ____ State/County_ Drill Type Angle _____ Completed _ D Hole PL- 1 Coordinates. Total Depth ____ Elevation _____ Graphic Log Analyses Recovery 1 Description Gu Assay **Rock Type and Alteration** Sample Interval Notes Mineralization Depth Run Core % Rec + Granadiovite -gray, weak chlovite alteration <1% pyrite one py-mag unit, noted hear 11351 4 1140-Lgd ÷ +29 1120-+ t + 1180-4 ۰. + Below 1200', becomes very fiesh w/ only tr py 4 1200-+ Lgd 1220--÷ ŧ 4 1240 -61 +

DIAMOND DRILL HOLE LOG LEGEND Page 10 of 13_ Project Started Bearing____ Contractor State/County Completed Logged By Drill Type Angle Hole PL-1 Total Depth Coordinates____ Elevation Recovery Analyses Graphic Log Description cley iron o CU Assay Depth Run Core % Rec Notes Mineralization **Rock Type and Alteration** Sample Interval ł 4 7 4 4-1280 -4 1286-1360: Lgd Granodiovite - pale green, alta to chior + serie ł 1300. 4 1308': possible change to peg (more Kspar) 1308'- : possible Zone of 4 pe gtz monz * 1320 4 + -÷ 1340-4 29 4 1360. 1360 - 1615: Quartz Monzonite Possibly course grained, w/ abund K feldspar, bib partly alra to PEg chlorize. 1380 trace pyrite, usually w/ biofile or magnetite

DIAMOND DRILL HOLE LOG LEGEND Page 11 of 13 Project Bearing Started Contractor Logged By _____ State/County Completed Angle Drill Type Hole Pl-1 Coordinates_ Total Depth___ Elevation Analyses Recovery Graphic Log Description 2010 1010 1010 Assay Depth Run Core Notes **Rock Type and Alteration** Interval Sample % Rec Mineralization Quartz Munzonite - as before 1420-PEg 1440 Abrupt increase in chlorite alteration near 1455', w/ about 10% pale Agreen servital chips 2.6 100 bearn shearing 1430 Acar 1755' Neur 1985'l increase in pole green sericite associated whether grey a 1480-1500-PEA one stapy walt wi pass si noted near 1510' SPOT CORE 1510'-1514' SPOT COKE 1510-10/1 Sheared /chloritized Oracle Gtz Manz altd to chlorite-carbonate w/local Millo-bxa texture. To very fine oliss py ft's wy st'siders at various angles: 45°, To's and 20° to CA Minor pale green set alth of plag grains 1510 15% core has rave cpy grains in homime fi's 1574 1520

Ar 184 M.

DIAMOND DRILL HOLE LOG LEGEND Page 12 of 13 m Project Started ____ Bearing _____ Contractor _____ State/County______ Hole____PL-_1 Logged By Completed _____ Drill Type Angle Ē. Coordinates Total Depth ____ Elevation_ Recovery Analyses Graphic Log Description clay silica (ron ox Assay Sample Interval **Rock Type and Alteration** Depth Run Core % Rec Notes Mineralization QUARZ MONZONAE-SAMILOR to Spot core 17 289 1560fractured, parily chloritized 1580-4 1600-Carter of weather increased Fracturing and Water flow below 1800' A Strager apple American y i p Tr cpy, 1810'-1620' 1610-1700: Quartz Monzonite Chlorite-Spricite Altered pale greenish w/ bio + play alted to chlor + ser ; variable py-averages about 0.5% 1620-Reite Stars and an an 16.40 pEg 22 1660. 1680

LEGEND DIAMOND DRILL HOLE LOG Page 13 of 13 Bearing____ Project Started Contractor Logged By ____ Angle_ State/County_____ Hole__PL-_1____ Drill Type Completed Coordinates _ Total Depth Elevation Analyses Graphic Log kara Santa S Santa S Santa S Santa S Description Recovery Assay _Mineralization_ Interval Sample Rock Type and Alteration -Depth----Run----Core----Notes_ %-Rec-÷ 36 ند نصر 1700-TD 1700'

programme a sector of a programme as a constraint when a sector of the sector of the sector of the sector of th

Stella A. Murillo

From: Sent: To: Cc: Subject: Attachments: John Bodenchuk <JBodenchuk@azland.gov> Thursday, June 20, 2013 9:52 AM Stella A. Murillo Robert Harding I found another one 55-221504 55-221504 ASLD.pdf

Stella:

I'm working on another confusing one. The lessee listed well 55-914122 (Aven Associates) (exploration well) which last year was applied to convert to stock well with new registration number given (55-221504) (Aven Associates). Aven Associates didn't have a lease but did have a Special Land Use Permit (SLUP)23-116168. The grazing lessee is G&H Cattle Co. lease number 05-3391.

Again, the well is located on State Land and is noted in the comments in the well registry but the registered owner is Aven Associates. If you could change ownership to ASLD and send me a screen print I'd appreciate it.

Thanks

John Bodenchuk Water Resource Specialist Arizona State Land Department Water Rights Section 1616 West Adams Street Phoenix, AZ 85007 602-542-2670 602-542-3507 (Fax) jbodenchuk@azland.gov

STATE LAND DEPARTMENT STATE OF ARIZONA

GRAZING LEASE

Lease No. 05-3391

THIS GRAZING LEASE is entered into by and between the State of Arizona "Lessor" by and through the Arizona State Land Department and

GREGG A. VINSON and HELEN B. VINSON, husband and wife, dba G & H LAND and CATTLE CO.

as "Lessee". In consideration of the payment of rent and of performance by the parties of each of the provisions set forth herein, the parties agree as follows:

ARTICLE 1 SUBJECT LAND

1.1 Lessor hereby leases to Lessee for the term, at the rent, and in accordance with the provisions set forth herein, the Subject Land described in Appendix A attached hereto ("Subject Land") for the uses and purposes specified in Article 4.

1.2 Lessee makes use of Subject Land "as is" and Lessor makes no express or implied warranties as to the physical condition of the Subject Land.

ARTICLE 2 <u>TERM</u>

2.1 The term of this Lease commences on <u>June 1, 2012</u>, and ends on <u>May 31, 2022</u>, unless terminated earlier as provided in this Lease.

ARTICLE 3 RENT

3.1 Lessee shall pay rent to Lessor for the use and occupancy of the Subject Land during the term of this Lease without offset or deduction and without notice or demand, as established, on an annual basis.

3.2 The annual base rent shall be set by Lessor in the manner established by law and paid in advance each year.

05-GRAZ 5/93 (REV. 8/2010)

». • STATE OF ARIZONA LAND DEPARTMENT 1616 W. ADAMS PHOENIX, AZ 85007

. .

۰.

RUN DATE: 30 May 2012 RUN TIME: 17:53 PM APPENDIX A PAGE: 1

KE-LEASE# 005-003391 AMENDMENT#: 0	-00-021 APPTYPE: RENEWAL		
LAND#	LEGAL DESCRIPTION	AUS	ACREAGE
04.0-S-13.0-E-10-11-031-1002	NENE S2NE S2	7.50	440.000
04.0-S-13.0-E-11-11-031-1000	LOT 1 NESE W2SE N2 SW	10.90	637.560
04.0-S-13.0-E-14-11-031-1000	ALL	11.00	640.000
04.0-S-13.0-E-15-11-031-1000	ALL	11.00	640.000
04.0-S-13.0-E-16-11-030-1002	ALL	11.00	640.000
04.0-S-13.0-E-20-11-031-1000	ALL	11.00	640.000
04.0-S-13.0-E-21-11-031-1000	ALL	11.00	640.000
· 04.0-S-13.0-E-22-11-031-1000	ALL	11.00	640.000
04.0-S-13.0-E-23-11-031-1001	W2	5.50	320.000
04.0-S-13.0-E-26-11-031-1001	W2	5.50	320.000
04.0-S-13.0-E-27-11-031-1000	ALL	11.00	640.000
04.0-S-13.0-E-28-11-031-1000	N2 SW W2SE NESE	10.30	600.000
04.0-S-13.0-E-29-11-031-1000	ALL	11.00	640.000
04.0-S-13.0-E-30-11-031-1000	LOTS 1 THRU 3 E2NW N2SE NESW NE EX M&B IN NENENE	8.10	471.930
04.0-S-13.0-E-31-11-031-1000	LOTS 1 THRU 8 S2NE SENW E2SW SE	9.70	570.060
04.0-S-13.0-E-32-11-030-1002	ALL	11.00	640.000
04.0-S-13.0-E-34-11-031-1000	ALL	11.00	640.000
04.0-S-13.0-E-35-11-031-1000	ALL	11.00	640.000
05.0-S-13.0-E-02-11-030-1002	LOTS 1 THRU 4 S2N2 S2	11.70	686.080
05.0-S-13.0-E-03-11-031-1002	LOTS 1 THRU 4 S2N2 S2	11.80	687.480
05.0-S-13.0-E-04-11-031-1002	LOTS 1 THRU 4 S2N2 S2	11.80	688,160
05.0-S-13.0-E-05-11-031-1000	LOTS 1 THRU 4 S2N2 S2	11.80	688.080
05.0-S-13.0-E-06-11-031-1000	LOTS 1 THRU 4 S2N2 S2	11.80	688.040
05.0-S-13.0-E-11-11-031-1000	N2	5.50	320.000

». •

Run Date: 04/17/2012

AZ DEPARTMENT OF WATER RESOURCES

WELL REGISTRY REPORT - WELLS55

			Well	Reg.No		
Location D 4	1.0 13.0	30 C A B	55 - 2	21504	AMA NOT WI	THIN ANY AMA OR INA
Registered Name		DCIATES, LLC. ACLE ROAD #1	31 AZ 85704		ile Type NEW W ue Date 04/17/20	ELLS (INTENTS OR APPLICATIONS D12
Driller No.	DEL RIO DI 928-638-423 PINAL	RILLING & PUMI 72 35.00	P, INC.	SubBasin Watershed Registered Water Uses Registered Well Uses Discharge Method		IVER E METHOD LISTED
Well Depth Pump Cap. Draw Down	. 0.0	0	Case Diam Case Depth Water Level Acres Irrig		Tested Cap CRT Log Finish N	0.00 IO CASING CODE LISTED
Contaminai	llon Site:	NO - NOT IN AN	Y WQARF SITE			
Tribe: GF	RIC Maintenar	ice area	······································			
Comments	Well located	d on State Land				
Places Of Us Current Acti	40	13 0 30 C	АВ			
4/17/2012 Actio	555 on Comment:		WNER PACKETS M	AILED		
4/16/2012	550 on Comment:	pwc NOI RECEIVE	THORITY ISSUED	DUCTION WELL		

ARIZONA DEPARTMENT OF WATER RESOURCES

Electronic Filing - NOI Report 3550 N. Central Avenue Suite 200 Phoenix, Arizona 85012 ı

NOI Type: Notice of Intent to Drill and Abandon an Exploration/Speciality Well Well Type: MINERAL EXPLORATION Date Received at ADWR Website: 3/6/2012 12:25:31 PM

Fee Paid:	\$150.00		Order Number:	VWME3EF07A6A	
		55 - 914122	Dri	illing Authority Expir	es On: 3/5/2013
Driller's AD	WR License Num	oer: 530			
	Driller: DE se Number Entere Party License Cate		2UMP, INC. 092488 4-4		
	r Address: r City, State - Zip:	AVEN ASSOCIATE 7400 N. ORACLE R TUCSON, AZ - 8570 520 797-1393	D STE 131		
Is the Land	Owner the same a	is the Well Owner?:	No.	and the second sec	
Land Owne Land Owne Land Owne Land Owne	er Address: er City, State - Zip:	ARIZONA STATE L 1616 W. ADAMS PHOENIX, AZ - 850 602 542-2642	مر و مورس بر		
Well Locati	on: 1/4 of the	1/4 of the	1/4 Section 30	Township 4 S	Range 13 E
AMA: County: Conlamina	PINAL	N ANY AMA OR INA N ANY WQARF SITE	•		
Primary Wa Secondary	ater Use: NC Water Use(s): N/A	WATER USE			
provider's o	perating water dis	vhich the well is to b ribution system as si nunicipal provider wi	nown on the mur	icipal provider's m	
Proximily to N/A	a designated mur	iicipal provider's ope	rating water distr	ibution system exen	nption type:
Will the inst	alled pump have a	pumping capacity of	f greater than 35	GPM, or will the we	ll will be

used to withdraw greater than 10 Acre Feet per year?: N/A

Is this NOI an application to replace, deepen, or modify an existing well? No

Variance(s) Granted To Driller:

AZ DEPARTMENT OF WATER RESOURCES

WELL REGISTRY REPORT - WELLS55

Location D 4	. 0 13. 0 30	САВ	Well Reg.No 55 - 221504	AM	MA NOT WITHIN ANY AMA OR INA	
Registered Name	AVEN ASSOCIA 7400 N. ORACL		۵۳	File Type File Type Dates Dates Dates Dates File Type Dates Provide Type Dates Provided High Provide	pe NEW WELLS (INTENTS OR APPL) ate 04/17/2012	ICATIONS)
	TUCSON	AZ 85704				
Driller No.	DEL RIO DRILL 928-636-4272 PINAL	ING & PUMP, INC. 35.00	Registere	-	NNELLY WASH WER GILA RIVER	
Well Depth Pump Cap. Draw Down	0.00 0.00 0.00	Cas Wat	se Diam 0.00 se Depth 0.00 ter Level 0.00 cres Irrig 0.00	Tes	ested Cap 0.00 CRT Log Finish NO CASING CODE LISTED	
Contaminat	ion Site: NO	- NOT IN ANY WQAR	F SITE			
Tribe: GR	IC Maintenance a	area				
Comments	Well located on	State Land				
Places Of Us D	4 0 13 0	0 30 C A B				
Current Action 4/17/2012 Actio		RILLER & OWNER PA	CKETS MAILED			
4/16/2012	550 DF n Comment: Pw	I RECEIVED FOR A I		VELL		

ARIZONA DEPARTMENT OF WATER RESOURCES WATER MANAGEMENT SUPPORT SECTION 3550 N. Central Avenue Phoenix, Arizona 85012

LICENSE NO: 530 THIS AUTHORIZATION SHALL BE IN POSSESSION OF THE DRILLER DURING ALL DRILL OPERATIONS DEL RIO DRILLING & PUMP, INC. WELL REGISTRATION NO: 55-221504 **AUTHORIZED DRILLER:**

NOTICE OF INTENTION TO DRILL A NON-EXEMPT WELL(S) HAS BEEN FILED WITH THE DEPARTMENT BY:

WELL OWNER: AVEN ASSOCIATES, LLC. 7400 N. ORACLE ROAD #131 TUCSON, AZ 85704

THE WELL(S) IS/ARE TO BE LOCATED IN THE:

NW % OF THE NE % OF THE SW % SECTION 30 TOWNSHIP 4 SOUTH RANGE 13 EAST

NO. OF WELLS IN THIS PROJECT: 1


THIS AUTHORIZATION EXPIRES AT MIDNIGHT ON THE 16TH DAY OF APRIL, 2013

1216 Minuls

WATER MANAGEMENT SUPPORT

THE DRILLER MUST FILE A LOG OF THE WELL WITHIN 30 DAYS OF COMPLETION OF DRILLING NOTICE! The Authorization to drill this well DOES NOT constitute or guarantee an approval to use the well for the purpose of withdrawing groundwater for transportation to an Active Management Area (AMA) pursuant to A.R.S. § 45-552, 45-553, 45-554 or 45-555(A) without

official prior approval from the Department.



ARIZONA DEPARTMENT OF WATER RESOURCES

3550 N. Central Avenue, Phoenix, Arizona 85012 Telephone (602) 771-8500 Fax (602) 771-8691

April 17, 2012



JANICE K. BREWER Governor

SANDRA A. FABRITZ-WHITNEY Director

AVEN ASSOCIATES, LLC. 7400 N. ORACLE ROAD #131 TUCSON, AZ 85704

Registration No. 55-221504 File No. D(4-13) 30 CAB

Dear Well Owner:

Enclosed is a copy of the Notice of Intention (NOI) to Drill a well that you recently filed with this Department pursuant to A.R.S. § 45-596. This is to inform you that the Department has approved the NOI and has mailed or otherwise provided a drilling card authorizing the drilling of the well to the well driller identified in the NOI. The driller may not begin drilling until he has received the drilling card, which must be displayed on the drill rig during drilling. **PLEASE NOTE:** The Authorization to drill this well **DOES NOT constitute or guarantee an approval to use the well for the purpose of withdrawing groundwater for transportation to an Active Management Area (AMA) pursuant to A.R.S. § 45-552, 45-553, 45-554 or 45-555(A). Groundwater may not be withdrawn from this well for these transportation purposes without official prior approval from the Department.** Please contact the office in the AMA where the groundwater is to be transported to determine what additional forms are needed and for more information on this process.

Well drilling activities must be completed within one year after the date the NOI was filed with the Department. If drilling is not completed within one year, you must file a new NOI before proceeding with further drilling. If in the course of drilling the well, it is determined that the well cannot be successfully completed as initially intended (dry hole, cave in, lost tools, etc.), the well must be properly abandoned and a Well Abandonment Completion Report must be filed as required by A.A.C. R12-15-816(F).

If you change drillers, you must notify the Department of the new driller's identity. Please ensure that the new driller is licensed by the Department to drill the type of well you require. A new driller may not begin drilling until he receives a new drilling card from the Department. If you are drilling a new or replacement well and it is necessary to change the location of the proposed well, you may not proceed with drilling until you file an amended NOI with the Department and the Department issues an amended drilling card to the driller. If county approval was required for the original well site plan (this applies to domestic wells on parcels that are five acres or less), you must submit a new well site plan with the new well location to your local county health authority for approval prior to filing the amended NOI with the Department.

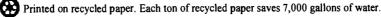
A.R.S. § 45-600 requires the registered well owner to complete and file a Pump Installation Completion Report form (DWR form 55-56) within 30 days after the installation of pumping equipment. A form is enclosed for your use. Also enclosed is a well owner's guide that provides useful information and advice concerning your upcoming well construction project. A.R.S.§ 45-600 also requires the driller to file a complete and accurate Well Drillers Report and Well Log (DWR form 55-55) within 30 days after completion of drilling. That form was mailed to your driller with the drilling card. You should insist and ensure that all of the required forms are accurately completed and timely filed with the Department.

Please be advised that A.R.S. § 45-593(C) requires the person to whom a well is registered to notify the Department of a change in ownership of the well and/or information pertaining to the physical characteristics of the well in order to keep this well registration file current and accurate. Any change in well information or a request to change well driller must be filed on a Request to Change Well Information form (DWR form 55-71A) that may be downloaded from the ADWR Internet website at ">http://www.water.az.gov/adwr/content/forms/default.htm#NOI>.

Sincerely, huu

NOI Unit Water Management Support Section

Enclosures



Water Manager	tment of Water Resources ment Support Section	Notice of Intent to \$100 F	
(602) 771-8500	9 Phoenix, Arizona 85067-3589 • (800) 352-8488 fax • www.azwater.gov	Drill, Deepen, Replace or Modify a Well (except a Non-Exempt Well in an Active Management Area	ı)
 You <u>must</u> include with your <u>N</u> Check or money order in the For a well located within an For a well not located within the well will be used solely finstructions) and will have a 	AMA or INA, the fee is \$150.00. an AMA or INA, the fee is \$150.00. or domestin puoposes (see page 2 and pump with a maximum capacity of not nute. Otherwise, the fee is \$150.00. -596.	AMA / INA NO DON 34 RECEIVED DATE WS $4 \cdot 16 \cdot 2012 08$ ISSUED DATE WOARF CERCLA $4 \cdot 17 \cdot 2012 999 -$ 55 - 221504 55 - 221504	
SECTION 1. COUNTY OR	LOCAL HEALTH AUTHORITY	APPROVAL (if applicable)	
If water from the proposed well wil	l be used for domestic purposes on a part	el of land of 5 or fewer acres, the applicable county or local health authorit	/
must endorse all items in Section CHECK ONE	1 within one year before submission to the	Department of Water Resources. You must also attach a site plan (pg. 3) Official County or Local Seal or Stamp	
County or Local Health Au (pursuant to A.R.S. § 45-5)			
Field Inspection F	Performed		
Insufficient Information to I	Vake a Determination		
COUNTY OR LOCAL AUTHO			
TELEPHONE NUMBER	DATE	COUNTY OR LOCAL AUTHORITY SIGNATURE	
SECTION 2. REGISTRY I			
Well Type	Proposed Action		
CHECK ONE		WELL LOCATION ADDRESS (IF ANY)	
(Pump has a maximum capacity		TOWNSHIP (NS) RANGE (E/W) SECTION 160 ACRE 40 ACRE 10 ACRI	
of not more than 35 gpm and water is not used for irrigation		45 13E 30 SW % NE % NW	1/4
purposes inside an AMA.)	🔲 Modify 🚽	COUNTY ASSESSOR'S PARCEL ID NUMBER # OF ACRES	
(See instructions.)	If Deepening, Replacing or Modifying:	BOOK MAP PARCEL	
Non-Exempt Pump has a maximum capacity	ORIGINAL WELL REGISTRATION NUMBER	PLACE OF WATER USE (ONLY IF DIFFERENT FROM LOCATION OF WELL)	
of more than 35 gpm and the	55 - MAXIMUM CAPACITY OF ORIGINAL WELL		Ξ
well is located outside an AMA.) (See instructions.)	Gallons Per Minute		1/4
DESIGN PUMP CAPACITY	DISTANCE & DIRECTION FROM ORIGINAL WELL	COUNTY WHERE WELL IS LOCATED	
35+ Gallons Per Minute	Feet	Pina	
SECTION 3. OWNER INF	ORMATION		
Well Owner		Landowner (if different from Well Owner) FULL NAME OF COMPANY, GOVERNMENT AGENCY, OR INDIVIDUAL	
FULL NAME OF COMPANY, ORGAN	CIRTES LLC	AZ. State Linds Dept.	
MAILING ADDRESS 7400 N. OR		MAILING ADDRESS 1616 U. Aclan S	
CITY/STATE/ZIP CODE		CITY/STATE/ZIPCODE Phuloix, AZ. 85007	
CONTACT PERSON NAME AND ATT		Lacsy Meipe	
TELEPHONE NUMBER	FAY		,
	JA0174-1480	1602-542-2642 1 meiere land. Az.go	J
SECTION 4.	Γv	No. 16 Marci	
Questions	Yes	No If Yes:	
1. Is the proposed well site within	n 100 feet of a septic tank Iandfill, hazardous materials or	X You must also request a variance (A.A.C. R12-15-818).	
 Is the proposed well site within system, sewer disposal area, petroleum storage area or tar Is there another well name or 	landfill, hazardous materials or hk? identification number	PLEASE STATE	
 Is the proposed well site within system, sewer disposal area, petroleum storage area or tar Is there another well name or 	Iandfill, hazardous materials or ik? identification number , Lot 35 Well, Smith Well, etc.)? vell to be located within an	PLEASE STATE Unless the well is a replacement well and the total number of operable exempt wells on the land is not increasing, you must a	Iso
 Is the proposed well site within system, sewer disposal area, petroleum storage area or tar Is there another well name or associated with this well (e.g. Is the proposed well a NEW value of the system /li>	landfill, hazardous materials or ik? identification number , Lot 35 Well, Smith Well, etc.)? vell to be located within an See instructions)	PLEASE STATE Unless the well is a replacement well and the total number of	

DWR 55-40 (REVISED 07/20/07) Page 1 of 3

.

Notice of Intent to Drill, Deepen, Replace or Modify a Well

221504	Ĺ
WELL REGISTRATION NUMBER	٦
55-22TE	
	_

SECTION 5. DRILLING AUTHORIZATION	SECTION 6. WATER / SITE IN	FORMATION
Drilling Firm	Principal Use of Water	Other Uses of Water
DVR LICENSE NUMBER TELEPHONE NUMBER TELEPHONE NUMBER TELEPHONE NUMBER TELEPHONE NUMBER TELEPHONE NUMBER TELEPHONE NUMBER	CHÉCK <u>ONE</u> Irrigation Utility Commercial Domestic	CHECK <u>ALL THAT APPLY</u> Irrigation Utility Commercial Domestic
9-B-636-4272 928-636-1692 MAILING ADDRESS 360 W. Industrial Dr.	Municipal Industrial Mining	Municipal Industrial Mining
CITY STATE/ZIP CODE CITY STAT	Stock Recharge Dewatering Other* (please specify):	Stock Recharge Dewatering Other* (please specify):

NOTE: If this is an application to construct a new well that will be used for the purpose of withdrawing groundwater for transportation to an Active Management Area (AMA) pursuant to A.R.S. § 45-552, 45-553, 45-554 or 45-555(A). The authorization to drill the well issued in association with this Notice shall not be considered the approval to transport 2012 groundwater to an AMA. (see instructions)

	Borehol	Ð							Casing							
	FROM		DEPTH SURF				MAT	ERIA	L TYPE (T)		PE		RATI	ON T	YPE(T)	
FROM (feet)	TO (feet)	BOREHOLE DIAMETER (inches)	FROM (feet)	TO (feet)	OUTER DIAMETER (inches)	STEEL	PVC	ABS	IF OTHER TYPE, DESCRIBE	BLANK OR NONE	WRE WRAP	SHUTTER SCREEN	MILLS KNIFE	SLOTTED	IF OTHER TYPE, DESCRIBE	GROUTING MATERIAL
\bigcirc	20'	10"	1*-	191	7"	X*										Cement
õ	1600	6/2	j9'	1400'	4/2"		Σ			X	<u> </u>					
			1400'	16001	415"		λ			-				Х	•	
										1					······································	
										-	<u> </u>	-		-		
										+	+					
No				<u> </u>		\vdash				+	\vdash	1				

* ADWR well construction standards require a surface seal consisting of a minimum of 20 feet of steel casing. Cement grout must be used to fill the annular space between the surface casing and the borehole. (A.A.C. R12-15-811(B))

The Department's issuance of an authorization to drill a well is not a determination of whether water withdrawn from the well is legally surface water or groundwater. The legal nature of the water withdrawn from the well may be the subject of court action in the future as part of a determination of surface water rights in your area. If there are court proceedings that could affect your well, you will be notified and be given the opportunity to participate. If you have questions regarding the legal nature of the water to be withdrawn from your proposed well, please consult with an experienced civil engineer. hydrologist or water rights attorney.

For the purposes of determining appropriate fees outside AMAs or INAs, "domestic purposes" is defined as "uses related to the supply, service and activities of households and private residences and includes the application of water to less than 2 acres of land to produce plants or parts of plants for sale or human consumption, or for use as feed for livestock, range livestock or poultry, as such terms are defined in A.R.S. § 3-1201."

I state that this notice is filed in compliance with A.R.S. § 45-596 and is complete and correct to the	ne best of my knowledge and belief.
TYPE OR PRINTINAME AND TITLE ALK NOCD MEMBER AVEN	Associator LCC
SIGNATURE OF VELOUWER	DATE 4/12/12
SIGNATURE OF LANDOWNER, IF APPLICABLE (SEE INSTRUCTIONS)	DATE

55-221504

APR 1 6 2012

Janice K. Brewer Governor

ARIZONA STATE 🛄 LAND DEPARTMENT

Maria Baier State Land Commissioner

April 10, 2012

Mary Darling, CEO Darling Environmental & Surveying, Ltd. University of Arizona Technology Park 9040 South Rita Road, Ste #2350 Tucson, AZ 85747

Re: Special Land Use Permit No. 23-116168

Dear Ms. Darling:

The Arizona State Land Department (ASLD) has reviewed the information provided by Darling Environmental & Surveying, Ltd. on behalf of Aven Associates LLC to install a water well on split estate land (U.S. Bureau of Land Management minerals and Arizona State Trust land surface) within Section 30, Township 4 South, Range 13 East. The surface area of this parcel is permitted by the ASLD under Special Land Use Permit No. 23-116168. The details of the proposed well, as provided in your April 5, 2012 e-mail, are as follows:

- Aven Associates' Peg Leg Project, Drill Hole C shall be converted from a mineral ٠ exploration well to a water well.
- The proposed hole diameter is 6^{1/8} inches.
- The proposed depth of the well is approximately 1,700 feet.
- The drill hole coordinates (UTM in NAD27) are: Easting 494844 & Northing 3656940.

Approval of the proposed well is granted, contingent upon the return of the attached conditions (signed and dated).

Thank you for your cooperation. I may be contacted at the address below, by e-mail at Imeier@land.az.gov, or by phone at (602) 542-2642 if you should have any questions or concerns.

Sincerely,

Ineier

Larry Meier, Geologist Minerals Section, Natural Resources Division Arizona State Land Department 1616 W. Adams Phoenix, AZ 85007 www.land.state.az.us

Copy: Cynthia Stefanovic, Manager, Water Rights and Ag Section Minerals Section, Natural Resources Division File No. 23-116168

55-221504

Conditions for Approval of Installation of a Water Well Special Land Use Permit No. 23-116168

APR 162012

Ingress and Egress:

- All reasonable attempts shall be made to avoid conducting exploration activities during inclement weather, so as to avoid excessive damage to the land surface and roads.
- Any gates or other improvements belonging to grazing lessees are to be repaired or replaced if damaged during the course of the mineral exploration.
- All disturbed land surface including any pre-existing ranch roads utilized to access the Mineral Lease area will either be maintained or properly abandoned as deemed appropriate by the Arizona State Land Department (ASLD).

Cultural and Plant Resources:

- All travel and exploration activities shall be restricted to the area for which the archaeological survey has been completed. Should access to any of the remaining permitted land be required for further mineral exploration that requires additional surface disturbance, archaeological and plant surveys shall be completed those areas and reports submitted to the ASLD for review and approval.
- All work completed will comply with the provisions of the Arizona Native Plant Law (A.R.S. §3-901 et seq., or any successor statutes) and with Arizona laws relating to archaeological discoveries (A.R.S. §41-841 et seq., or any successor statutes). Lessee shall not disturb any cacti or other protected native plants nor disturb any ruins, burial grounds or other archaeological sites except as may be permitted by these laws.

Water Well

- The Lessee/Permitee is required to follow all applicable Arizona Department of Water Resources (ADWR) rules and regulations related to well drilling beginning with the filing of a "Notice of Intention to Drill, Deepen, Replace or Modify a Well" (ADWR Form 55-40). This should be filed on behalf of the Arizona State Land Department (ASLD) as land owner. ADWR will, upon approval, issue a drilling card, which must be in possession of the well driller during the drilling of the well. The owner is also required to submit a completion report to ADWR when the drilling is completed. A copy should also be provided to ASLD's Water Rights and Agriculture Section.
- All water is required to be utilized on State trust land unless approved by ASLD.
- The Permittee is required to meter all water pumped and report water use to ASLD on an annual basis on forms provided by the ASLD.
- The Mineral Lessee may be assessed the ASLD each year for groundwater used in conjunction with this Permit. The charges shall include \$100.00 for the first acre-foot of ground water used and \$85.00 per acre foot of water use thereafter on an annual basis, subject to periodic re-appraisal of groundwater value.

55-221504

Exploration/Specialty Wells

• The Permitee is required to follow all applicable ADWR rules and regulations related to the drilling of Exploration wells beginning with the filing of a "Notice of Intent to Drill and Abandon an Exploration/Specialty Well" (ADWR Form 55-43B). ADWR will, upon approval issue a drilling card, which must be in the possession of a licensed well driller. Upon completion of drilling and abandonment activities the Lessee must file a Project Completion Report (Form No. DWR 55-57). A copy should also be provided to ASLD's Water Rights and Agriculture Section.

Transfer of Well Ownership

 Before the Permittee can transfer ownership of a well to the Grazing Lessee, the Grazing Lessee must file an "Application to Make Improvement to State Land" and obtain approval from ASLD to accept ownership of the well. Should ASLD deny approval, the Permittee shall abandon the well, constructed pursuant to the mineral lease, in accordance with ADWR regulations.

Program Completion:

- The ASLD will be notified within 10 working days of the completion of the drilling program.
- A report providing a detailed description of completed reclamation accompanied by (pre and post drilling) photo documentation will be submitted upon completion of the drilling program.

cknowledged and Agreed

4/10/12

Printed: 4/16/2012 3:03:35 PM

Arizona Department of Water Resources

3550 N Central Ave. Phoenix AZ 85012

00.001	RECEIPT TOTAL:	KEC KEC			HECK	Payment type: CHECK	Payment
150.00	1 150.00		55-221504	15245 4439-6C NON-EXEMPT WELLS OUTSIDE AMAS 55-221504	4439-6C	15245	8502
Ext Price	Qty Unit Price		Ref ID	Description	AOBJ	Index	Item No. Index
	WRSYM	Cashier:					
		Sale Type:			7 COO 74 1 1		IIIO
	04/16/2012	Receipt Date:		۲	360 W INDUSTRIAL DR	360 W INDUSTRIAL DR	360
	GW Permitting	Office:		JMP INC.	DEL RIO DRILLING & PUMP INC.	, RIO DRII	DEL
						Customer:	Cust

Amount Paid: \$150.00 Payment Received Date: 04/16/2012

12857

Check #

Notes:

55-221504

ARIZONA DEPARTMENT OF WATER RESOURCES 3550 N. Central Avenue Suite 200 Phoenix, Arizona 85012 Telephone (602) 771-8500 Fax (602) 771-8691

Tuesday, March 06, 2012



Janice K. Brewer Governor

Sandra A. Fabritz-Whitney Director

AVEN ASSOCIATES, LLC 7400 N. ORACLE RD STE 131 TUCSON, AZ 85704

Registration No. 55-914122 File No. D(4-13)30 000

Dear Applicant:

Enclosed is a copy of the Notice of Intent to Drill and Abandon an Exploration/Specialty Well ("NOI") which you recently filed with this Department pursuant to A.R.S. §45-596. This is to inform you that the Department has approved the NOI and has mailed (or otherwise provided) a drilling card authorizing the drilling and abandonment of the well to the well driller identified in the NOI. The driller may not begin drilling until he has received the drilling card which he must keep in his possession at the well site during drilling. Because the Department is not authorizing this well to be drilled for water production purposes, no pump equipment may be installed (except for heat pump wells).

Well drilling activities must be completed within one year after the date the NOI was filed with the Department. If drilling is not completed within one year, you must file a new NOI before proceeding with further drilling. If it is necessary to change the location of the proposed well, you may not proceed with drilling until you file a new NOI with the Department and the Department issues an amended drilling card to the driller. If you change drillers, you must notify the Department of the new driller's identity. A new driller may not begin drilling until he receives a new drilling card from the Department.

If applicable, a Mineral Exploration Project Completion Report (DWR form 55-57) must be filed within 30 days after the completion of drilling and abandonment of mineral exploration boreholes. A Well Driller Report and Well Log form (DWR form 55-55) must be filed within 30 days after the completion of geotechnical boreholes or specialty wells. A Well Abandonment Completion Report (DWR form 55-58) must be filed within 30 days after the abandonment of geotechnical or specialty wells. Copies of the applicable forms were mailed to your driller with the drilling card.

Please be advised that A.R.S. § 45-593(C) requires the person to whom a well is registered to notify the Department of a change in ownership of the well and/or information pertaining to the physical characteristics of the well in order to keep this well registration file current and accurate.

Any change in well information or a request to change well driller must be filed on a Request to Change Well Information form (DWR form 55-71A) that may be downloaded from the ADWR Internet website at http://www.azwater.gov/dwr/Content/Find_by_Category/Permits_Forms_Applications/default.htm.

ARIZONA DEPARTMENT OF WATER RESOURCES 3550 N. Central Avenue Suite 200 Phoenix, Arizona 85012

DRILLING CARD VARIANCE GRANTED

THIS AUTHORIZATION SHALL BE IN POSSESSION OF THE DRILLER DURING ALL DRILLING OPERATIONS

WELL REGISTRATION NO: 55-914122

AUTHORIZED DRILLER: DEL RIO DRILLING & PUMP, INC.

LICENSE NO: 530

NOTICE OF INTENT TO DRILL AND ABANDON MINERAL EXPLORATION WELLS

HAS BEEN FILED WITH THE

WELL OWNER: AVEN ASSOCIATES, LLC

ADDRESS: 7400 N. ORACLE RD STE 131, TUCSON, AZ, 85704

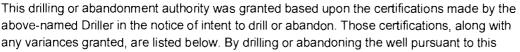
THE WELL(S) IS/ARE TO BE LOCATED IN THE:

1/4 of the 1/4 of the 1/4 Section 30 Township 04 S Range 13 E

NO. OF WELLS IN THIS PROJECT: 4

THIS AUTHORIZATION EXPIRES AT MIDNIGHT ON THE DAY OF 3/5/2013

THE DRILLER MUST FILE A WELL DRILLER REPORT AND WELL LOG WITHIN 30 DAYS OF COMPLETION OF DRILLING



authorization, the above-named driller acknowledges the accuracy of the driller certifications. If the certifications are in error, this authorization is invalid and driller must contact the Department of Water Resource's NOI Section in writing at the address above to correct.

Variance(s) Granted To Driller:

100' Setback Variance for Geotechnical Wells.

Certification(s) Made By Driller:

- By checking this box, I certify that I have all necessary Registrar of Contractor (ROC) licenses in all necessary license categories for this drilling or abandonment project and that those licenses are current.
- If the landowner and the well owner are not the same, by checking this box, I certify that I have obtained written approval from the landowner in order to conduct this drilling or abandonment project. A copy of the written approval shall be submitted to ADWR with the Well Driller Report and Well Log or Well Abandonment Completion Report within 30 days of completion of drilling or abandonment.
- By checking this box, I certify that I have read the applicable substantive policy statement regarding each variance that I am requesting, and that I shall comply with all of the requirements set forth therein.
- By checking this box, I certify that this NOI application is not an application to replace, deepen, or modify an existing well.
- By checking this box, I certify that I have been authorized by the above-named well owner to submit this Notice of Intent on the well owner's behalf.



 \mathbf{N}

By checking this box, I certify that the information above is complete and correct, and that the well shall be drilled or abandoned in compliance with all pertinent statutes and rules, including any special standards that may be required to protect the aquifer or other water sources.

ARIZONA DEPARTMENT OF WATER RESOURCES

Electronic Filing - NOI Report 3550 N. Central Avenue Suite 200

Phoenix, Arizona 85012

NOI Type: Notice of Intent to Drill and Abandon an Exploration/Speciality Well Well Type: MINERAL EXPLORATION Date Received at ADWR Website: 3/6/2012 12:25:31 PM

Fee Paid: \$150.00

Order Number: VWME3EF07A6A

Well Registration Number:55 - 914122Number of Wells/Holes:4

Drilling Authority Expires On: 3/5/2013

Driller's ADWR License Number: 530

Authorized Driller:DEL RIO DRILLING & PUMP, INC.ROC License Number Entered By Driller:092488Qualifying Party License Categories:A-4

Well Owner Name:AVEN ASSOCIATES, LLCWell Owner Address:7400 N. ORACLE RD STE 131Well Owner City, State - Zip:TUCSON, AZ - 85704Well Owner Phone:520 797-1393

Is the Land Owner the same as the Well Owner?: No

Land Owner Name:ARIZONA STATE LANDS DEPTLand Owner Address:1616 W. ADAMSLand Owner City, State - Zip:PHOENIX, AZ - 85007Land Owner Phone:602 542-2642

Well Location: 1/4 of the 1/4 of the 1/4 Section 30 Township 4 S Range 13 E

AMA: NOT WITHIN ANY AMA OR INA County: PINAL Contamination Site: NOT IN ANY WQARF SITE

Primary Water Use: NO WATER USE Secondary Water Use(s): N/A

Is any portion of the land, on which the well is to be located, within 100 feet of a designated municipal provider's operating water distribution system as shown on the municipal provider's most recent digitized service area map filed by the municipal provider with the director of ADWR. N/A

Proximity to a designated municipal provider's operating water distribution system exemption type: N/A

Will the installed pump have a pumping capacity of greater than 35 GPM, or will the well will be used to withdraw greater than 10 Acre Feet per year?: N/A

Is this NOI an application to replace, deepen, or modify an existing well? No

Variance(s) Granted To Driller:

• 100' Setback Variance for Geotechnical Wells.

Certification(s) Made By Driller:

- By checking this box, I certify that I have all necessary Registrar of Contractor (ROC) licenses in all necessary license categories for this drilling or abandonment project and that those licenses are current.
- If the landowner and the well owner are not the same, by checking this box, I certify that I have obtained written approval from the landowner in order to conduct this drilling or abandonment project. A copy of the written approval shall be submitted to ADWR with the Well Driller Report and Well Log or Well Abandonment Completion Report within 30 days of completion of drilling or abandonment.
- By checking this box, I certify that I have read the applicable substantive policy statement regarding each variance that I am requesting, and that I shall comply with all of the requirements set forth therein.
- By checking this box, I certify that this NOI application is not an application to replace, deepen, or modify an existing well.
- By checking this box, I certify that I have been authorized by the above-named well owner to submit this Notice of Intent on the well owner's behalf.
- By checking this box, I certify that the information above is complete and correct, and that the well shall be drilled or abandoned in compliance with all pertinent statutes and rules, including any special standards that may be required to protect the aquifer or other water sources.

Susan Y. Montoya

From:	
Sent:	
To:	
Subject:	

ADWR [wrnoi@azwater.gov] Tuesday, March 06, 2012 12:27 PM delrio@cableone.net ADWR Well NOI Confirmation re: Well Registration Number 914122

* Confirmation for Order: VWME3EF07A6A

Thank you for your order, ERIC OWENS.

Should you have any questions concerning your order, please contact us by email at <u>wrnoi@azwater.gov</u> or by phone at (602) 771-8500 and be sure to mention your order number: VWME3EF07A6A.

Thanks again for shopping with Arizona Department of Water Resources!

Best regards, Arizona Department of Water Resources Management. Phone: (602) 771-8500 Email: <u>wrnoi@azwater.gov</u>

Order ID: VWME3EF07A6A Date: 3/6/2012 Status: Approved

Arizona Department of Water Resources 3550 N. Central Avenue Suite 200 Phoenix, AZ 85012 United States Phone: (602) 771-8500 Fax: (602) 771-8691 Bill To: DEL RIO DRILLING & PUMP, INC.-ERIC OWENS 360 W. INDUSTRIAL DRIVE CHINO VALLEY, AZ. 86323-9154 Email: <u>delrio@cableone.net</u>

000600 - All Except Domestic Outside AMA/INA gty 1 - price ea. - amount \$150.00

total: \$150.00 Total \$0.00 ping \$0.00 dling \$0.00		
l: \$150.00		
	Total \$0.00 ping \$0.00 dling \$0.00	Total \$0.00 ping \$0.00 dling \$0.00

Transaction Details

Page 1 of 2



View Transaction Status

Information for Paypal Transact	ion ID:		
Transaction Result Details			
Transaction ID:	VWME3EF07A6A	Result Code:	0
PayPal Transaction ID:			
Timestamp:	Mar 06, 2012 11:27:32 AM	Response Message:	Approve
Transaction Type:	Sale	Authorization Code:	02027G
Tender Type:	Visa	AVS Street Match:	Y
Credit Card Number:		AVS Zip Match :	Y
Credit Card Expiration:	01 / 2015	International AVS Indicator:	Ν
Amount:	150.00 USD	Card Security Code Match:	Y
Tax Amount:	0.00 USD	ABA #:	
Shipping/Freight Amount:	0.00 USD	Cust Ref #:	
Duty Amount:	0.00 USD	Recurring:	No
Original Amount:	0.00 USD	Payment Advice Code: <u>What's this ?</u>	
Original Transaction ID:	N/A		
Batch ID:	635		
Purchase Order Number:	VWME3EF07A6A		
Supplier Reference #:			
Comment 1:	914122		
Billing Information		Shipping Information	
Billing Address:	ERIC OWENS 360 W. INDUSTRIAL DRIVE CHINO VALLEY, AZ 863239154 US	Shipping Address:	
Email:	delrio@cableone.net		
Additional Information			
Client IP Address:	66.211.170.66	Merchant:	adwr02
Client Type:	J	User:	adwr02
Client Version:	4.3.2		
Transaction State:	8		
Duration:	0.00		

Transaction ID	Timestamp	Transaction Type	Amount	Result	Details
VWME3EF07A6A	Mar 06, 2012 11:27:32 AM	Sale	150.00 USD	0	

	F	12	G	E	W	12	ln.
GROUNDWATER MANAGEMENT SUPPORT SECTIO	₩ Į	<u> </u>					19
MAIL TO: P.O. BOX 458 - PHOENIX, AZ 85001-0438		1		23	•	,	لل . سار
For Information : Monica Ortiz 602-417-2470	ΠΠ	۱ ۱					
Fax: 602-417-2421 REQUEST FORM TO CHANGE WELL INFORMATION	1.	ļ		on Li	003	gen	nen
OWNERSHIP * DRILLER		1101	nau	011.10	4110	001	

Please complete the appropriate section of this request form and return to P. O. Box 458, Phoenix, AZ 85001-0458. In accordance with A.R. S. 45-113, please submit the applicable fee. NOTE: A.R.S. 45-593 © requires that the Department be notified of change of well ownership and that the new owner is required to keep the Department's Well Registration records current and accurate. Well data and ownership changes must be submitted within thirty days after changes take place.

<u>SAVE THIS FORM</u> TO REPORT FUTURE CHANGES IN OWNERSHIP, <u>CHANGES IN ADDRESS</u>, OR CHANGE IN WELL DATA SUCH AS PUMP CAPACITY, CORRECTION OF LEGAL DESCRIPTION, CHANGE OF WELL DRILLER AND AMENDING INFORMATION PREVIOUSLY FILED.

1. CHANGE OF WELL INFORMATION: (NO FEE REQUIRED)

NOTE: If the location of the proposed well changes after drilling authority has been issued, attaché a \$10.00 reissue fee for each of the drilling authorities to be changed.

	WELL REGISTRATION NO: 55- (645) 871, FILE NO: D(4-3)31883
	I/We request the following well information be changed: <u><u>Acco</u><u>Cucvo</u><u>e</u><u>o</u></u>
	Date: Signature of Current Well Owner **NOTE: This information is your copy of the Notice of Intent to Drill.
2.	STATEMENT OF CHANGE OF WELL OWNERSHIP: (\$10.00 Fee Required) ANSWERED MAR 2 9 2005
	NOTE: If this change consists of more than one well and the names are common: attaché a \$10.00 fee. Otherwise, each well requires a separate fee of \$10.00.
	I, <u>C=ulford</u> DOCIN: (I) state that I am the Previous/New Owner of the well described below:
	Net 1/4 Net 1/4 of Section <u>30</u> Township <u>4</u> N/S Range <u>13</u> Erw 10 Acres 40 Acres 160 Acres Assessor's tax parcel number of the parcel on which the well is located: Book <u>30</u> Map <u>02</u> Parcel <u>Col</u>
	Well Registration No. 55- (+45381) File No (if known)
	Print Previous Owner's Name Print New Owner's Name
	Mailing Address <u>14799</u> <u>1200</u> <u>AUC.</u> Mailing Address
	Arunde C.D. Rooms
ية مأتير	FIDELITY NATIONAL TITLE
	FIDELITY INATIONAL TITLE 91-5 ESCROW TRUST ACCOUNT 91-5 2390 E. CAMELBACK RD., SUITE 140 PROSECONED SYNTHAMER, THE DOCUMENT IS AN THEME. PHOENIX, AZ 85016 The DOCUMENT IS AN THEME.
	ESCROW NO. 30003683-D0 March 21. 2005

TOTHE Arizona Dept. of Water Resources ORDEROF Well Registration No. 55-645886 AND 55-569435 Registration No. 55-645886 AND 55-569435



The second s	
GROUNDWATER MANAGEMENT SUPPORT SECTIO	DN I
GROUND WATER MANAGEMENT BOTTON Show	11 K (1911)
MAIL TO: P.O. BOX 458 - PHOENIX, AZ 85001-0458	117月 23・ 12月
For Information : Monica Ortiz 602-417-2470	
Fax: 602-417-2421	
	A DESCRIPTION OF THE OWNER
REQUEST FORM TO CHANGE WELL INFORMATION	Information Management
	I INTO HIGHOU Manager
OWNERSHIP * DRILLER	

Please complete the appropriate section of this request form and return to P. O. Box 458, Phoenix, AZ 85001-0458. In accordance with A.R. S. 45-113, please submit the applicable fee. NOTE: A.R.S. 45-593 © requires that the Department be notified of change of well ownership and that the new owner is required to keep the Department's Well Registration records current and accurate. Well data and ownership changes must be submitted within thirty days after changes take place.

SAVE THIS FORM TO REPORT FUTURE CHANGES IN OWNERSHIP, <u>CHANGES IN ADDRESS</u>. OR CHANGE IN WELL DATA SUCH AS PUMP CAPACITY, CORRECTION OF LEGAL DESCRIPTION, CHANGE OF WELL DRILLER AND AMENDING INFORMATION PREVIOUSLY FILED.

1. CHANGE OF WELL INFORMATION: (NO FEE REQUIRED)

2.

NOTE: If the location of the proposed well changes after drilling authority has been issued, attaché a \$10.00 reissue fee for each of the drilling authorities to be changed.

WELL REGISTRATION NO: 55- 645 831	FILE NO	D14-3)31BBB
I/We request the following well information be chan	ged: <u>New Crev</u>	¥7
Date: Signature of Currer **NOTE: This information is your copy of the No	nt Well Owner	
STATEMENT OF CHANGE OF WELL OWNERSH	IIP: (\$10.00 Fee Required)	
<u>NOTE:</u> If this change consists of more than one well well requires a separate fee of \$10.00.		
1 Conford Matrifily	_, state that I am the Previous/Ne	w Owner of the well described below:
$\frac{N (2)}{10 \text{ Acres}} \frac{1/4}{40 \text{ Acres}} \frac{1/4}{160 \text{ Acres}} \frac{1/4}{160 \text{ Acres}} \frac{1/4}{160 \text{ Acres}}$	on <u>30</u> Township <u>4</u>	N/8 Range <u>13</u> (ÉW
1 110 200		(if Imourp)

Well Registratio	on No. 55- <u>64</u> 2	21800	File No	(if known)
Print Previous (A Collord Print New Owner's Name	
		<u></u>	14799 Le	Tand are
Mailing Addres	SS		Mailing Address	
			Arvade	C.O. ZOOS
City	State	ZIP	City	State ZIP
-	·.		303 - 43	31-5338
Telephone Nun	nber	<u> </u>	1 Telephone Nur	ıber
	evious/New Well Ow	non Lefy	KMaled 1	Date/4/05
Signature of FI	CATOR9/TACM MELLOW		- WI Jour James	

From: Fidelity National Title Susan Insalaco Phone: 480-983-1770 Fax: 480-983-1836

ARIZONA DEPARTMENT OF WATER RESOURCES

Operations Division, 500 North Third Street Phoenix, Arizona 85004 Telephone (602) 417-2470

REQUEST FORM TO CHANGE WELL INFORMATION OWNERSHIP * DRILLER

Please complete the appropriate section of this request form and return to the above address with applicable fee. NOTE: A.R.S.§45-593.C. requires that the Department be notified of change of well ownership and that the new owner is required to keep the Department's Well Registration records current and accurate. Well data and ownership changes must be submitted within thirty (30) days after changes take place.

SAVE THIS FORM TO REPORT FUTURE CHANGES IN OWNERSHIP, CHANGES IN ADDRESS, OR CHANGE IN WELL DATA SUCH AS PUMP CAPACITY, CORRECTION OF LEGAL DESCRIPTION, CHANGE OF WELL DRILLER AND AMENDING INFORMATION PREVIOUSLY FILED.

1. CHANGE OF WELL INFORMATION

NO FEE REQUIRED

\$10.00 FEE REQUIRED

NOTE: If the location of the proposed well changes after drilling authority has been issued, attach a \$10.00 reissue fee for each well.

645886 File No. Well Registration No. 55-(If known)

1/We request the following well information be changed:

97 -Signature of Current Well Owner Date

JESSE C. ALDRIDGE SHIRLEY ANN ALDRIDGE

2. STATEMENT OF CHANGE OF WELL OWNERSHIP

If this change consists of more than one well and the names are common: attach a \$10.00 fee. Otherwise, each well requires a separate \$10.00,

JESSE C ALDRIDGE &

LSHIRLEY ANN ALDRIDGE , state that I am the Previous/New Owner of the well described below:

<u></u> %	<u> </u>	¼; Section	Townsh	ip	Range	
10 acre 40	Dacre 160 ac	re SE	E ATTACHED L	EGAL DESCR	IPTION	
Well Registra	ation No. 55	64588	6 File N	0		(If known)
		SHIRLEY ANN	ALDRIDGE TO	SEPH DIETE	R BREDEMAN	N-LAUFF -LAUFF****
PRINT Prev	ious Owner's Na	me		T New Owner's		With the film and advantage
P O BOX	190 Kearny	AZ 85237	• T	RUST DATED	5-22-96	LONIA REVOCA
Mailing Add	ress		Maili	ng Address 9	252 East S	klyline Dr
₽ •0 .*			٦٢ ٦	S	cottsdale,	Arizona 85
City	State	Zip	City		State	Zip
520-	363-7677			602-4	88-5430	
Telephone			Telep	hone		
		re of Previous/New	Well Owner		RIDGE	
DWR-55-71-	m 1	Y.			RIDGE	bt-
 T	Kucleuu	CULL [[ULL	nh-Lauff G	udrun Paul	a Bredeman	hn-Lauff

		MADER NUCLEO
	REGISTRATION OF E	STINT'S
	READ INSTRUCTIONS ON BACK OF TH	
	PRINT OR TYPE FIL	E IN DUPLICATE
		FOR OFFICE USE ONLY
		REGISTRATION NO. 55-645886
	REGISTRATION FEE (CHECK ONE)	FILE NO. $D(4-13)31$, BBB
E	XEMPT WELL (NO CHARGE)	FILED $5 - 2/ - 82$ AT 92 (DATE) (TIME)
N	ON-EXEMPT WELL - \$10.00 🗆	
۱.	Name of Registrant:	АМА
	1 L. Ciowola Sons	
	Ston Rt But 152-C K	Carrow Grain 8527
jn.	Address) & RRI BOXI46 ILIFF	(City) 80736 (State) (Zip)
2.	File and/or Control Number under previous groundwa	ater law:
	(File Number)	
		per property 21
3.	a. The well is located within the	<u><u>14</u><u>14</u><u>14</u>, Section <u>2031</u></u>
	of Township	<u></u>
	of Township <u>45 N/S</u> , Range County of <u>Anna P</u>	, <u> </u>
	of TownshipS, Range County of b. If in a subdivision: Name of subdivision	, <u> </u>
	of Township <u>45 N/S</u> , Range County of <u>Anna P</u>	, <u> </u>
1.	of Township	, <u> </u>
1.	of Township	· · · · · · · · · · · · · · · · · · ·
	of Township <u>45 N/S</u> , Range County of <u>120000</u> b. If in a subdivision: Name of subdivision <u>1000000000000000000000000000000000000</u>	n - stockwater - domestic - municipal - industrial)
	of Township	n - stockwater - domestic - municipal - industrial)
	of Township <u>45 N/S</u> , Range County of <u>62000</u> b. If in a subdivision: Name of subdivision <u>1000000000000000000000000000000000000</u>	n - stockwater - domestic - municipal - industrial) well
ō.	of Township	n - stockwater - domestic - municipal - industrial) well
ō.	of Township 4.5 N/S, Range County of County N/S, Range b. If in a subdivision: Name of subdivision	well
ō. ō.	of Township	n - stockwater - domestic - municipal - industrial) well
ō.	of Township 4.5 N/S, Range County of County N/S, Range b. If in a subdivision: Name of subdivision	well (City) (State) (Zip)
ō. ō.	of Township 4.5 N/S, Range County of County of County b. If in a subdivision: Name of subdivision Lot Lot No. , Address	n - stockwater - domestic - municipal - industrial) well Item 1, check this box [] (City) (State) (Zip) feet
ō. ō.	of Township	well (City) (State) (Zip) feet feet feet inches
ō. ō.	of Township	<pre>n - stockwater - domestic - municipal - industrial) well Item 1, check this box (City) (State) (Zip) (City) feet feet inches feet</pre>
ō. ō.	of Township	<pre>n - stockwater - domestic - municipal - industrial) well Item 1, check this box (City) (State) (Zip) (City) feet feet feet feet</pre>
ō. ō.	of Township	<pre>n - stockwater - domestic - municipal - industrial) well Item 1, check this box □ (City) (State) (Zip) (City) feet feet feet feet feet gallons per minute.</pre>
ō. ō.	of Township	<pre>n - stockwater - domestic - municipal - industrial) well Item 1, check this box □ (City) (State) (Zip) (City) feet feet</pre>
ō. ō.	of Township	<pre>n - stockwater - domestic - municipal - industrial) well Item 1, check this box □ (City) (State) (Zip) (City) feet feet feet feet feet gallons per minute.</pre>
ō. ō.	of Township	n - stockwater - domestic - municipal - industrial) well Item 1, check this box [] (City) (State) (Zip) (City) feet feet feet feet gallons per minute. feet below land surface. (Year)
5. 5. 7.	of Township	n - stockwater - domestic - municipal - industrial) well Item 1, check this box [] (City) (State) (Zip) feet feet feet feet gallons per minute. gallons per minute. feet below land surface. reek this box []. mip Range
5. 6. 7.	of Township	n - stockwater - domestic - municipal - industrial) well Item 1, check this box [] (City) (State) (Zip) feet feet feet feet gallons per minute. gallons per minute. feet below land surface. reek this box []. mip Range
5. 5. 7.	of Township	n - stockwater - domestic - municipal - industrial) well Item 1, check this box [] (City) (State) (Zip) feet feet feet feet gallons per minute. gallons per minute. feet below land surface. reek this box []. mip Range

INSTRUCTIONS FOR COMPLETING REGISTRATION FORM

General Instructions

- A person who owns an "Existing Well" shall register the well, pursuant to A.R.S. 45-593, by filing this form in <u>duplicate</u> with the Department of Water Resources not later than midnight June 14, 1982. The form must be completed and signed. Failure to do so will constitute a violation of A.R.S. 45-593, and may subject the well owner to injunction and/or civil penalties, pursuant to A.R.S. Title 45, Article 12.
- 2. An "Existing Well" means, (1) a well which was drilled on or before June 12, 1980 and which is not abandoned or sealed, or (2) a well which was not completed on or before June 12, 1980, but for which a Notice of Intention to Drill was on file with the Arizona Water Commission on or before June 12, 1980.
- No registration fee is required for Exempt Wells. A \$10.00 registration fee must accompany registration forms for all Non-Exempt Wells.
- 4. An "Exempt Well" means a well having a pump with a maximum capacity of not more than 35 gallons per minute which is used to withdraw groundwater. An Exempt Well may include the non-commercial irrigation of not more than 1 acre of land.
- 5. A "Non-Exempt Well" means a well that is not an "Exempt Well".

INSTRUCTIONS FOR REGISTRATION QUESTIONS

- The Registrant must be the owner of the well and may be an individual, public or private corporation, company, partnership, firm, association, society, estate, trust, any other private organization or enterprise, the United States, any state, territory or country or a governmental entity, political subdivision or municipal corporation organized under or subject to the constitution and laws of this State.
- If you own an existing irrigation well drilled at any time, or any other type of well drilled on or after June 20, 1968, you should have an assigned control and/or file number. Write these numbers in item 2. If you do not know the number, please explain the reason on the form or on an attached sheet.
- 3. a. Fill in the Section, Township and Range in all cases if it is available.
 - b. If the well is in a subdivision and you have this information, give the subdivision name, Lot Number, and Address.
- 4. Show all purposes for which the water is used.
- 5. If the well is used for irrigation, give the number of acres irrigated in 1980 from the well.
- 6. If the owner of the land is an individual, give the last name, first name, middle initial. If the owner of the land is a corporation, partnership, firm, etc., fill in the appropriate title.
- 7. Complete the section on Well Data with the most accurate information available to you. If the data is not available, write N/A in the blanks.
- Give the legal description of the place of use of the water. If place of use is in a subdivision and legal description is not available, give the subdivision name, Lot Number and/or address on the blank line.
- 9. The person in whose name a well is registered shall notify the Department of any change in ownership and shall keep all information on the registration record current and accurate. A form entitled "Change of Well Information/Ownership" is available for this purpose. A blank form will be furnished with the returned duplicate copy of the registration form.

	ARIZONA DEPARTMENT O Operations Division, 500 No Phoenix, Arizona 85004 Teleph	rth Third Street one (602) 417-2470	APR - 9	9 1997
	REQUEST FORM TO CHANG OWNERSHIP *	E WELL INFORM DRILLER	ATHECORDS	MGT
	Please complete the appropriate section of the address with applicable fee. <u>NOTE</u> : A.R.S.§45-593 of well ownership and that the new owner is required to kee and accurate. Well data and ownership changes must be sub-	.C. requires that the Dep p the Department's We	partment be notified Il Registration reco	l of change rds current
	SAVE THIS FORM TO REPORT FUTURE CHANGES CHANGE IN WELL DATA SUCH AS PUMP CAPACI CHANGE OF WELL DRILLER AND AMENDING INF	TY, CORRECTION C	OF LEGAL DESC	
-	1. <u>CHANGE OF WELL INFORMATION</u>		NO FEE R	EQUIRED
	NOTE: If the location of the proposed well changes after dril fee for each well.	ling authority has been i	issued, attach a \$10	0.00 reissue
	Well Registration No. 55645886	File No		_(If known)
• • •	I/We request the following well information be changed:	·.	· . · ·	· ·
		······································		·
		- Acone C (elle-	>
	Date97Signature of Current Well Owner	JESSE C. AL SHIRLEY ANN	DRIDGE ALDRIDGE	ge
	2. <u>STATEMENT OF CHANGE OF WELL OWN</u>	ERSHIP	\$10.00 FEE R	EQUIRED
	If this change consists of more than one well and the names requires a separate \$10.00.	are common: attach a \$1	0.00 fee. Otherwis	e, each well
	JESSE C ALDRIDGE &	e n	TERED APR	2 3 1997
	I, SHIRLEY ANN ALDRIDGE, state that I am th	e Previous/New Owner	r of the well descril	bed below:
	¼ ¼ ½; Section 10 acre 40 acre 160 acre SEE ATTA	Township CHED LEGAL DES	Range CRIPTION	·
	Well Registration No. 55645886	File No		_(If known)
JE	SSE C. ALDRIDGE & SHIRLEY ANN ALDRI	DGE JOSEPH DIH GUDRUN PAU	ETER BREDEMA JLA BREDEMAN	ANN-LAUFF IN-LAUFF****
	PRINT Previous Owner's Name	PRINT New Owr		COLONIA REVOCABL
	P O BOX 190 Kearny AZ 85237	TRUST DAY	red 5-22-96	
	Mailing Address	Mailing Address m	9252 East Scottsdale	Sklyline Dr e, Arizona 8526
. •	City State Zip	City	State	Zip
	520- 363-7677	•	•	
	Telephone	file	2-488-5430	
	en e	(PSI)	An Al	Indre .
	Date Signature of Previous/New Well Ov DWR-55-71-8/94(Rev)		ALDRIDGE D	M.
	Bredlemaner - Neuff	Iscolute	aula Bredem	UT/ ann-Lauff
	Joseph Dieter Bredemnann-La		aana prodom	- -

ARIZONA DEPARTMENT OF WATER RESOURCES

Operations Division, 500 North Third Street Phoenix, Arizona 85004 Telephone (602) 417-2470

3. REQUEST TO CHANGE WELL DRILLER

199

\$10.00 FEE REQUIRED FOR EACH WELL

This request must be received by this Department and the Drill Card issued to the <u>new drilling firm</u> <u>PRIOR</u> to the drilling or completion of any well.

Well Registration No. 55	<u></u>	File No
Ν		
Original Well Driller	· · ·	New Well Driller
· · · · · · · · · · ·	• •	• • • • • • • • • • • • • • • • • • •
Mailing Address		Mailing Address
ADWR License Number		ADWR License Number
R.O.C. License Number		R.O.C. License Number
Typed or Printed Name of Well Owner	Signature o	f Well Owner Date

The fee charge for well ownership and reissue of drill card is authorized by R12-15-151, effective June 30, 1994.

DWR-55-71-8/94(Rev)

.....

WELL	REGISTRATION	NO.	55-	645886

FILE (LOCATION) NO. D-4-13-30 CB

DEPARTMENT OF WATER RESOURCES 15 South 15th Avenue Phoenix, Arizona 85007

CHANGE OF WELL INFORMATION

I request the following information be changed against the referenced well registration number:

Date ___ , 19 Signature of Well Owner STATEMENT OF CHANGE OF WELL OWNERSHIP I, Harvey C. Shumway - H & J Shumway Farms ____, state that I am knowskongeox) the (new) owner of the well described below: Township 4N Range 13E Section 30 , NW ½ SW ½ Registration #55- 645886 File No. D-4-13-36,28 8 8 8 8 <u>H & J Shumway Farms</u> United Bank of Sterling Previous Owner New Owner (PRINT NAME) New Owner (SIGNATURE) <u>1140 East Linda Lane</u> <u>P.O.</u> Box 1592 Address Address Chandler Sterling, Colorado 80751 Arizona 85225 City City Zip State State Zip NOTE: ARS \$45-593 requires that the Department be notified of change of well ownership and that the well owner is required to keep the Department's well Begistration records current and accurate. Well data and ownership changes must be submitted within <u>30 days</u> after changes take place.

NOTE: SAVE THIS FORM TO REPORT FUTURE MICROFILMED CHANGES IN OWNERSHIP OR WELL

DATA SUCH AS PUMP CAPACITY, ETC.

DWR-55-51-7/88

D North Third Street
APR 25 1995
NGE WELL INFORMATION P * DRILLER
this request form and return to the -593.C. requires that the Department be notified be keep the Department's Well Registration recom- submitted within thirty (30) days after changes t
GES IN OWNERSHIP, <u>CHANGES IN ADDR</u> ACITY, CORRECTION OF LEGAL DESCR INFORMATION PREVIOUSLY FILED.
NO FEE RE
drilling authority has been issued, attach a \$10.0
File No(
<u></u>
ner
WNERSHIP \$10.00 FEE RE
nes are common: attach a \$10.00 fee. Otherwise,
n the Previous/New Owner of the well describe
Township 45 Range 132
ENTERED APR 28
ENTERED APR 28 File No. SHIRLEY A. ALDRIDGE
ENTERED APR 28 File No.
ENTERED APR 28 File No. SHIRLEY A. ALDRIDGE JESSE C. ALDRIDGE PRINT New Owner's Name PO BOX 190
ENTERED APR 28 File No. SHIRLEY A. ALDRIDGE JESSE C. ALDRIDGE PRINT New Owner's Name <u>PO BOX 190</u> Mailing Address
ENTERED APR 28 File No. SHIRLEY A. ALDRIDGE JESSE C. ALDRIDGE PRINT New Owner's Name PO BOX 190
ENTERED APR 28 File No. SHIRLEY A. ALDRIDGE JESSE C. ALDRIDGE PRINT New Owner's Name <u>PO BOX 190</u> Mailing Address

.....

Operations Division, 500 North Third Street Phoenix, Arizona 85004 Telephone (602) 417-2470

3. <u>REQUEST TO CHANGE WELL DRILLER</u>

\$10.00 FEE REQUIRED FOR EACH WELL

This request must be received by this Department and the Drill Card issued to the <u>new drilling firm</u> <u>PRIOR</u> to the drilling or completion of any well.

Well Registration No. 55	File No
Original Well Driller	New Well Driller
Mailing Address	Mailing Address
ADWR License Number	ADWR License Number
R.O.C. License Number	R.O.C. License Number
Typed or Printed Name of Well Owner	Signature of Well Owner Date
The fee charge for well ownership as effective June 30, 1994.	nd reissue of drill card is authorized by R12-15-151,

DWR-55-71-8/94(Rev)

and the second second

•	NT OF WATER RESOURCES 500 North Third Street Telephone (602) 417-2470 MAR 5 1996
	ANGE WELL INFORMATION GROUNDWATER MGT
address with applicable fee. <u>NOTE</u> : A.R.S.§4 of well ownership and that the new owner is required	of this request form and return to the above 45-593.C. requires that the Department be notified of change d to keep the Department's Well Registration records current be submitted within thirty (30) days after changes take place.
	NGES IN OWNERSHIP, <u>CHANGES IN ADDRESS</u> , OR APACITY, CORRECTION OF LEGAL DESCRIPTION, IG INFORMATION PREVIOUSLY FILED.
1. <u>CHANGE OF WELL INFORMATION</u>	NO FEE REQUIRED
NOTE: If the location of the proposed well changes aft fee for each well.	fter drilling authority has been issued, attach a \$10.00 reissue $31BBB$
Well Registration No. 55- <u>645886</u>	File No. D 040 130 30 B (If known)
I/We request the following well information be change	ed: LUCATION: (DELETE) NW SW SEC 30
T\$45 RIJE (ADD) NW NI	NAW SEC 31TYS RIJE
DATE OF COAST (190D) 17-31-40 Date 7-79-94 Signature of Current Well Of 2. <u>STATEMENT OF CHANGE OF WELL (</u>	OWNERSHIP
If this change consists of more than one well and the n requires a separate \$10.00.	names are common: attach a \$10.00 fee. Otherwise, each well
I,, state that I	am the Previous/New Owner of the well described below:
I,, state that I =, state that I =, 10 acre 40 acre 160 acre	
¼¼a; Section	TownshipRange
<u> </u>	TownshipRange
1/4 1/4 1/4; Section 10 acre 40 acre 160 acre Well Registration No. 55	TownshipRange File No(If known)
1/4 1/4 1/4; Section 10 acre 40 acre 160 acre Well Registration No. 55 PRINT Previous Owner's Name	Township Range File No(If known) PRINT New Owner's Name
1/4 1/4; Section 10 acre 40 acre 160 acre Well Registration No. 55 PRINT Previous Owner's Name Mailing Address Mailing Address	TownshipRange File No(If known) PRINT New Owner's Name Mailing Address

Operations Division, 500 North Third Street Phoenix, Arizona 85004 Telephone (602) 417-2470

3. REQUEST TO CHANGE WELL DRILLER

\$10.00 FEE REQUIRED FOR EACH WELL

This request must be received by this Department and the Drill Card issued to the <u>new drilling firm</u> <u>PRIOR</u> to the drilling or completion of any well.

Well Registration No. 55-_____

Original Well Driller

Mailing Address

ADWR License Number

R.O.C. License Number

R.O.C. License Number

ADWR License Number

File No.___

New Well Driller

Mailing Address

Typed or Printed Name of Well Owner

Signature of Well Owner

Date

The fee charge for well ownership and reissue of drill card is authorized by R12-15-151, effective June 30, 1994.

DWR-55-71-8/94(Rev)

D(4-13)33 CDD

۰.

Groundwater M P.O. Box 458	rtment of Water Resources Aanagement Support Section Phoenix, Arizona 85001-0458 0 • (800) 352-8488 gov	Re		o Chang ∭ [ξ] []	e Well II	nformatio	n
 You <u>must</u> include with check or money or 	der for any required fee(s) C. R12-15-151(B)(4)(a), A.R.S. § 4		••	agement		REGISTRATIO	NNUMBER
SECTION 1. REGISTRY I							i di di al 188
Well Owner FULL NAME OF COMPANY, ORGAN		Location WELL LOCAT			0 1 4 1 1 1 1 1 1 1 1 1 1 1 1 1 1 1 1 1		a de a catal de Projective de cat
					KEWIN	J HWA	/
MAILING ADDRESS		TOWNSHIP (N/S)				J HW	10 ACRE
		SEE	ATT	4CHE	DIEG	AL 1/4	1/4
CITY / STATE / ZIP CODE		LATITUDE		1	LONGITUDE		
		Degrees	Minutes	"N Seconds	Degrees	Minutes	"W Seconds
CONTACT PERSON NAME AND TITI	E	COUNTY ASS		RCEL ID NUM	·		
TELEPHONE NUMBER	FAX	воок	501	^{MAP} D3		PARCEL	
	- FAX	COUNTY WHI	- •			010	,
Change of Well Drilling (Fill out Section 2)	Contractor Change of Well (Fill out Section	3)	2 (\$10 Ea	(location,	use, etc.)	Information (Fill out Se	ction 4)
 If drilling or abandoning a 	well, the Department must receive th mmencement of well drilling or aband	is request an	وبالكين فالجرود فالمتجاز المفاق تجوي اللات	and the last thread of the last sector of the last	a sea a la seconda da la seconda da la seconda da la seconda da seconda da seconda da seconda da seconda da se		0 FEE
Current Well Drilling Con Full NAME OF COMPANY, ORGAN	tractor ZATION, OR INDIVIDUAL	New Well FULL NAME C	Drilling (F COMPAN)	Contracto (, organizat	r Ton, or Indi'	VIDUAL	
DWR LICENSE NUMBER		DWR LICENSI	E NUMBER		ROC LICENS	SE CATEGORY	
TELEPHONE NUMBER	FAX	TELEPHONE	NUMBER	<u> </u>	FAX	영문소.	si. j
SECTION 3. STATEMENT	OF CHANGE OF WELL OWNER	SHIP (\$10	Fee Rea	jired)			
If this change pertains to	more than one well and the names ar					\$1	OFEE
Previous Well Owner		New Well	Owner				
MAILING ADDRESS	LIMITED PARTNERSHIP	FULL NAME O H.Z. I MAILING ADD	LC RE <u>SS</u>				
17730 E. GOLDEN	EAGLE CIRCLE	2943		<u>JLSA 9</u>	STREE	<u> </u>	
CITY / STATE / ZIP CODE <u>GOLD</u> <u>CANYON</u> , CONTACT PERSON NAME AND TITL	AZ 85218	CITY/STATE CHAN CONTACT PE	DLER		35225	}	
DIETER BREDEN TELEPHQNE NUMBER	IANN. LAUFF, VP		5 LAZ		FAX 🔨	NG ME	
(4180)474-9001		(480) 3	332-7	180	(480):	219-398	81
NOTE: Applies only to wells th	WELL INFORMATION (No Fee F at have already been drilled. For prop					a devender d	O FEE st be filed.
LHEREBY CERTIEN that the	······································						
	above statements on the total	of my knowl	dae and b	oliof			
TYPE OR PRINT NAME AND TITLE	above statements are true to the best	SIGNATURE C	F WELL OW		<u> </u>		DATE

· ·

LEGAL DESCRIPTION

Escrow No. 2424502 07

That portion of Section 33 Township 4 South Range 13 East of the Gila and Salt River Base and Meridian, Pinal County, Arizona known as Parcel 8 Apache Hilla, according to Survey Book 6 Page 96, records of Pinal County, Arizona.

EXCEPT therefrom all coal, oil, gas and other mineral deposits as reserved in Patent recorded in Book 74 of Deeds page 295, records Pinal County, Arizona.

TOGETHER WITH all improvements located or constructed thereon and all easements, tenements, hereditaments, rights, priveleges and appurtenances, whether or not of record, in any way belonging thereto;

TOGETHER WITH all right, title and interest of Grantors in and to any streets, roads, alleys, or other public ways adjoining said land, including, without limitation, any land lying in the bed of any street, road, alley, or other public way, open or proposed and any strips and rights of way adjoining said land (including, without limitation, all riparian and other rights in and to submerged lands), if any.

......

ELEGAL-6/24/93-MAB

D(4-13)33 COD **Arizona Department of Water Resources** Groundwater Management Support Section P.O. Box 458 • Phoenix, Arizona 85001-0458 Request to Change Well Information (602) 417-2470 • (800) 352-8488 M 15 E ß www.water.az.gov Review instructions prior to completing form in black or blug U FILE NUMBER 2 0 لار، رز ÷ You must include with your Notice: WELL REGISTRATION NUMBER check or money order for any required fee(s) 55 - 645 887 Authority for fee: A.A.C. R12-15-151(B)(4)(a), A.R.S. § 4 Information Management ** PLEASE PRINT CLEARLY ** SECTION 1. REGISTRY INFORMATION , and the state of the second s Location of Well Well Owner FULL NAME OF COMPANY, ORGANIZATION, OR INDIVIDUAL WELL LOCATION ADDRESS (IF ANY) HWV E. FLORENCE-KELVIN D FOR SECURITY PURPOSES THIS DOCUMENT HAS VISIBLE & FLUORESCENT FIBERS & A TRUE WATERMARK-HOLD TO LIGHT TO VIEW 72030148 CHICAGO TITLE INSURANCE COMPANY 2900 W. Ray Road, Suite 4 Company Bank 91-574/1221 2850 FAST CAME BACK BOAD, NO. 140 Chandler AZ 85224 480/899-0201 JANUARY 18, 2005 PHOENIX AZ 85018 1.20% 100 ** K.? · FILE NO. SUB LOCK CLOSER ក្រាន់ខ្ TSCTS 001 07 HOEKSTRAM 002424502 States a sector man Pa TEN AND 00/100 \$10.00 To the Arizona Department of Water Resources ** Order of Groundwater Management Support Section ** P.O. Box 458 *** Phoenix, AZ 85001-0458 ** 0 E. Florence-Kelvin Hwy. Memo THE FACE OF THIS DOCUMENT HAS A COLORED BACKGROUND ON WHITE PAPER. SECTION 3. STATEMENT OF CHANGE OF WELL OWNERSHIP (\$10 Fee Required) \$10 FEE If this change pertains to more than one well and the names are the same, only one \$10 fee is required. Previous Well Owner New Well Owner teres. *1.x1 FULL NAME OF COMPANY, ORGANIZATION, OR INDIVIDUAL FULL NAME OF COMPANY, ORGANIZATION, OR INDIVIDUAL H.Z. LLC F.G. LEG RANCH PARTNERSHIP MAILING ADDRESS MAILING ADDRESS 17730 E. GOLDEN 1943 · TULSA STREET E CITY / STATE / ZIP CODE CITY / STATE / ZIP CODE HOLD CANVON TANDLER CONTACT PERSON NAME AND TITLE CONTACT PERSON NAME ٧P DIETER BREDEMANN. LAUF MANAGING MENDER NINOS

 TELEPHONE NUMBER
 FAX
 TELEPHONE NUMBER
 FAX

 (480)474-9001
 (480)219-3981

 SECTION 4. CHANGE OF WELL INFORMATION (No Fee Required)
 NO FEE

NOTE: Applies only to wells that have already been drilled. For proposed wells, an amended Notice of Intent to Drill a Well must be filed.
EXPLAIN

I HEREBY CERTIFY that the above statements are true to the best	of my knowledge and belief.	
TYPE OR PRINT NAME AND TITLE	SIGNATURE OF WELL OWNER	, DATE
DIETER BRETEMANN-LAUFE V.P.	Breeleman - Houff	1/1/15
DWR 55-714 (REV(SED 02/20/03) Race 1 of 1		

(602) 417-247 www.water.az	 ◆ Phoenix, Arizona 85001-0458 ○ ◆ (800) 352-8488 ○ ○ □ □ □ □ □ 	Request to Ch	
 Review instructions pr You <u>must</u> include with check or money or Authority for fee: A.A.C. R1 		UL 2 9 2002	FILE NUMBER WELL REGISTRATION NUMBER 55 - 645883
** PLEASE PRINT CLEAF SECTION 1. REGISTRY	RLY ** REC	CORDS MGT	
Well Owner Full NAME OF COMPANY, ORGAN		Location of Well WELL LOCATION ADDRESS (IF A	NY)
	FEY ANN ALDRIDGE	TOWNSHIP (N/S) RANGE (E/W) SEC	
POBOX 730 CITY/STATE/ZIP CODE		45 13E 3	33 <u>C 14</u> D 14 D 14 LONGITUDE
ORACLE, AZ	<u>85623</u>	COUNTY ASSESSOR'S PARCEL I	"N ° ' "W
ORACLE AZ CONTACT PERSON NAME AND TIT TESSE ALDRIDG TELEPHONE NUMBER	R-OWNER	BOOK	096 PARCEL
520-896-2965	520-896-2592	COUNTY WHERE WELL IS LOCAT	
Type of Request (CHECK OF Change of Well Drilling (Fill out Section 2)	NE) Contractor Z. Change of W (Fill out Section		Change of Well Information ation, use, etc.) (<i>Fill out Section 4</i>)
SECTION 2 REQUEST T	O CHANGE WELL DRILLING (CONTRACTOR (\$10 Fee Be	quired) \$10 FEE
		and the second	
	a well, the Department must receive		ation to the new
drilling firm <u>prior to</u> the c	ommencement of well drilling or aba	indonment.	ann ann an Saine ann an Saine
drilling firm <u>prior to</u> the c Current Well Drilling Cor	ommencement of well drilling or aba <u> tractor</u> 		actor
drilling firm <u>prior to</u> the c Current Well Drilling Cou FULL NAME OF COMPANY, ORGAN	ommencement of well drilling or aba <u> tractor</u> 	Andonment. New Well Drilling Contr FULL NAME OF COMPANY, ORG/	ANIZATION, OR INDIVIDUAL
drilling firm <u>prior to</u> the c Current Well Drilling Co FULL NAME OF COMPANY, ORGAN	ommencement of well drilling or aba <u> tractor</u> 	andonment. New Well Drilling Contr	actor
drilling firm <u>prior to</u> the c Current Well Drilling Coi FULL NAME OF COMPANY, ORGAN DWR LICENSE NUMBER	ommencement of well drilling or aba <u> tractor</u> 	Andonment. New Well Drilling Contr FULL NAME OF COMPANY, ORG/	ANIZATION, OR INDIVIDUAL
drilling firm <u>prior to</u> the c Current Well Drilling Co FULL NAME OF COMPANY, ORGAT DWR LICENSE NUMBER TELEPHONE NUMBER SECTION 3. STATEMEN	ommencement of well drilling or aba Itractor IZATION, OR INDIVIDUAL FAX FAX FOF CHANGE OF WELL OWN	INDERSEMENT (\$10 Fee Required)	ANIZATION, OR INDIVIDUAL ROC LICENSE CATEGORY FAX \$10 FEE
drilling firm <u>prior to</u> the c Current Well Drilling Co FULL NAME OF COMPANY, ORGAN DWR LICENSE NUMBER TELEPHONE NUMBER SECTION 3. STATEMEN If this change pertains to Previous Well Owner	ommencement of well drilling or aba Itractor IZATION, OR INDIVIDUAL FAX FAX FOF CHANGE OF WELL OWN more than one well and the names	INDEXT IN CONTRACT OF COMPANY, ORGAN IN OMPANY, ORGANI INCOM	ANIZATION, OR INDIVIDUAL ROC LICENSE CATEGORY FAX Store Roc License Category FAX FAX Store Roc License Category FAX FAX FAX Roc License Category FAX FAX FAX FAX Roc License Category FAX
drilling firm <u>prior to</u> the c Current Well Drilling Con FULL NAME OF COMPANY, ORGAN DWR LICENSE NUMBER TELEPHONE NUMBER SECTION 3. STATEMEN If this change pertains to Previous Well Owner FULL NAME OF COMPANY, ORGAN JFESSE C + SHIRZ	ommencement of well drilling or aba Itractor IZATION, OR INDIVIDUAL FAX FAX FOF CHANGE OF WELL OWN more than one well and the names	New Well Drilling Contr FULL NAME OF COMPANY, ORG/ DWR LICENSE NUMBER DWR LICENSE NUMBER TELEPHONE NUMBER ERSHIP (\$10 Fee Required) are the same, only one \$10 fee New Well Owner FULL NAME OF COMPANY, ORG/ COLONIA REVO	ANIZATION, OR INDIVIDUAL ROC LICENSE CATEGORY FAX Store Roc License Category FAX FAX Store Roc License Category FAX FAX FAX Roc License Category FAX FAX FAX FAX Roc License Category FAX
drilling firm <u>prior to</u> the c Current Well Drilling Con FULL NAME OF COMPANY, ORGAN DWR LICENSE NUMBER TELEPHONE NUMBER SECTION 3. STATEMEN If this change pertains to Previous Well Owner FULL NAME OF COMPANY, ORGAN JFESSE C + SHIRZ MAILING ADDRESS	T OF CHANGE OF WELL OWN	Indonment. New Well Drilling Contr FULL NAME OF COMPANY, ORG/ DWR LICENSE NUMBER TELEPHONE NUMBER TELEPHONE NUMBER ERSHIP (\$10 Fee Required) are the same, only one \$10 fee New Well Owner FULL NAME OF COMPANY, ORG/ COLONIA RF.VC MAILING ADDRESS	ANIZATION, OR INDIVIDUAL ROC LICENSE CATEGORY FAX FAX Store Store ANIZATION, OR INDIVIDUAL
drilling firm <u>prior to</u> the c Current Well Drilling Con FULL NAME OF COMPANY, ORGAN DWR LICENSE NUMBER TELEPHONE NUMBER SECTION 3. STATEMEN If this change pertains to Previous Well Owner FULL NAME OF COMPANY, ORGAN JF255F C + SHIR2 MAILING ADDRESS PO BOX 730 CITY / STATE / ZIP CODE	Image: Constraint of well drilling or abaan ITACTOR NIZATION, OR INDIVIDUAL FAX I OF CHANGE OF WELL OWN I more than one well and the names NIZATION, OR INDIVIDUAL VIZATION, OR INDIVIDUAL DET A CALDRIDGE	Indonment. New Well Drilling Contr FULL NAME OF COMPANY, ORG/ DWR LICENSE NUMBER TELEPHONE NUMBER TELEPHONE NUMBER ERSHIP (\$10 Fee Required) are the same, only one \$10 fee New Well Owner FULL NAME OF COMPANY, ORG/ COLOANA RE.VC MAILING ADDRESS PO BOX 722 CITY / STATE / ZIP CODE	ANIZATION, OR INDIVIDUAL ROC LICENSE CATEGORY FAX \$10 FEE is required. ANIZATION, OR INDIVIDUAL CLABLE TRUST
drilling firm <u>prior to</u> the c Current Well Drilling Con FULL NAME OF COMPANY, ORGAN DWR LICENSE NUMBER TELEPHONE NUMBER SECTION 3. STATEMEN If this change pertains to Previous Well Owner FULL NAME OF COMPANY, ORGAN JF255F C + SHIR MAILING ADDRESS PO BOX 730 CITY / STATE / ZIP CODE ORACLE, AZ CONTACT PERSON NAME AND TH	Immencement of well drilling or abaat Itractor IZATION, OR INDIVIDUAL FAX FOF CHANGE OF WELL OWN Immore than one well and the names IZATION, OR INDIVIDUAL	Indonment. New Well Drilling Contr FULL NAME OF COMPANY, ORGO DWR LICENSE NUMBER TELEPHONE NUMBER TELEPHONE NUMBER ERSHIP (\$10 Fee Required) are the same, only one \$10 fee New Well Owner FULL NAME OF COMPANY, ORGO COLONIA RE.CO MAILING ADDRESS POBX 722 CITY / STATE / ZIP CODE KEARNY A2 CONTACT PERSON MAME AND T	ANIZATION, OR INDIVIDUAL ROC LICENSE CATEGORY FAX \$10 FEE is required. ANIZATION, OR INDIVIDUAL CLABLE TTRUST - 85837 ITTLE
drilling firm <u>prior to</u> the c Current Well Drilling Con FULL NAME OF COMPANY, ORGAN DWR LICENSE NUMBER TELEPHONE NUMBER SECTION 3. STATEMEN If this change pertains to Previous Well Owner FULL NAME OF COMPANY, ORGAN JESSE (+ SH)B2 MAILING ADDRESS PO BOX 730 CITY / STATE / ZIP CODE ORACLE, AZ CONTACT PERSON NAME AND TH JESSE ALDRID TELEPHONE NUMBER	TOF CHANGE OF WELL OWN TOF CHANGE OF WELL OWN more than one well and the names NIZATION, OR INDIVIDUAL DET A ALDRIDGE SEG 23 LE CE -OLIMER FAX	New Well Drilling Contr FULL NAME OF COMPANY, ORG/ DWR LICENSE NUMBER DWR LICENSE NUMBER TELEPHONE NUMBER ERSHIP (\$10 Fee Required) are the same, only one \$10 fee New Well Owner FULL NAME OF COMPANY, ORG/ COLUANA RF. VC MAILING ADDRESS PO BOX 722 CITY / STATE / ZIP CODE KFARAY DIFTER- BREDETJ/ TELEPHONE NUMBER	ANIZATION, OR INDIVIDUAL ROC LICENSE CATEGORY FAX \$10 FEE is required. ANIZATION, OR INDIVIDUAL ANIZATION, OR INDIVIDUAL ANIZATION, OR INDIVIDUAL ANIZATION, OR INDIVIDUAL ANIZATION, OR INDIVIDUAL ANIZATION, OR INDIVIDUAL STRUSTEE FAX
drilling firm <u>prior to</u> the c Current Well Drilling Con FULL NAME OF COMPANY, ORGAN DWR LICENSE NUMBER TELEPHONE NUMBER SECTION 3. STATEMEN • If this change pertains to Previous Well Owner FULL NAME OF COMPANY, ORGAN JESSE (+ SH)R MAILING ADDRESS PO BOX 730 CITY / STATE / ZIP CODE ORACLE, AZ CONTACT PERSON NAME AND TH JESSE ALDRID TELEPHONE NUMBER 500-896-3965	ommencement of well drilling or aba Itractor IZATION, OR INDIVIDUAL FAX FOF CHANGE OF WELL OWN more than one well and the names IZATION, OR INDIVIDUAL DET A ALDRIDGE SEG 623 LE SE -OLJAR FAX FAX FAX 500-896-2592	New Well Drilling Contr FULL NAME OF COMPANY, ORG/ DWR LICENSE NUMBER DWR LICENSE NUMBER TELEPHONE NUMBER ERSHIP (\$10 Fee Required) are the same, only one \$10 fee New Well Owner FULL NAME OF COMPANY, ORG/ COLOANA RF. VC MAILING ADDRESS POBOX 722 CITY / STATE / ZIP CODE KFARAY A2 CONTACT PERSON MAME AND T D/FTFR- BREDETS/ TELEPHONE NUMBER	ANIZATION, OR INDIVIDUAL ROC LICENSE CATEGORY FAX \$10 FEE is required. ANIZATION, OR INDIVIDUAL ANIZATION, OR INDIVIDUAL ANIZATIONANA ANIZATIONANA ANIZATIONANA ANIZ
drilling firm <u>prior to</u> the c Current Well Drilling Con FULL NAME OF COMPANY, ORGAN DWR LICENSE NUMBER TELEPHONE NUMBER SECTION 3. STATEMEN • If this change pertains to Previous Well Owner FULL NAME OF COMPANY, ORGAN JFESSE C. L. SHIRE MAILING ADDRESS PO BOX 730 CITY / STATE / ZIP CODE ORACLE AZ CONTACT PERSON NAME AND TH JESSE ALDRID TELEPHONE NUMBER 570-896-7965 SECTION 4. CHANGE OI	The formation of the second s	New Well Drilling Contr FULL NAME OF COMPANY, ORG/ DWR LICENSE NUMBER DWR LICENSE NUMBER TELEPHONE NUMBER ERSHIP (\$10 Fee Required) are the same, only one \$10 fee New Well Owner FULL NAME OF COMPANY, ORG/ COLONIA RF./C MAILING ADDRESS PO BOX 772 CITY/STATE / ZIP CODE KFARNY A2 CONTACT PERSON NAME AND T DIFTTER- BREDETT/ TELEPHONE NUMBER GOG - 292 - 24 5 e Required)	ANIZATION, OR INDIVIDUAL ROC LICENSE CATEGORY FAX \$10 FEE is required. ANIZATION, OR INDIVIDUAL ANIZATION, OR INDIVIDUAL ANIZATION, OR INDIVIDUAL ANIZATION, OR INDIVIDUAL ANIZATION, OR INDIVIDUAL ANIZATION, OR INDIVIDUAL STRUSTEE FAX
drilling firm <u>prior to</u> the c Current Well Drilling Con FULL NAME OF COMPANY, ORGAN DWR LICENSE NUMBER TELEPHONE NUMBER SECTION 3. STATEMEN • If this change pertains to Previous Well Owner FULL NAME OF COMPANY, ORGAN JFESSE C + SHIRE MAILING ADDRESS PO BOX 730 CITY / STATE / ZIP CODE ORACLE AZ CONTACT PERSON NAME AND TH JESSE ALDRID TELEPHONE NUMBER 570-896-7965 SECTION 4. CHANGE OF IOTE: Applies only to wells to	ommencement of well drilling or aba htractor NZATION, OR INDIVIDUAL FAX FOF CHANGE OF WELL OWN more than one well and the names NZATION, OR INDIVIDUAL DET A. ALDRIDGE S5623 TE S5623 TE S5623 TE S5623 TE S5623 TE S5623 TE S5623 TE S5623 TE S5623 TE S5623 TE S5623 TE S5623 TE S5623 TE S5623 TE S5623 TE S5623 TE S5623 TE S5623 TE S5623 TE S5623 TE S5623 TE S5623 TE S5623 TE S5623 TE S5623 TE S5623 TE S5623 TE S5623 TE S5623 TE S5623 TE S5623 TE S5623 TE S5623 TE S5623 TE S5623 TE S5623 TE S5623 TE S5623 TE S5623 TE S5623 TE S5623 TE S5623 TE S5623 TE S5623 TE S5623 TE S5623 TE S5623 TE S5623 TE S5623 TE S5623 TE S5623 TE S5623 TE S5623 TE S5623 TE S5623 TE S5623 TE S5623 TE S5623 TE S5623 TE S5623 TE S5623 TE S5623 TE S5623 TE S5623 TE S5623 TE S5623 TE S5623 S563 S563 S563 S563 S563 S563 S563 S563 S563 S563 S563 S563 S563 S563 S563 S563 S563 S563 S563 S563 S563 S563 S563 S563 S563 S563 S563 S563 S563 S563 S563 S563 S563 S563 S563 S563 S563 S563 S563 S563 S563 S563 S563 S563 S563 S563 S563 S563 S563 S563 S563 S563 S563 S563 S563 S563 S563 S563 S563 S563 S563 S563 S563 S563 S563 S563 S563 S563 S563 S563 S563 S563 S563 S563 S563 S563 S563 S563 S563 S563 S563 S563 S563 S563 S563 S563 S563 S563 S563 S563 S563 S563 S563 S563 S563 S563 S563 S563 S563 S563 S563 S563 S563 S563 S563 S563 S563 S563 S5	New Well Drilling Contr FULL NAME OF COMPANY, ORG/ DWR LICENSE NUMBER DWR LICENSE NUMBER TELEPHONE NUMBER ERSHIP (\$10 Fee Required) are the same, only one \$10 fee New Well Owner FULL NAME OF COMPANY, ORG/ COLONIA RF./C MAILING ADDRESS PO BOX 772 CITY/STATE / ZIP CODE KFARNY A2 CONTACT PERSON NAME AND T DIFTTER- BREDETT/ TELEPHONE NUMBER GOG - 292 - 24 5 e Required)	ANIZATION, OR INDIVIDUAL ROC LICENSE CATEGORY FAX \$10 FEE is required. ANIZATION, OR INDIVIDUAL CLABLE TRUST - 85237 ITLE WAN -LAUFF TRUSTEE FAX NO FEE
drilling firm <u>prior to</u> the c Current Well Drilling Con FULL NAME OF COMPANY, ORGAN DWR LICENSE NUMBER TELEPHONE NUMBER SECTION 3. STATEMEN If this change pertains to Previous Well Owner FULL NAME OF COMPANY, ORGAN JESSE <u>C + SHIR</u> MAILING ADDRESS PO BOX 730 CITY / STATE / ZIP CODE <u>ORACLE</u> , AZ CONTACT PERSON NAME AND TH JESSE <u>ALDRID</u> TELEPHONE NUMBER 500-896-3965 SECTION 4. CHANGE OI IOTE: Applies only to wells t EXPLAIN <u>CORRECT</u>	Image: Commencement of well drilling or abaat Image: Commen	New Well Drilling Contr FULL NAME OF COMPANY, ORG/ DWR LICENSE NUMBER TELEPHONE NUMBER TELEPHONE NUMBER ERSHIP (\$10 Fee Required) are the same, only one \$10 fee New Well Owner FULL NAME OF COMPANY, ORG/ COLDANA DRESS POBX 772 CITY/STATE / ZIP CODE KFARMY, A2 CONTACT PERSON MAME AND T DIFETER- BREDETS/ TELEPHONE NUMBER GOD - 292 - 245 e Required) proposed wells, an amended Not	ANIZATION, OR INDIVIDUAL ROC LICENSE CATEGORY FAX \$10 FEE is required. ANIZATION, OR INDIVIDUAL CLABLE TRUST - 85237 ITLE WAN -LAUFF TRUSTEE FAX NO FEE
drilling firm <u>prior to</u> the c Current Well Drilling Con FULL NAME OF COMPANY, ORGAN DWR LICENSE NUMBER TELEPHONE NUMBER SECTION 3. STATEMEN If this change pertains to Previous Well Owner FULL NAME OF COMPANY, ORGAN JESSE <u>C + SHIR</u> MAILING ADDRESS PO BOX 730 CITY / STATE / ZIP CODE <u>CRACLE</u> , AZ CONTACT PERSON NAME AND TH JESSE <u>ALDRID</u> TELEPHONE NUMBER 500-896-3965 SECTION 4. CHANGE ON IOTE: Applies only to wells th EXPLAIN <u>CORRECT</u>	Image: commencement of well drilling or abare Image: commencement of the bare Image: comment of the bare	New Well Drilling Contr FULL NAME OF COMPANY, ORG/ DWR LICENSE NUMBER TELEPHONE NUMBER TELEPHONE NUMBER ERSHIP (\$10 Fee Required) are the same, only one \$10 fee New Well Owner FULL NAME OF COMPANY, ORG/ COLDANA DRESS POBX 772 CITY/STATE / ZIP CODE KFARMY, A2 CONTACT PERSON MAME AND T DIFETER- BREDETS/ TELEPHONE NUMBER GOD - 292 - 245 e Required) proposed wells, an amended Not	ANIZATION, OR INDIVIDUAL ROC LICENSE CATEGORY FAX \$10 FEE is required. ANIZATION, OR INDIVIDUAL CLABLE TRUST - 85237 ITLE WAN -LAUFF TRUSTEE FAX NO FEE

	DEPARTMENT OF WATER 99 east virginia a phoenix, arizona	VENUE	WATER	Y 21 1982 PEP I. Or RESOURCES
	REGISTRATION OF EX	ISTING WELLS	<u>s</u> 📎	TEILIE
	READ INSTRUCTIONS ON BACK OF THIS		COMPLETING	
	PRINT OR TYPE – FILE	IN DUPLICATE		
		FO	R OFFICE USE ON	<u>U8</u>
	REGISTRATION FEE (CHECK ONE)	REGISTRATION	NO. 55-645	883
E,	XEMPT WELL (NO CHARGE)		<u>(-13)33 C</u>	
	ON-EXEMPT WELL - \$10.00	FILED 5-2/ (DA	1-82 AT 9	(TIME)
		INA		
_	Name of Registrant;	АМА		
-	1. f. Crowder & Sons			
	(Addings)	ung a	Ain (Sett)	85237 (Zip)
N	GADD: RRI BOX 146 JLIFF C File and/or Control Number under previous groundwat		(3(8))	(Z(p)
•	DC 4-13) 33C.A 35-			
	(File Number) (Control Numbe	.,		
•	a. The well is located within the $ME \frac{1}{5} \frac{5}{10}$			
	of Township <u>4-5 N/S</u> , Range County of <u>Primal</u>		<u>/W</u> , G & SRB	& M, in the
	V			
	b. If in a subdivision: Name of subdivision			
	b. If in a subdivision: Name of subdivision Lot No, Address			,
•	b. If in a subdivision: Name of subdivision			
•	 b. If in a subdivision: Name of subdivision	- stockwater - dom	nestic - municip	,
	b. If in a subdivision: Name of subdivision Lot No, Address	- stockwater - dom	nestic - municip	,
	 b. If in a subdivision: Name of subdivision	- stockwater - dom rell	nestic - municip 	,
	 b. If in a subdivision: Name of subdivision	- stockwater - dom rell	nestic - municip 	,
-	 b. If in a subdivision: Name of subdivision	- stockwater - dom rell	nestic - municip 	,
•	 b. If in a subdivision: Name of subdivision	- stockwater - dom rell tem 1, check this (City)	nestic - municip box I	oal - industrial)
•	b. If in a subdivision: Name of subdivision Lot No, Address The principal use(s) of water (Examples: irrigation <i>Mothwater</i> If for irrigation use, number of acres irrigated from w Owner of land on which well is located. If same as I (Address) Well data (If data not available, write N/A) a. Depth of Well40	- stockwater - dom rell tem 1, check this (City)	nestic - municip box I	oal - industrial)
•	b. If in a subdivision: Name of subdivision	- stockwater - dom rell tem 1, check this (City) feet inches	nestic - municip box I	oal - industrial)
	b. If in a subdivision: Name of subdivision	- stockwater - dom rell tem 1, check this (City) feet feet	nestic - municip box I	oal - industrial)
	b. If in a subdivision: Name of subdivision Lot No, Address The principal use(s) of water (Examples: irrigation <i>Mothwater</i> If for irrigation use, number of acres irrigated from w Owner of land on which well is located. If same as l (Address) Well data (If data not available, write N/A) a. Depth of Well <i>40</i> b. Diameter of casing c. Depth of casing d. Type of casing	- stockwater - dom rell tem 1, check this (City) (City) feet feet feet feet 	hestic - municip box [2] (State)	oal - industrial)
	b. If in a subdivision: Name of subdivision	- stockwater - dom rell tem 1, check this (City) feet feet feet sallons p	nestic - municip box I (State)	val - industrial)
•	b. If in a subdivision: Name of subdivision Lot No, Address The principal use(s) of water (Examples: irrigation <i>Stockwatur</i> If for irrigation use, number of acres irrigated from w Owner of land on which well is located. If same as I (Address) Well data (If data not available, write N/A) a. Depth of Well b. Diameter of casing c. Depth of casing d. Type of casing e. Maximum pump capacity f. Depth to water g. Date well completed	- stockwater - dom rell tem 1, check this (City) feet feet feet sallons p	nestic - municip box I (State)	val - industrial) (Zip)
-	b. If in a subdivision: Name of subdivision Lot No, Address The principal use(s) of water (Examples: irrigation <i>Mothwatu</i> If for irrigation use, number of acres irrigated from w Owner of land on which well is located. If same as l (Address) Well data (If data not available, write N/A) a. Depth of Well b. Diameter of casing c. Depth of casing d. Type of casing e. Maximum pump capacity f. Depth to water g. Date well completed(Month) (Day)	- stockwater - dom rell tem 1, check this (City) feet feet feet gallons p feet belo 7.4.0 (Year)	nestic - municip box I (State)	val - industrial)
-	b. If in a subdivision: Name of subdivision Lot No, Address The principal use(s) of water (Examples: irrigation <i>Mothwatu</i> If for irrigation use, number of acres irrigated from w Owner of land on which well is located. If same as l (Address) Well data (If data not available, write N/A) a. Depth of Well (Address) Well data (If data not available, write N/A) a. Depth of Well c. Depth of casing c. Depth of casing d. Type of casing e. Maximum pump capacity f. Depth to water g. Date well completed (Month) (Day) The place(s) of use of water. If same as Item 3, check	- stockwater - dom rell tem 1, check this (City) feet feet feet feet belo 740 (Year)	hestic - municip box [2] (State) eer minute. ww land surface	val - industrial) (Zip)
	b. If in a subdivision: Name of subdivision	- stockwater - dom rell tem 1, check this (City) feet feet feet gallons p feet belo ? 40 (Year)	hestic - municip box [val - industrial)
	b. If in a subdivision: Name of subdivision Lot No, Address The principal use(s) of water (Examples: irrigation <i>Mothwatu</i> If for irrigation use, number of acres irrigated from w Owner of land on which well is located. If same as l (Address) Well data (If data not available, write N/A) a. Depth of Well (Address) Well data (If data not available, write N/A) a. Depth of Well c. Depth of casing c. Depth of casing d. Type of casing e. Maximum pump capacity f. Depth to water g. Date well completed (Month) (Day) The place(s) of use of water. If same as Item 3, check	- stockwater - dom rell tem 1, check this (City) feet feet feet gallons p feet belo ? 40 (Year)	hestic - municip box [val - industrial) (Zip)
-	b. If in a subdivision: Name of subdivision	- stockwater - dom rell	hestic - municip box (State) (State) er minute. w land surface Range Range	val - industrial) (Zip)

· ·

INSTRUCTIONS FOR COMPLETING REGISTRATION FORM

General Instructions

- A person who owns an "Existing Well" shall register the well, pursuant to A.R.S. 45-593, by filing this form in <u>duplicate</u> with the Department of Water Resources not later than midnight June 14, 1982. The form must be completed and signed. Failure to do so will constitute a violation of A.R.S. 45-593, and may subject the well owner to injunction and/or civil penalties, pursuant to A.R.S. Title 45, Article 12.
- 2. An "Existing Well" means, (1) a well which was drilled on or before June 12, 1980 and which is not abandoned or sealed, or (2) a well which was not completed on or before June 12, 1980, but for which a Notice of Intention to Drill was on file with the Arizona Water Commission on or before June 12, 1980.
- 3. No registration fee is required for Exempt Wells. A \$10.00 registration fee must accompany registration forms for all Non-Exempt Wells.
- 4. An "Exempt Well" means a well having a pump with a maximum capacity of not more than 35 gallons per minute which is used to withdraw groundwater. An Exempt Well may include the non-commercial irrigation of not more than 1 acre of land.
- 5. A "Non-Exempt Well" means a well that is not an "Exempt Well".

INSTRUCTIONS FOR REGISTRATION QUESTIONS

- The Registrant must be the owner of the well and may be an individual, public or private corporation, company, partnership, firm, association, society, estate, trust, any other private organization or enterprise, the United States, any state, territory or country or a governmental entity, political subdivision or municipal corporation organized under or subject to the constitution and laws of this State.
- If you own an existing irrigation well drilled at any time, or any other type of well drilled on or after June 20, 1968, you should have an assigned control and/or file number. Write these numbers in item 2. If you do not know the number, please explain the reason on the form or on an attached sheet.
- 3. a. Fill in the Section, Township and Range in all cases if it is available.
 - b. If the well is in a subdivision and you have this information, give the subdivision name, Lot Number, and Address.
- 4. Show all purposes for which the water is used.
- 5. If the well is used for irrigation, give the number of acres irrigated in 1980 from the well.
- 6. If the owner of the land is an individual, give the last name, first name, middle initial. If the owner of the land is a corporation, partnership, firm, etc., fill in the appropriate title.
- 7. Complete the section on Well Data with the most accurate information available to you. If the data is not available, write N/A in the blanks.
- 8. Give the legal description of the place of use of the water. If place of use is in a subdivision and legal description is not available, give the subdivision name, Lot Number and/or address on the blank line.
- 9. The person in whose name a well is registered shall notify the Department of any change in ownership and shall keep all information on the registration record current and accurate. A form entitled "Change of Well Information/Ownership" is available for this purpose. A blank form will be furnished with the returned duplicate copy of the registration form.

CHANGE OF WELL DRILLER AND AMENDING 1. <u>CHANGE OF WELL INFORMATION</u> NOTE: If the location of the proposed well changes after	INFORMATION PREVI	OUSLY FILED. NO FEE REQUIRE
CHANGE OF WELL DRILLER AND AMENDING		
<u>SAVE THIS FORM</u> TO REPORT FUTURE CHANG CHANGE IN WELL DATA SUCH AS PUMP CAPA		
and accurate. Well data and ownership changes must be	submitted within thirty (30) days after changes take place
address with applicable fee. <u>NOTE</u> : A.R.S.§45- of well ownership and that the new owner is required to	-	
Please complete the appropriate section of	e.	NUT IN AN AND A REAL PROPERTY OF A
OWNERSHI	P * DRILLER	CELLATIONS DIV
REQUEST FORM TO CHAN		IATION
Phoenix, Arizona 85004 Tel	ephone (602) 417-2470	MPR 2 5 1995
•	North Third Street	OURCES IVE

-

2. <u>STATEMENT OF CHANGE OF WELL OWNERSHIP</u>

.

\$10.00 FEE REQUIRED

If this change consists of more than one well and the names are common: attach a \$10.00 fee. Otherwise, each well requires a separate \$10.00.

SHIRLEY A- ALDRIDGE I, JESSE C. ALDRIDGE, state that I am the Pr	eviou s/New Owr	ner of the well d	escribed below:
$\frac{1}{10 \text{ acre}} \frac{1}{40 \text{ acre}} \frac{5}{160 \text{ acre}} \frac{5}{4}$; Section <u>33</u> T	ownship <u>45</u>		
Well Registration No. 55- <u>645883</u>	File No		(If known)
<u>T. J. CROWDER + SONS</u> PRINT Previous Owner's Name	<u>JESSE</u> PRINT New Ov	A. ALDR <u>C.</u> ALDR wner's Name	ZIDGE
<u>RRIBOX146</u> Mailing Address	PO BOX Mailing Address		
<u>ILIFF CO 80736</u> City State Zip	<u>KEARNY</u> City	A-2 State	<u>85237</u> Zip
Telephone	<u>607 - 9</u>	18-9108	
Date <u>4-25-95</u> Signature of Pressions/New Well Owner. DWR-55-71-8/94(Rev)	$\hat{\Box}$	eas	deis
D W K-JJ-11-0/94(KCV)	\mathcal{O}		

.

Operations Division, 500 North Third Street Phoenix, Arizona 85004 Telephone (602) 417-2470

3. **REQUEST TO CHANGE WELL DRILLER**

\$10.00 FEE REQUIRED FOR EACH WELL

This request must be received by this Department and the Drill Card issued to the <u>new drilling firm</u> <u>PRIOR</u> to the drilling or completion of any well.

Well Registration No. 55		File No
Original Well Driller		New Well Driller
Mailing Address		Mailing Address
ADWR License Number		ADWR License Number
R.O.C. License Number		R.O.C. License Number
Typed or Printed Name of Well Owner	Signature of	Well Owner Date

The fee charge for well ownership and reissue of drill card is authorized by R12-15-151, effective June 30, 1994.

۰.

DWR-55-71-8/94(Rev)

500 North Third Street Phoenix, Arizona 85004 WELL DRILLER REPORT

,

This report should be prepared by the <u>driller</u> in all detail and filed with the Department within 30 days following completion of the well.

1.	ARIZONA PRESTON DRILLING 7902 EAST MCDOWELL ROAD MESA, AZ 85207
2.	Owner Name: Thomas C. Stetcher Address: Phoenix Oz. 85020 City State Zip
3.	Location: <u>5 NS</u> <u>12 EW</u> <u>13</u> 1/4 <u>NU</u> 1/4 <u>NL</u> 1/4 <u>L</u> Township Range Section 10-acre 40-acre 160-acre
4.	Well Registration No. 55- 577652 (Required)
5.	Permit No (If issued)
	DESCRIPTION OF WELL
6	Total depth of holeft.
7	Type of casing <u>Steel + PVC</u>
8.	Diameter and length of casing 6 in from 18" to 45 4/2 in from 0 to 320
9.	Method of sealing at reduction points that Cement growt
	Perforated from 3,80 to 3 20 , from to from to
	Size of cuts $3/16 \times 5$ Number of cuts per foot 5
12.	If screen was installed: Lengthft. Diamin. Type
13.	Method of construction Neiled
	(drilled, gug, driven, bored, jetted, etc)
14.	Date started 18 th <000
15	Date completed Sch. S/At 2000
IJ,	Month Day' Year
16.	Depth to waterft. (If flowing well, so state)
	Describe point from which depth measurements were made, and give sea-level elevation if available
	them top of casing
18.	If flowing well, state method of flow regulation:
19.	Remarks: DO NOT WRITE IN THIS SPACE OFFICE RECORD OFFICE RECORD
	Registration No. 55-577652
	File No. D(5-12) 13 DAB
	Received By Entered By
DWF	-55-55-7/95 (Rev.)
	ANS TOTAL 1 1000

LOG OF WELL

• · · · · · · · · · · · •

Indicate depth at which water was first encountered, and the depth and thickness of water bearing beds. If water is artesian, indicate depth at which encountered, and depth to which it rose in well.

From (feet)	To (feet)	Description of formation material
		Soft decomposed granite) decomposed, granite) decomposed, granite decomposed granite water decomposed granite water
20	40	decomposed granite)
40	260	decomposed, quanite
366	270	decomposed phavite water
270	320	decomposed, quanite Water
	·	

I hereby certify that this well was drilled by me(or under my supervision), and that each and all statements herein contained are true to the best of my knowledge and belief.

Driller Name: ARIZONA PRESTON DRILLING

7902 EAST MCDOWELL ROAD


Street

(480 984-AZ 85207 Zip State Phone No. 111, 2000 Signaturø of Driller Date

ARIZONA DEP GROUNDWATEI MAIL TO: P.O.	R MANAGEM	ENT SUPPO	RT SEC	NON	
MAIL 10. 1.0.	Phone (602)		NA OJUUISI	HJOWK I	
00				DRAAN	
	MPLETIO	N REPORT		MLUUM	us mei
A. Per A.R.S. § 45-600.B, the Completion Report is t well owner.	(Pump Installati o be filed with the Departm	on Report) nent within 30 days after l	nstallation of pu	np equipment	by the registered
B. Drawdown of the water level for a non-flowing w well the shut-in pressure should be measured	ell should be measured I in feet above the land s	in feet after not less than urface or in pounds per s	4 hours of contir quare inch at the	uous operatio land surface.	ns. For a flowing
C. The static groundwater level should be meas	ured in feet from the land	t surface immediately prie	or to the capacity	test.	
D. The tested pumping capacity of the well in gallor after continuous operation for at least 4 hour	ns per minute for a non-flo s and for a flowing well b	owing well should be dete be measuring the natural f	rmined by measu low at the land s	uring the disch urface.	arge of the pump
E. Items 1 and 2 are available from the Notice of	Intent to Drill.				
F. Items 3 and 4 may be available from the drille	r.				
1. REGISTRATION NO: 55- 5776	52	FILE NO:	0(5-12,	13 DA	8
2. LOCATION OF THE WELL:					
$\underline{5}$ N/S) $\underline{12}$ (E/W		1/4 /	<u>)w 14</u>	NE	1/4 <u>SE</u>
Township Range	Section	10-a	cre 4	0-acre	160-acre
3. EQUIPMENT INSTALLED: -					
Kind of pump		Kind of power	FRETRI	e	
Turbine, Submersible, Centrifugal	, etc.		Electric, natu	al gas, gasolin	e, etc.
H.P. Rating of Motor / HP	Pumping Capacity	15	_ Date Pump h	nstalled_ <u>3/</u>	11/00_
4. <u>WELL TEST:</u>					
Test pumping capacity25	Ľ	Date Well Tested	3/1/0	Ð	
Gallons per minute			γ		
Method of Discharge Measurement	WEIR				
include of Discharge measurement		fice, current meter, etc	*		
Static Groundwater Level 2	90	ft. Drawdown	40)	ft.
Total Pumping Lift	·	ft. Drawdown			lbs
			(Flowing V	Well)	
I HEREBY CERTIFY that the above statement	s are true to the best o	f my knowledge and b	elief.		
THOMAS C GITTAND	16 6 111.		Jaco Int	1-	Ranna
Print Well Owner's Name	16 E. KALL	K CK, PT	THE/VIX	<u> </u>	
	Address	City	7	State	Zip
An A Martin	Address	City	7	State	Zip
Signature of Well Owner	602-9	City <u>43-5934</u> Number		State <u>4/10/01</u> Date	2.ip 9

ţ	ANCHIFO				
bWR 55-56 (Rev 1/99)	MAJWERL	May	0	Ĵ	2000

Thomas Fletcher 16 E. Kaler Drive Phoenix, AZ 85020



November 23, 1999

Arizona Department of Water Resources 500 North Third Street Phoenix, Arizona 85004

To Whom it may concern:

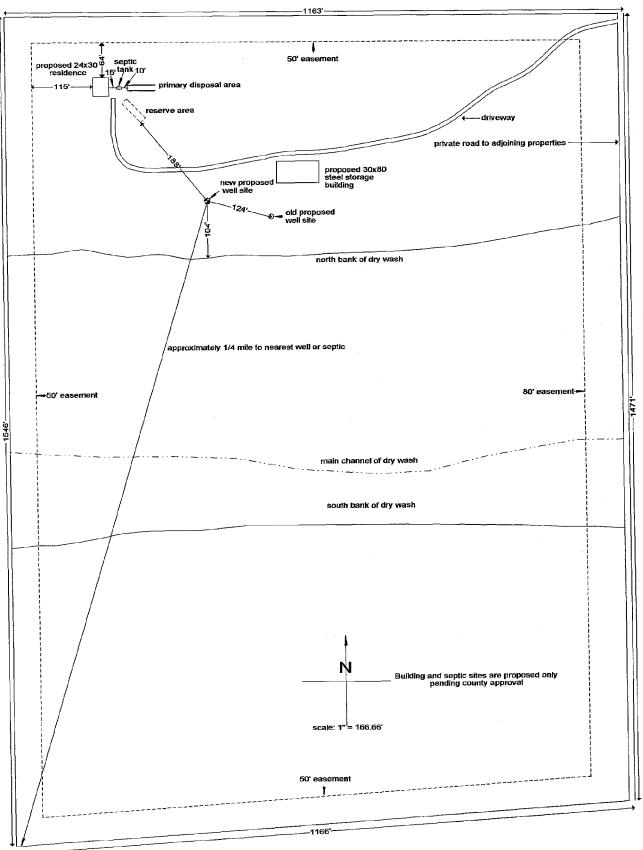
Subject: Registration No. 55-577652

Per my telephone call to your office last week, I'm enclosing an updated plot plan for this proposed well. I have changed the proposed location as indicated on the new plot plan. The new proposed site will be located in the same 10 acre quarter as the old proposed well. As of this date no drilling has taken place. Let me know if anything further is needed in this regard.

Sincerely, an.


Thomas C. Fletcher

D(5-12)13 DAB



*

-



ARIZONA DEPARTMENT OF WATER RESOURCES GROUNDWATER MANAGEMENT SUPPORT SECTION 500 North Third Street Phoenix, Arizona 85004-3903

THIS AUTHORIZATION SHALL BE IN POSSESSION OF THE DRILLER DURING ALL DRILL OPERATIONS

WELL REGISTRATION NO: 55-577652

AUTHORIZED DRILLER: ARIZONA PRESTON DRILLING

LICENSE NO: 619

NOTICE OF INTENTION TO DRILL AN EXEMPT WELL HAS BEEN FILED WITH THE DEPARTMENT BY:

WELL OWNER: THOMAS C FLETCHER 16 E KALER DR PHOENIX, AZ 85020

The well(s) is/are to be located in the:

NW 1/4 of the NE 1/4 of the SE 1/4 Section 13 Township 5 SOUTH Range 12 EAST

No. of wells in this project: 1

THIS AUTHORIZATION EXPIRES AT MIDNIGHT ON THE 4TH DAY OF OCTOBER, 2000.

1

CHIEF, GROUNDWATER MANAGEMENT SUPPORT

THE DRILLER MUST FILE A LOG OF THE WELL WITHIN 30 DAYS OF COMPLETION OF DRILLING



W ١٤ ß D OCT - 5 1999 **ARIZONA DEPARTMENT OF WATER RESOURCES GROUNDWATER MANAGEMENT SUPPORT SECTION** MAIL TO: P. O. BOX 458, PHOENIX, ARIZONA 85001-0458 FOR MORE INFORMATION CALL: MONICA ORTIZ (602)417-247P()UND NOTICE OF INTENTION TO DRILL, DEEPEN, REPLACE OR MODIFY A WELL MGI PLEASE COMPLETE ALL ITEMS IN THE BOX BELOW DOWN TO COUNTY OR LOCAL AUTHORITY ENDORSEMENT. IF ANY WATER FROM THE PROPOSED WELL (LISTED BELOW) WILL BE USED FOR DOMESTIC PURPOSES ON A PARCEL OF LAND 20 OR FEWER ACRES, THE APPLICABLE COUNTY OR LOCAL HEALTH AUTHORITY MUST ENDORSE ALL ITEMS IN THE BOX BEFORE SUBMISSION TO THE DEPARTMENT OF WATER RESOURCES. ITEMS C, D, E, AND F MAY BE AVAILABLE FROM YOUR COUNTY ASSESSOR'S OFFICE. FLETCHER E. KALGR PHOENIX. ØR. HOMAS いちつるつ LANDOWNER'S NAME CURRENT MAILING ADDRESS CITY STATE 7IP B. TELEPHONE NO 602-943-5934 COUNTY ASSESSOR'S PARCEL ID INFORMATION: OFFICIAL d. <u>30/</u> 46 4601 C. WELL LOCATED IN B.40,27 COUNTY SEAL OR BOOK PARCEL # OF ACRES MAP STAMP WELL/LAND LOCATION (MUST BE COMPLETED AS REQUESTED): F. <u>NW 14</u> <u>NE 14</u> <u>SE 14</u> OF SECTION <u>13</u> TOWNSHIP <u>5</u> NG RANGE 10AC 160AC COUNTY OR LOCAL AUTHORITY ENDORSEMENT RANGE 2 CHECK ONE: _; INSUFFICIENT INFORMATION TO MAKE DETERMINATION _____; VARIANCE REQUIRED ______ (EXPLANATION ATTACHED) G. RECOMMEND APPROVAL H. DATE AUTHORIZED SIGNATURE TTTLE OWNER OF WELL 10. PLACE OF USE (LEGAL DESCRIPTION OF LAND): NW 4 NE 4 SE 4 SECTION 136. LESSEE OF LAND OF WELLSITE: NAME 160AC 10AC 40AC RNG 12 TWNSHP NS) CURRENT MAILING ADDRESS T MAILING ADDRESS 11. TYPE OF WELL (CHECK ONE): CITY STATE ZIP EXEMPT NON-EXEMPT TELEPHONE NUMBER 602-943-5934 TELEPHONE: 12. CHECK ONE: 2. ACTION REQUESTED 7. PRINCIPLE USE OF WATER: (BE SPECIFIC) RESIDENTIAL V _ COMMERCIAL DRILL NEW WELL DEEPEN brestil MODIFY REPLACE 13. IS THE PROPOSED WELLSITE WITHIN 100 8. OTHER USES OF WATER: (BE SPECIFIC). FEET OF A SEPTIC TANK SYSTEM, SEWER WELL REGISTRATION NO 55-DISPOSAL AREA, LANDFILL, HAZARDOUS MATERIALS OR PETROLEUM/STORAGE FOR A REPLACEMENT WELL PROVIDE: 9. IF USE INCLUDES IRRIGATION, STATE TO AREAS AND TANKS? MAX. CAPACITY OF THE ORIGINAL WELL NEAREST TENTH, THE NUMBER OF ACRES TO YES NO GALLONS PER MINUTE; BE IRRIGATED: DISTANCE FROM THE ORIGINAL WELL: FEET FOR DEPARTMENT USE ONLY 3. CONSTRUCTION WILL START ABOUT: REGISTRATION NO. 55-577652 DATE FILED 10/5/99 MONTH_ DATE FILED. 5-12)13 DAB FILE NO. D 4. TYPE OF CASING FOR PROPOSED WELL: SURFACE CASING: ZIF 80 Q AMA/INA DIAMETER: 0 " DEPTH: DOWNHOLE CASING: Steel S/B W/S TÈLEPHONE I AT DIAMETER: 6 DEPTH 200 4/3" P.V.O. TAJEN 5. DESIGN PUMP CAPACITY: de PROCESSED BY DWR LICENSE NUMBER 10/20/99 DATE MAILED_ ROC LICENSE CATEGORY GALLONS PER MINUTE IN. D.

I STATE THAT THIS NOTICE IS FILED IN COMPLIANCE WITH A.R.S. § 45-596, IS COMPLETE AND CORRECT TO THE BEST OF MY KNOWLEDGE AND BELIEF AND THAT I UNDERSTAND THE LIMITATIONS AND CONDITIONS SET FORTH ON THE REVERSE SIDE OF THIS FORM.

<u>EM</u> 15. TYPE OR PRINT NAME AND TITLE Almon 16. LANDOWNER/LESSEE OF WELLSITE

APPLICATION GUIDELINES

In accordance with Arizona Revise Statutes ("A.R.S.") §§ 41-1008 and 1079. the Department of Water Resources (Department) provides the following information regarding the application review process for authority to drill.

NECESSARY STEPS & INSTRUCTIONS TO OBTAIN DRILLING AUTHORITY

- 1. Pursuant to A.R.S. § 45-596. a person may not drill, cause to be drilled, deepen or modify any well for which a permit is not required without first filing a Notice of Intent to Drill with the Department. Only a well drilling contractor licensed in the State of Arizona or a single well licensee (a person licensed to drill or modify one exempt well on his or her own property) is authorized to drill, deepen or modify a well. Drilling may not begin until the well drilling contractor or licensee has possession of a drilling card at the well site, issued by the Director in the name of the well drilling contractor or licensee, and which authorizes the drilling of the specific well in a specific location. To assist you in understanding the requirements for this application, copies of A.R.S. § 45-596 and Arizona Administrative Code ("A.A.C.") R12-15-810 are available at the Department bookstore (602-417-2450 x7127).
- 2. If replacing, deepening or modifying an existing well, provide the registration number of the existing well in item 2. A replacement well is one located no more than 660 feet from the original well and that is not expected to annually withdraw more groundwater than historically withdrawn from the original well.
- 3. Information to complete items 3, 4, 5 and 14 may be available from your driller.
- 4. Information to complete items 10 and 13 may be available from your County Assessor's Office.
- 5. An exempt well, referred to in Item 11, means a well with a pump with a maximum capacity of not more than thirty-five gallons per minute used primarily for domestic purposes, including the noncommercial irrigation of less than two acres of land.
- 6. If any water from a proposed well on a parcel of twenty or fewer acres will be used for domestic purposes, as defined in § 45-454, the applicant must submit a well side plan of the property. The plan must be on an 8½" x 11" piece of plain paper with representation of the locations of all structures and proximity of adjacent lot lines, to scale. It must include the county assessor's parcel identification number. The plan must show the proposed well location and the location of any septic tank or sewer system that is either located on the property or within one hundred feet of the proposed well site, as well as indicating the measured shortest distance between the proposed well and existing septic tank system. The plan must demonstrate that the well will not be drilled within one hundred feet of any septic or sewer system.
- 7. The site plan must be approved by the county health authority, or by a local health authority in areas where the county health authority has delegated authority to approve septic or sewer systems. Endorsement by the county/local authority is based solely on the best available judgement that the proposed well, as shown on the site plan submitted, is 100 feet or more from all known and visually identifiable sewage treatment systems. It is not a representation that a well placed at this site will be guaranteed as to quantity or quality. In areas where there is no local or county authority that controls installation of septic tanks or sewer systems, or if the health authority is unable to determine whether the proposed well location complies with state and local requirements, the applicant must apply for approval directly to the Department of Water Resources.
- 8. If an individual other than the land owner or lessee signs this notice, an original letter of authorization from the land owner/lessee, stating that the individual has permission to sign this specific notice on his or her behalf, must accompany the notice.
- 9. Please mail two original Notices with original signatures and two site plans and, in accordance with A.R.S. § 45-113, a check or money order (no cash) in the amount of \$10.00 to P. O. Box 458. Phoenix Arizona. 85001-0458, or hand deliver to 500 North Third Street, Phoenix, Arizona.
- 10. Arizona Revised Statute § 45-596(D) provides that the Director of the Department is to determine whether or not all information required on this form has been submitted. If not, the person filing the Notice will be notified, and the drilling or modification of the well may not proceed.
- 11. This form is not applicable for non-exempt wells (those yielding more than thirty-five gallons per minute) within an Active Management Area. Contact Groundwater Management for further information regarding the appropriate notice to file with the Department.

TIME FRAME FOR REVIEW OF YOUR APPLICATION

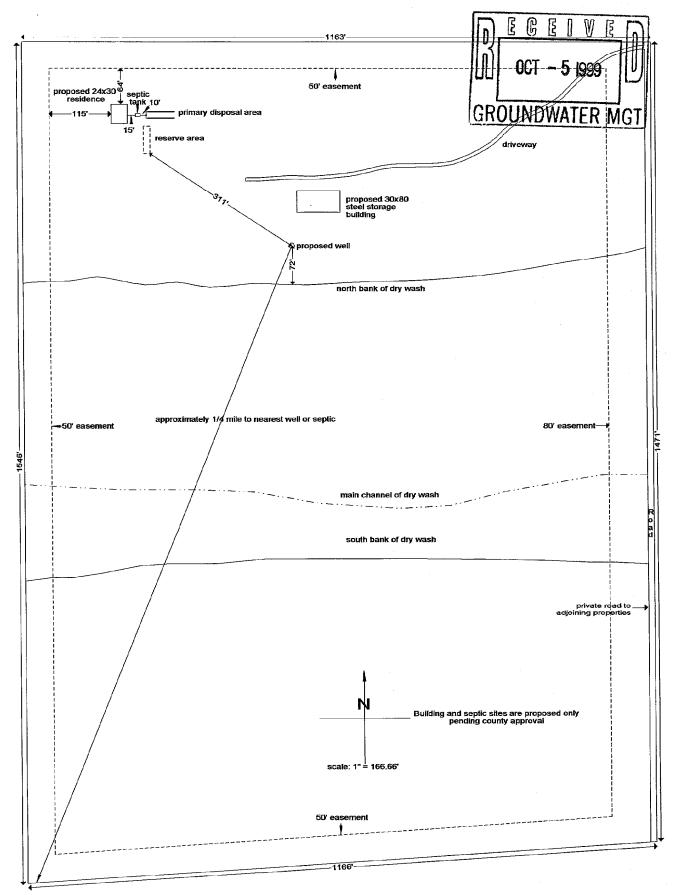
Within 15 days after receipt of your Notice of Intention, the Arizona Department of Water Resources ("Department") will determine whether your application should be granted or denied, unless this time is extended for lack of a complete application. If your application is incomplete, the Department will notify you in writing and will specify what information is necessary to make the application complete. Until the missing information is received, the time frame for review of your application will be suspended. Your application will not be complete until all of the requested information is received. If you do not supply the missing information within sixty (60) days, the Department may deem your application withdrawn and close the file.

At the end of its review, the Department will send you written notice either granting or denying your application for drilling authority. If your application is approved, the Drill Card will be mailed directly to the drilling company. If denied, the Department's notice will state justification for the denial and an explanation of your right to appeal.

CONSTRUCTION AND FOLLOW UP REQUIREMENTS

- 1. Construction and abandonment standards for wells, including abandonment, must be in accordance with Department Regulations. A.R.S. § 45-594 and Arizona Administrative Code R12-15-811 require the well to be constructed with a twenty foot steel surface seal casing, including a one foot steel stickup and one and one-half inches of grout seal, unless a variance is granted (see A.R.S. § 45-596 (G) for procedure to follow in requesting a variance).
- 2. Pursuant to § 45-596(E), the drilling, deepening or modification of the well must be completed within one year of the date of the Notice of Intent. If the well is not completed within one year, a new Notice of Intent must be filed before proceeding with further construction.
- 3. If a well which was originally drilled as an exploration well, a monitor well, a piezometer well or for any use other than domestic use is later proposed to be converted to use for domestic purposes as defined in § 45-454, the well owner must file a Notice of Intention to Drill and comply with the requirements of § 45-596 before the well is converted and any water from that well is used for domestic purposes.
- 4. Within thirty days after installation of pumping equipment, the registered well owner must file a Completion Report with the Department. The person to whom a well is registered also must notify the Department of a change in ownership or a change in data relating to this well.

DWR 55-40 (REV 1/99)



.

500 North Third Street, Phoenix, Arizona 85004 Telephone (602) 417-2470 Fax (602) 417-2422

October 20, 1999



JANE DEE HULL Governor

RITA P. PEARSON Director

THOMAS C FLETCHER 16 E KALER DR PHOENIX, AZ 85020

Registration No. 55-577652 File No.D(5-12) 13 DAB

Dear Well Owner:

Enclosed is a copy of the Notice of Intention (NOI) to drill a well. This NOI, which was recently filed with this Department, is being returned to you as evidence of your compliance with ARS §45-596. The enclosed Completion Report is to be submitted when pump equipment is installed. The Drilling Card and Well Drilling Report form have been sent to your driller. He may not begin drilling until he has received the Drilling Card and it must be displayed on the rig during drilling. If you change drillers, you must supply this Department with the new driller's identity. Please ensure that the driller you select is licensed to drill the type of well you require. All well drillers must pass an examination proving they understand the drilling methods for that particular license, and are familiar with the laws and regulations which govern well construction in Arizona.

If it is necessary to change the location of the proposed well, immediately contact the Department of Water Resources to obtain written permission before proceeding with the drilling. A properly signed, amended Drilling Card <u>must</u> be in the possession of the driller before drilling commences at a different location than originally authorized.

ARS §45-600 requires the registered well owner to submit a completion report within thirty (30) days after the installation of pumping equipment. It also requires the driller to furnish this Department a complete and accurate log of the well within thirty (30) days after completion of drilling. You should insist, and ensure, that both of these are done.

If in the course of drilling a new well, it is determined that the new well cannot be successfully completed as initially intended (dry hole, cave in, lost tools, etc.), the new well must be properly abandoned and a Well Abandonment Completion Report submitted per R12-15-816.F.

Per ARS §45-593 (C), the person to whom a well is registered shall notify this Department of a change in ownership of the well and/or information pertaining to the physical characteristics of the well in order to keep this well registration file current and accurate. We have enclosed a Change of Well Information Form should it be needed in the future. Sincerely.

Carthy Dogo

Dorothy Boggs Water Resource Technician Groundwater Management Support Section

ARIZONA DEPARTMENT OF WATER RESOURC 500 North Third Street Phoenix, Arizona 85004 WELL DRILLER REPORT D(5-12) 13 DBB DECEIVE DOT - 8 1998

This report should be prepared by the <u>driller</u> in all detail and filed with the Department within 30 days following completion of the well.

1.	PRESTON WELL DRILLING
	7902 EAST MCDOWELL ROAD
	MESA, AZ 85207-1227
	$\frac{1}{2}$
2.	Owner Name: //cctareah lever
	Address: Flokence UX. 85232
	City / / State Zip
	In And I while Ale
3.	Location: $\underline{S} \times \underline{N} = \underline{R} \times \underline{E} \times \underline{K} = \underline{R} \times \underline{K} = \underline{K} \times \underline{K} = \underline{K} \times \underline{K} = \underline{K} \times \underline{K} = \underline{K} \times \underline{K} \times \underline{K} = \underline{K} \times \underline{K} \times \underline{K} = \underline{K} \times \underline{K} \times \underline{K} \times \underline{K} = \underline{K} \times \underline{K} \times \underline{K} \times \underline{K} \times \underline{K} = \underline{K} \times \underline{K}$
	Township Range Section 10-acre 40-acre 160-acre
4.	Well Registration No. 55- 570198 (Required)
	Permit No (If issued)
	DESCRIPTION OF WELL
6.	Total depth of hole 295 ft.
7.	Type of casing <u>Skol</u> , $\neq \Psi U$
8.	Diameter and length of casing 6 in. from $\frac{18"}{18"}$ to $\frac{40}{40}$, $\frac{41}{2}$ in from $\frac{151}{15'}$ to $\frac{295}{15'}$
9.	Method of sealing at reduction points Neat Cement grout
	Perforated from < <u>255</u> to <u>295</u> , from to / from to
11.	Size of cuts $3/16 \times 5$ Number of cuts per foot 5
12.	If screen was installed; Length ft. Diam in. Type
13.	
	Method of construction <u>Marleo</u> (drilled, dug, driven, bored, jetted, etc) Date started <u>Sept</u> , <u>SILt</u> <u>1998</u>
14.	Date started Sept, 2/St 1998
	Month Day Year Date completed $23404 + 1998$
15.	Date completed
16	Depth to waterft. (If flowing well, so state)
	Describe point from which depth measurements were made, and give sea-level elevation if available
17.	thom top of Casing
18	If flowing well, state method of flow regulation:
10.	
19.	Remarks:
	DO NOT WRITE IN THIS SPACE
	OFFICE RECORD
	Registration No. 55-570198
	File No. D(5-12) 13 DBB
	Received By 55 55 7/05 (Barr) Entered By
DWR	

LOG OF WELL

Indicate depth at which water was first encountered, and the depth and thickness of water bearing beds. If water is artesian, indicate depth at which encountered, and depth to which it rose in well.

From (feet)	To (feet)	Description of formation material
0	40	Savoy clay brown
48	200	decomposed any iter & clay - provin
200	260	Savoy clay brown decomposed gravite & clay - brown decomposed gravite, clay (tax) water decomposed gravite, water
260	260 295	decomposed againter water

I hereby certify that this well was drilled by me(or under my supervision), and that each and all statements herein contained are true to the best of my knowledge and belief.

Driller Name: PRESTON WELL DRILLING

7902 EA	AST MCDOWEL	<u>L R</u>	OAD	
Street			/	
_MESA,	AZ 85207-1227		602	984-4747
City	State	Z	in d	Phone No.
Bill	Printo	\sum	- D	ct. 6 1998
Signature of	Driller	-	L	Date/
			فا	ig 1 Al otto
			1 - 2 - 1	-

ARIZONA DEPARTMENT OF WATER RESO GROUNDWATER MANAGEMENT SUPPORT S MAIL TO: P. O. BOX 458, PHOENIX, ARIZONA 8 PHONE (602) 417-2470 NOTICE OF INTENTION TO DRILL, DEEPEN, REPLACE (AUG 1 0 1998
PLEASE COMPLETE ALL ITEMS IN THE BOX BELOW DOWN TO COUNTY OR LOCAL AUTHORITY ENDORSEMENT. (LISTED BELOW) WILL BE USED FOR DOMESTIC PURPOSES ON A PARCEL OF LAND 20 OR FEWER ACRES, THE AP AUTHORITY MUST ENDORSE ALL ITEMS IN THE BOX BEFORE SUBMISSION TO THE DEPARTMENT OF WATER RE A VICTORIA OLIVER P.O. BOX 792 FLORENCE LAND OWNER'S NAME CURRENT MAILING ADDRESS CITY	PLICABLE COUNTY OR LOCAL HEALTH
B. TELEPHONE NO. $602-531-669Z$ COUNTY ASSESSOR'S PARCEL ID INFORM C. WELL LOCATED IN PINAL COUNTY D. 301 46 04908 E. 42.31 BOOK MAP PARCEL #OF ACRES WELL LAND LOCATION (MUST BE COMPLETED AS REQUESTED):	DI R
F. N/2/4 N/2/4 SE-4 OF SECTION 13 TOWNSHIP 05S NO RANGE 12E ENV 10AC 40AC 160AC COUNTY OR LOCAL AUTHORITY ENDORSEMENT N/2/5 SE G. RECOMMEND APPROVAL; INSUFFICIENT INFORMATION TO MAKE DETERMINATION; VARIANCE F	GEOLINIDWATER NGT
H. DATE AUTHORIZED SIGNATURE	TITLE

GENERAL INSTRUCTIONS FOR FILING NOTICE WITH ADWR

- 1. Section \$45-596(D) provides that the director shall determine that all information required on this form has been submitted. If not, the person filing will be notified, and the drilling or modification of the well may not proceed.
- 2. Sections 45-596(D) provides that the department has 15 days after the receipt of a complete and correct notice of intention to record the notice and mail duplicate to owner. Drill card will be mailed directly to drilling firm as stated in item #14.
- 3. Please mail two original notices with original signatures, a site plan in duplicate, and a check or money order (no cash) in the amount of \$10.00 to P O Box 458, Phoenix Arizona, 85001-0458 or hand deliver to 500 North Third Street, Phoenix, Arizona. Please use black or blue ink, and print legibly.
- 4 If the well is a replacement, deepening or modification of an existing well, provide the registration number of the existing well in item 2.
- 5. Construction standards for wells, including abandonment, shall be in accordance with department rules.

1. OWNER OF WELL: OLIVER
NAME, BOX 792
FLORENCE AZ V5Z3Z
CITY STATE ZIP
TELEPHONE NUMBER 602-531-6692
2. ACTION REQUESTED: DRILL NEW WELL DEEPEN
MODIFY REPLACE
WELL REGISTRATION NO 55
FOR A REPLACEMENT WELL PROVIDE: MAXIMUM CAPACITY OF THE ORIGINAL WELL
GALLONS PER MINUTE;
DISTANCE FROM THE ORIGINAL WELL: FEET
3. CONSTRUCTION WILL START ABOUT: MONTH <u>SEPT.</u> YEAR 98
4. DESCRIPTION OF PROPOSED WELL: DIAMETER: INCHES DEPTH: FEET
DIAMETER: INCHES
DEPTH: 300 FEET
DEPTH: 300 FRET TYPE OF CASING: STEEL & PVC
5. DESIGN PUMP CAPACITY:

6. LESSEE OF LAND OF WELLSITE:

NAME CURRENT MAILING ADDRESS CITY STATE TELEPHONE:

7. PRINCIPLE USE OF WATER: (BE SPECIFIC).

ZIP

8. OTHER USES OF WATER: (BE SPECIFIC).

9. IF USE INCLUDES IRRIGATION, STATE TO NEAREST TENTH, THE NUMBER OF ACRES TO BE IRRIGATED:

FOR DEPARTMENT USE ONLY REGISTRATION NO. 55- DATE FILED
АМАЛІНА W/SS/B
PROCESSED BY 1798 DATE MAILED 9/15/98

10. FLACE OF USE (LEGAL DESCRIPTION OF LAND); WW1/4_KWW1/4_SECTION (3)
10AC 40AC 160AC
TWNSHPOSS NO RNG 12E (BW
11. TYPE OF WELL (CHECK ONE):
EXEMPT NON-EXEMPT
12. CHECK ONE: /
RESIDENTIAL COMMERCIAL
13. IS THE PROPOSED WELL SITE WITHIN 100
FEET OF A SEPTIC TANK SYSTEM, SEWER
DISPOSAL AREA, LANDFILL, HAZARDOUS
MATERIALS OR PETROLEUM STORAGE
AREAS AND TANKS?
YES NO
14. DRILLING FIRM:
14. DRILLING FIRM: Asston Well Drilling
NAME 7907 & Mr. Nouvell
NAME 7907 & Mr. Nouvell
NAME 7907 & Mr. Nouvell
NAME 7902 E Mc Dowell Mailing address Mesa an 85207
NAME 7902 E Mc Dowell Mailing address Mesa an 85207
NAME 7902 <u>E</u> McDowell Malling address <u>MLSA</u> CITY <u>CITY</u> <u>CITY</u> <u>CITY</u> <u>CITY</u> <u>CITY</u> <u>CITY</u> <u>CITY</u> <u>CITY</u> <u>CITY</u> <u>CITY</u> <u>CITY</u> <u>CITY</u> <u>CITY</u> <u>CITY</u> <u>CITY</u> <u>CITY</u> <u>CITY</u> <u>CITY</u> <u>CITY</u> <u>CITY</u> <u>CITY</u> <u>CITY</u> <u>CITY</u> <u>CITY</u> <u>CITY</u> <u>CITY</u> <u>CITY</u> <u>CITY</u> <u>CITY</u> <u>CITY</u> <u>CITY</u> <u>CITY</u> <u>CITY</u> <u>CITY</u> <u>CITY</u> <u>CITY</u> <u>CITY</u> <u>CITY</u> <u>CITY</u> <u>CITY</u> <u>CITY</u> <u>CITY</u> <u>CITY</u> <u>CITY</u> <u>CITY</u> <u>CITY</u> <u>CITY</u> <u>CITY</u> <u>CITY</u> <u>CITY</u> <u>CITY</u> <u>CITY</u> <u>CITY</u> <u>CITY</u> <u>CITY</u> <u>CITY</u> <u>CITY</u> <u>CITY</u> <u>CITY</u> <u>CITY</u> <u>CITY</u> <u>CITY</u> <u>CITY</u> <u>CITY</u> <u>CITY</u> <u>CITY</u> <u>CITY</u> <u>CITY</u> <u>CITY</u> <u>CITY</u> <u>CITY</u> <u>CITY</u> <u>CITY</u> <u>CITY</u> <u>CITY</u> <u>CITY</u> <u>CITY</u> <u>CITY</u> <u>CITY</u> <u>CITY</u> <u>CITY</u> <u>CITY</u> <u>CITY</u> <u>CITY</u> <u>CITY</u> <u>CITY</u> <u>CITY</u> <u>CITY</u> <u>CITY</u> <u>CITY</u> <u>CITY</u> <u>CITY</u> <u>CITY</u> <u>CITY</u> <u>CITY</u> <u>CITY</u> <u>CITY</u> <u>CITY</u> <u>CITY</u> <u>CITY</u> <u>CITY</u> <u>CITY</u> <u>CITY</u> <u>CITY</u> <u>CITY</u> <u>CITY</u> <u>CITY</u> <u>CITY</u> <u>CITY</u> <u>CITY</u> <u>CITY</u> <u>CITY</u> <u>CITY</u> <u>CITY</u> <u>CITY</u> <u>CITY</u> <u>CITY</u> <u>CITY</u> <u>CITY</u> <u>CITY</u> <u>CITY</u> <u>CITY</u> <u>CITY</u> <u>CITY</u> <u>CITY</u> <u>CITY</u> <u>CITY</u> <u>CITY</u> <u>CITY</u> <u>CITY</u> <u>CITY</u> <u>CITY</u> <u>CITY</u> <u>CITY</u> <u>CITY</u> <u>CITY</u> <u>CITY</u> <u>CITY</u> <u>CITY</u> <u>CITY</u> <u>CITY</u> <u>CITY</u> <u>CITY</u> <u>CITY</u> <u>CITY</u> <u>CITY</u> <u>CITY</u> <u>CITY</u> <u>CITY</u> <u>CITY</u> <u>CITY</u> <u>CITY</u> <u>CITY</u> <u>CITY</u> <u>CITY</u> <u>CITY</u> <u>CITY</u> <u>CITY</u> <u>CITY</u> <u>CITY</u> <u>CITY</u> <u>CITY</u> <u>CITY</u> <u>CITY</u> <u>CITY</u> <u>CITY</u> <u>CITY</u> <u>CITY</u> <u>CITY</u> <u>CITY</u> <u>CITY</u> <u>CITY</u> <u>CITY</u> <u>CITY</u> <u>CITY</u> <u>CITY</u> <u>CITY</u> <u>CITY</u> <u>CITY</u> <u>CITY</u> <u>CITY</u> <u>CITY</u> <u>CITY</u> <u>CITY</u> <u>CITY</u> <u>CITY</u> <u>CITY</u> <u>CITY</u> <u>CITY</u> <u>CITY</u> <u>CITY</u> <u>CITY</u> <u>CITY</u> <u>CITY</u> <u>CITY</u> <u>CITY</u> <u>CITY</u> <u>CITY</u> <u>CITY</u> <u>CITY</u> <u>CITY</u> <u>CITY</u> <u>CITY</u> <u>CITY</u> <u>CITY</u> <u>CITY</u> <u>CITY</u> <u>CITY</u> <u>CITY</u> <u>CITY</u> <u>CITY</u> <u>CITY</u> <u>CITY</u> <u>CITY</u> <u>CITY</u> <u>CITY</u> <u>CITY</u> <u>CITY</u> <u>CITY</u> <u>CITY</u> <u>CITY</u> <u>CITY</u> <u>CITY</u> <u>CITY</u> <u>CITY</u> <u>CITY</u> <u>CITY</u> <u>CITY</u> <u>CITY</u> <u>CITY</u> <u>CITY</u> <u>CITY</u> <u>CITY</u> <u>CITY</u> <u>CITY</u> <u>CITY</u> <u>CITY</u>
NAME 7902 E Mc Dowell Mailing address Mesa an 85207
NAME 7902 E McDowell MAILING ADDRESS MLDA Az 85207 CITY
NAME 7902 <u>E</u> McDowell Malling address <u>MLSA</u> CITY <u>CITY</u> <u>CITY</u> <u>CITY</u> <u>CITY</u> <u>CITY</u> <u>CITY</u> <u>CITY</u> <u>CITY</u> <u>CITY</u> <u>CITY</u> <u>CITY</u> <u>CITY</u> <u>CITY</u> <u>CITY</u> <u>CITY</u> <u>CITY</u> <u>CITY</u> <u>CITY</u> <u>CITY</u> <u>CITY</u> <u>CITY</u> <u>CITY</u> <u>CITY</u> <u>CITY</u> <u>CITY</u> <u>CITY</u> <u>CITY</u> <u>CITY</u> <u>CITY</u> <u>CITY</u> <u>CITY</u> <u>CITY</u> <u>CITY</u> <u>CITY</u> <u>CITY</u> <u>CITY</u> <u>CITY</u> <u>CITY</u> <u>CITY</u> <u>CITY</u> <u>CITY</u> <u>CITY</u> <u>CITY</u> <u>CITY</u> <u>CITY</u> <u>CITY</u> <u>CITY</u> <u>CITY</u> <u>CITY</u> <u>CITY</u> <u>CITY</u> <u>CITY</u> <u>CITY</u> <u>CITY</u> <u>CITY</u> <u>CITY</u> <u>CITY</u> <u>CITY</u> <u>CITY</u> <u>CITY</u> <u>CITY</u> <u>CITY</u> <u>CITY</u> <u>CITY</u> <u>CITY</u> <u>CITY</u> <u>CITY</u> <u>CITY</u> <u>CITY</u> <u>CITY</u> <u>CITY</u> <u>CITY</u> <u>CITY</u> <u>CITY</u> <u>CITY</u> <u>CITY</u> <u>CITY</u> <u>CITY</u> <u>CITY</u> <u>CITY</u> <u>CITY</u> <u>CITY</u> <u>CITY</u> <u>CITY</u> <u>CITY</u> <u>CITY</u> <u>CITY</u> <u>CITY</u> <u>CITY</u> <u>CITY</u> <u>CITY</u> <u>CITY</u> <u>CITY</u> <u>CITY</u> <u>CITY</u> <u>CITY</u> <u>CITY</u> <u>CITY</u> <u>CITY</u> <u>CITY</u> <u>CITY</u> <u>CITY</u> <u>CITY</u> <u>CITY</u> <u>CITY</u> <u>CITY</u> <u>CITY</u> <u>CITY</u> <u>CITY</u> <u>CITY</u> <u>CITY</u> <u>CITY</u> <u>CITY</u> <u>CITY</u> <u>CITY</u> <u>CITY</u> <u>CITY</u> <u>CITY</u> <u>CITY</u> <u>CITY</u> <u>CITY</u> <u>CITY</u> <u>CITY</u> <u>CITY</u> <u>CITY</u> <u>CITY</u> <u>CITY</u> <u>CITY</u> <u>CITY</u> <u>CITY</u> <u>CITY</u> <u>CITY</u> <u>CITY</u> <u>CITY</u> <u>CITY</u> <u>CITY</u> <u>CITY</u> <u>CITY</u> <u>CITY</u> <u>CITY</u> <u>CITY</u> <u>CITY</u> <u>CITY</u> <u>CITY</u> <u>CITY</u> <u>CITY</u> <u>CITY</u> <u>CITY</u> <u>CITY</u> <u>CITY</u> <u>CITY</u> <u>CITY</u> <u>CITY</u> <u>CITY</u> <u>CITY</u> <u>CITY</u> <u>CITY</u> <u>CITY</u> <u>CITY</u> <u>CITY</u> <u>CITY</u> <u>CITY</u> <u>CITY</u> <u>CITY</u> <u>CITY</u> <u>CITY</u> <u>CITY</u> <u>CITY</u> <u>CITY</u> <u>CITY</u> <u>CITY</u> <u>CITY</u> <u>CITY</u> <u>CITY</u> <u>CITY</u> <u>CITY</u> <u>CITY</u> <u>CITY</u> <u>CITY</u> <u>CITY</u> <u>CITY</u> <u>CITY</u> <u>CITY</u> <u>CITY</u> <u>CITY</u> <u>CITY</u> <u>CITY</u> <u>CITY</u> <u>CITY</u> <u>CITY</u> <u>CITY</u> <u>CITY</u> <u>CITY</u> <u>CITY</u> <u>CITY</u> <u>CITY</u> <u>CITY</u> <u>CITY</u> <u>CITY</u> <u>CITY</u> <u>CITY</u> <u>CITY</u> <u>CITY</u> <u>CITY</u> <u>CITY</u> <u>CITY</u> <u>CITY</u> <u>CITY</u> <u>CITY</u> <u>CITY</u> <u>CITY</u> <u>CITY</u> <u>CITY</u> <u>CITY</u> <u>CITY</u> <u>CITY</u> <u>CITY</u> <u>CITY</u> <u>CITY</u> <u>CITY</u> <u>CITY</u> <u>CITY</u> <u>CITY</u> <u>CITY</u> <u>CITY</u> <u>CITY</u> <u>CITY</u> <u>CITY</u> <u>CITY</u> <u>CITY</u> <u>CITY</u> <u>CITY</u> <u>CITY</u> <u>CITY</u> <u>CITY</u> <u>CITY</u> <u>CITY</u>

ROC LICENSE CATEGORY

I STATE THAT THIS NOTICE IS FILED IN COMPLIANCE WITH A.R.S. §§45-595 & 45-596 AND IS COMPLETE AND CORRECT TO THE BEST OF MY KNOWLEDGE AND BELIEF AND THAT I UNDERSTAND THE LIMITATIONS AND CONDITIONS SET FORTH ON THE REVERSE SIDE OF THIS FORM. Iccloria (

Vieto	RIA	OLI	U	E	R
15. TYPE OR PR	INT NAME A	AND TITLE	ļ		_

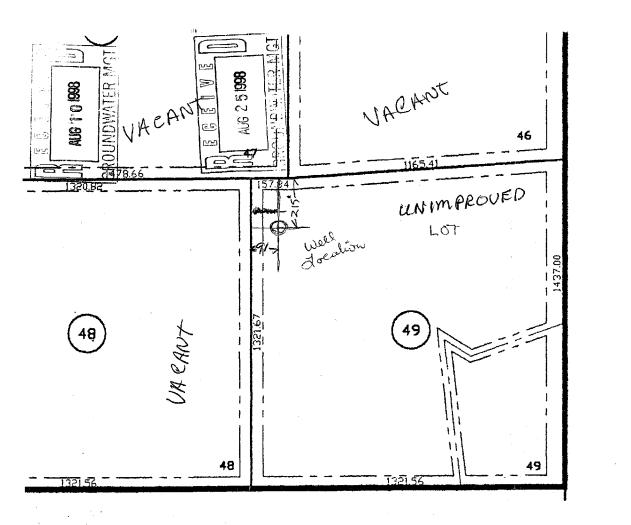
Dlever 16. SIGNATURE: LAND OWNER/LESSEE OF WELLSITE

7/24/98 17. DATE

SPECIFIC INSTRUCTIONS, LIMITATIONS, AND CONDITIONS

- 1 Pursuant to Section §45-596, Arizona Revised Statutes, provides: a person may not drill, deepen, or modify any well, without first filing a <u>Notice of Intention to Drill</u> with the Department.
- 2. If any water from a proposed well on a parcel of land of twenty or fewer acres will be used for domestic purposes, as defined in §45-454, the applicant shall submit a site plan to scale of the property with the county assessor's parcel identification number. The site plan:
 - a. Will be on a $8\frac{1}{2}$ × 11" piece of plain paper with representation of the locations of all structures, septic tank or sewer systems and proximity of adjacent lot lines, to scale.
 - b. Must show the proposed well location and the location of any septic tank or sewer system that is either located on the property or within one hundred feet of the proposed well site. Must give the measured shortest distance between well & septic tank system.
 - c. Shall demonstrate to the Director's satisfaction that the well will not be drilled within one hundred feet of any septic or sewer system.
 - d. Must be approved by the county health authority, or by a local health authority in areas where the county health authority has delegated authority to approve septic or sewer systems. Before approval, the health authority shall review the plan and determine whether the proposed well location complies with applicable state and local laws regarding the placement of wells. If so, the health authority shall endorse the site plan and the proposed well placement.
- 3. Endorsement by the county/local authority is based solely on the best available judgement that this well, as shown on the site plan submitted, is 100 feet or more from all known and visually identifiable sewage treatment systems. It is not a representation that a well placed at this site will be guaranteed as to quantity or quality. Information brought to light at a future date may render this determination invalid.
- 4. If a well which was originally drilled as an exploration well, a monitor well, a piezometer well or for any use other than domestic use is later proposed to be converted to use for domestic purposes, as defined in § 45-454, the well owner shall file a notice of intention to drill and comply with the requirements prescribed pursuant to this section before the well is converted and any water from that well used for domestic purposes.
- 5. Only a well driller licensed in the State of Arizona is authorized to drill, deepen, or modify a well. A well driller may commence drilling a well only if the well drilling contractor or licensee has possession of a drilling card at the well site, issued by the Director in the name of the well drilling contractor or licensee, authorizing the drilling of the specific well in the specific location.
- 6. An exempt well means a well having a pump with a maximum capacity of not more than thirty-five gallons per minute and may include the application of water to less than two acres of land in an Irrigation Non-Expansion Area or Active Management Area to produce plants or parts of plants for sale, human consumption or for use as feed for livestock, range livestock or poultry.
- 7. This form is not applicable for a non-exempt well, ie., those yielding more than thirty-five gallons per minute, in an Active Management Area. Contact Groundwater Management for further information regarding the appropriate notice to fill out.
- 8. The drilling, deepening, or modification of this well shall be completed within one year of the date of the notice (§ 45-596.E).
- 9. Within thirty days after the installation of pumping equipment on this well, the registered well owner shall file the prescribed Completion Report. A form for this purpose will be furnished to the registered owner with the return of an annotated copy of this notice.
- 10. The person to whom a well is registered shall notify the Department of a change in ownership or a change in data relating to this well. The prescribed form for these purposes will be furnished to the registered owner with the return of an annotated copy of this notice.
- 11. If an individual other than the land owner or lessee signs this notice, an original letter of authorization from the land owner/lessee, stating that the individual has permission to sign this specific notice on their behalf, shall accompany the notice.

DWR 55-40 (REV 3/98)



SCALE:

570198

NOTES:

THIS MAP IS FOR TA

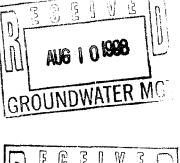
THIS OFFICE WILL N REPRESENTATION, I

THE ORIGINAL PLAT ON FILE WITH THE P OFFICE, FOR COMPL AND COMP'S CALL (8

FORMERLY 301-21-0

PINAL COUNT

B08012	, 			Legal	Descr	iption			7	/30/1998	
Parcel	Id <u>301460</u>	4908	·								
Sect. Block SubDiv SpDist	<u>13-</u> 00000	Twn Lot	05S 49		Rng Fract	<u>12E</u>	· · · · · · · · ·	Legl Acres Ased Acres Calc Acres SpDt Acres Square Ft.	3 3 3	.000 .000 .000 .000	
BAR 1 BK 2	E/B RANCH U PG 177	JNIT 3:	LOT 49	POR SE	<u>C 13-</u>	<u>5s-12e</u>	42.30	AC CAD CAD		2/15/90	
Enter :	Legal Desc	iption	. F1=H1	.p F3=	=Exit	F12=Ca	ancel			More	_



IN B G B U V S	n\					
AUG 2 5 1998						
	1					
GROUNDWATER MGT						

500 North Third Street, Phoenix, Arizona 85004 Telephone (602) 417-2470 Fax (602) 417-2422

August 19, 1998



VICOTORIA OLIVER PO BOX 792 FLORENCE AZ 85232

Assigned Referenced Number: 55-570198

DEGENVE AUG 2 **5 1998** GROUNDWATER MGT

JANE DEE HULL Governor

RITA P. PEARSON Director

Dear Applicant:

The Department of Water Resources recently received your Notice of Intent to drill/deepen replace or modify a well. However, our review indicates that the filing(s) is incomplete under the Groundwater Management Act for the following reason(s):

Book, Map, and Parcel Number: Number of Acres: Requires site plan:	Item No.(10.)Place of Use(Legal Description of Land): Item No. (11.) Type of Well Exempt or Non-Exempt: Item No. (12.) Residential or Commercial:		
Requires Filing Fee \$10.00 Incomplete Legal Description: Requires County Approval	Item No. (13.) Please Check Yes or No Item No. (14.) Drilling Firm:		
Item No. (1.) Owner of well:	Requires original signature:		
Item No. (2.) Action Requested:	Requires reverse side of the form:		
Item No. (3.) Construction date:	Requires letter of authorization:		
Item No. (4.) Description of Proposed well: Item No. (5.) Design Pump Capacity:	Requires duplicate filing:		
Item No. (6.) Lessee of Land of Wellsite:	Inside an AMA only one exempt well may be		
Item No. (7.) Principal Use of Water:	use at the same location.		
Item No. (8.) Other uses of Water:			
Item No. (9.) Irrigated acres:	Renewal of driller license is required:		
Other reason:			

In accordance with A.R.S § 45-596; Paragraph D, this application is being returned with a "statement of determination", requesting information necessary to make it correct and complete. If the necessary information is not received by the Department within sixty (60) days, the application will be rejected as incomplete. You will then have to re-initiate the N.O.I. process to receive a drilling authority for this location. If you have any questions, please contact the Groundwater Management Support Section at (602) 417-2470.

ATTACH THIS CHECK LIST WHEN RESUBMITTING THE COMPLETED NOTICE OF INTENT AND RETURN TO SECTION, P.O. BOX 458, PHOENIX, ARIZONA 85004-3003. YOU MAY ALSO CONTACT YOUR DRILLER OR COU ASSISTANCE PERTAINING TO THE NECESSARY INFORMATION THAT IS REQUIRED TO COMPLETE YOUR AP

500 North Third Street, Phoenix, Arizona 85004 Telephone (602) 417-2470 Fax (602) 417-2422

August 19, 1998



JANE DEE HULL Governor

RITA P. PEARSON Director

VICOTORIA OLIVER PO BOX 792 FLORENCE AZ 85232

Assigned Referenced Number: 55-570198

Dear Applicant:

The Department of Water Resources recently received your Notice of Intent to drill/deepen replace or modify a well. However, our review indicates that the filing(s) is incomplete under the Groundwater Management Act for the following reason(s):

Book, Map, and Parcel Number: Number of Acres: Requires site plan:	Item No. (10.)Place of Use(Legal Description of Land): Item No. (11.) Type of Well Exempt or Non-Exempt: Item No. (12.) Residential or Commercial:		
Requires Filing Fee \$10.00 Incomplete Legal Description: Requires County Approval	Item No. (13.) Please Check Yes or No Item No. (14.) Drilling Firm:		
Item No. (1.) Owner of well:	Requires original signature:		
Item No. (2.) Action Requested: Item No. (3.) Construction date:	Requires reverse side of the form: Requires letter of authorization:		
Item No. (4.) Description of Proposed well:	Requires duplicate filing:		
Item No. (5.) Design Pump Capacity: Item No. (6.) Lessee of Land of Wellsite:	Inside an AMA only one exempt well may be		
Item No. (7.) Principal Use of Water: Item No. (8.) Other uses of Water:	use at the same location.		
Item No. (9.) Irrigated acres:	Renewal of driller license is required:		
Other reason:		•	

In accordance with A.R.S § 45-596; Paragraph D, this application is being returned with a "statement of determination", requesting information necessary to make it correct and complete. If the necessary information is not received by the Department within sixty (60) days, the application will be rejected as incomplete. You will then have to re-initiate the N.O.I. process to receive a drilling authority for this location. If you have any questions, please contact the Groundwater Management Support Section at (602) 417-2470.

ATTACH THIS CHECK LIST WHEN RESUBMITTING THE COMPLETED NOTICE OF INTENT AND RETURN TO SECTION, P.O. BOX 458, PHOENIX, ARIZONA 85004-3003. YOU MAY ALSO CONTACT YOUR DRILLER OR COU ASSISTANCE PERTAINING TO THE NECESSARY INFORMATION THAT IS REQUIRED TO COMPLETE YOUR AI

ARIZONA DEPARTMENT OF WATER RESO GROUNDWATER MANAGEMENT SUPPORT SECTION MAIL TO: P. O. BOX 458, PHOENIX, ARIZONA 85001-0458 PHONE (602) 417-2470

 				• •			
						7	·
Â	ÜĜ	ŝ	U	: 99	ð		: •

έŠ $\{0\}$

NOTICE OF INTENTION TO DRILL, DEEPEN, REPLACE OR MODIFYPH WEIGHA

PLEASE COMPLETE ALL ITEMS IN THE BOX BELOW DOWN TO COUNTY OR LOCAL AUTHOR (LISTED BELOW) WILL BE USED FOR DOMESTIC PURPOSES ON A PARCEL OF LAND 20 OR FE AUTHORITY MUST ENDORSE ALL ITEMS IN THE BOX BEFORE SUBMISSION TO THE DEPART	WER ACRES, THE APPLI MENT OF WATER RESOL	CABLE COUNT		
VICTORIA OLIVER P.O. BOX 792	FLORENCE	AZ	85232	
LAND OWNER'S NAME CURRENT MAILING ADDRESS	CITY	STATE	ZIP	
B. TELEPHONE NO. $602-531-6692$. COUNTY ASSESSOR'S PARCEL ID INFORMATION: C. WELL LOCATED IN PINAL COUNTY D. 301 46 04908 E. 42.31 OFFICIAL BOOK MAP PARCEL # OF ACRES STAMP WELL/LAND LOCATION (MUST BE COMPLETED AS REQUESTED): F. 407 4007 SECTION 13 TOWNSHIP 055 NS RANGE 12E DW 1000 4000 16000 COUNTY OR LOCAL AUTHORITY ENDORSEMENT				
CHECK ONE: G. RECOMMEND APPROVAL; INSUFFICIENT INFORMATION TO MAKE DETERMINATION; VARIANCE REQUIRED (EXPLANATION ATTACHED)				
H. DATE AUTHORIZED SIGNATURE		TTLE		

GENERAL INSTRUCTIONS FOR FILING NOTICE WITH ADWR

- 1. Section \$45-596(D) provides that the director shall determine that all information required on this form has been submitted. If not, the person filing will be notified, and the drilling or modification of the well may not proceed.
- 2. Section \$ 45-596(D) provides that the department has 15 days after the receipt of a complete and correct notice of intention to record the notice and mail duplicate to owner. Drill card will be mailed directly to drilling firm as stated in item #14.
- 3. Please mail two original notices with original signatures, a site plan in duplicate, and a check or money order (no cash) in the amount of \$10.00 to P O Box 458. Phoenix Arizona. 85001-0458 or hand deliver to 500 North Third Street. Phoenix. Arizona. Please use black or blue ink, and print legibly.
- 4 If the well is a replacement, deepening or modification of an existing well, provide the registration number of the existing well in item 2.
- 5. Construction standards for wells. including abandonment, shall be in accordance with department rules.

VICTORIA OLIVER	6. LESSEE O	F LAND OF WELLSIT	Е:
MME, BOX 792	NAME	····	
CURRENT MAILING ADDRESS FLOKENCE AZ \$5232	CURRENT M	IAILING ADDRESS	
CITY STATE ZIP	CITY	STATE	ZIP
TELEPHONE NUMBER 602-531-6692	TELEPHONE		
2. ACTION REQUESTED: DRILL NEW WELL DEEPEN	7. PRINCIPLI DOM	EUSE OF WATER: (BE	SPECIFIC).
MODIFY REPLACE	8. OTHER U	SES OF WATER: (BE S	PECIFIC).
WELL REGISTRATION NO 55		· · · · · · · · · · · · · · · · · · ·	
FOR A REPLACEMENT WELL PROVIDE: MAXIMUM CAPACITY OF THE ORIGINAL WELL	NEAREST T	CLUDES IRRIGATION ENTH, THE NUMBER GATED:	OF ACRES
GALLONS PER MINUTE; DISTANCE FROM THE ORIGINAL WELL:	F	· · · · · · · · · · · · · · · · · · ·	
DISTANCE FROM THE ORIGINAL WELL: FEET	FOR	DEPARTMENT USE	ONLY 10
	REGISTR	ATION NO. 55	7014
3. CONSTRUCTION WILL START ABOUT: MONTH SEPT. YEAR 98	DATE FI FILE NO	B(5-12)	3
4. DESCRIPTION OF PROPOSED WELL:	AMA/IN	4 	
DIAMETER: INCHES	W/S	<u>15</u> S/B_	•••••
DEPTH: 300 FEET TYPE OF CASING: STEEL FPUC	PDOCES	SED BY	
TIPE OF CASING: STEEL FIGE	DATE M	AILED	
5. DESIGN PUMP CAPACITY:	lip		
I STATE THAT THIS NOTICE IS FILED IN COMPLIANCE	E WITH A.R.S.	§§45-595 & 45-596 ANI	DIS COMPL
AND BELIEF AND THAT I UNDERSTAND THE LIMITAT		lovia DO	
VICTORIA OLIVER		$\alpha \alpha C V$	erel.

40AC TWNSHP055 NS RNG 11. TYPE OF WELL (CHECK ONE): EXEMPT NON-EXEMPT 12. CHECK ONE: RESIDENTIAL COMMERCIAL 13. IS THE PROPOSED WELLSITE WITHIN 100 FEET OF A SEPTIC TANK SYSTEM, SEWER DISPOSAL AREA, LANDFILL, HAZARDOUS MATERIALS OR PETROLEUM STORAGE AREAS AND TANKS? YES NO 14. DI ILLING FIRM NAM 02 ING ADDRES ΜΑΠ

10. PLACE OF USE (LEGAL DESCRIPTION OF LAND):

160AC

 $\frac{14}{3}$ section (3)

1/4

14 7

10AC

DWR LICENSE NUMBER £ ROC LICENSE CATEGORY

AND IS COMPLETE AND CORRECT TO THE BEST OF MY KNOWLEDGE ORTH ON THE REVERSE SIDE OF THIS FORM. Verol)

15. TYPE OR	PRINT NAME	AND TITLE

16. SIGNATURE: LAND OWNER/LESSEE OF WELLSITE

7/24/98



570198



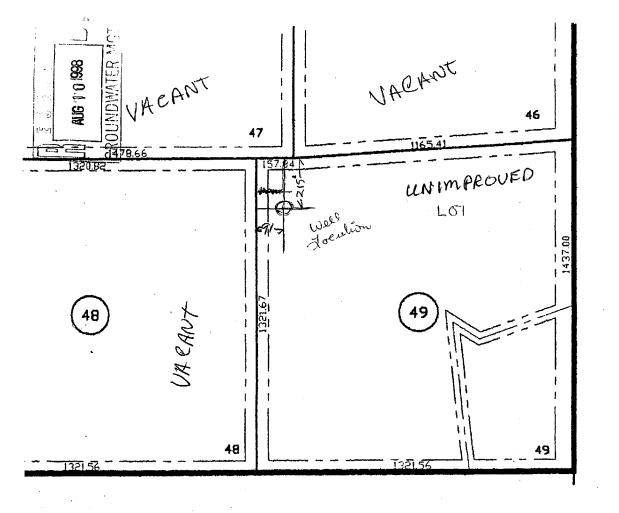
THIS MAP IS FOR 1

THIS OFFICE WILL **HEPRESENTATION.**

THE ORIGINAL PLA ON FILE WITH THE OFFICE, FOR COMP AND COMES CALL

FORMERLY 301-21

PINAL COUN



 $\dot{\gamma}$

500 North Third Street, Phoenix, Arizona 85004 Telephone (602) 417-2470 Fax (602) 417-2422



September 15, 1998

JANE DEE HULL Governor

RITA P. PEARSON Director

VICTORIA OLIVER P O BOX 792 FLORENCE, AZ 85232

Registration No. 55-570198 File No.D(5-12) 13 DBB

Dear Well Owner:

Enclosed is a copy of the Notice of Intention (NOI) to drill a well. This NOI, which was recently filed with this Department, is being returned to you as evidence of your compliance with ARS §45-596. The enclosed Completion Report is to be submitted when pump equipment is installed. The Drilling Card and Well Drilling Report form have been sent to your driller. He may not begin drilling until he has received the Drilling Card and it must be displayed on the rig during drilling. If you change drillers, you must supply this Department with the new driller's identity. Please ensure that the driller you select is licensed to drill the type of well you require. All well drillers must pass an examination proving they understand the drilling methods for that particular license, and are familiar with the laws and regulations which govern well construction in Arizona.

If it is necessary to change the location of the proposed well, immediately contact the Department of Water Resources to obtain written permission before proceeding with the drilling. A properly signed, amended Drilling Card <u>must</u> be in the possession of the driller before drilling commences at a different location than originally authorized.

ARS §45-600 requires the registered well owner to submit a completion report within thirty (30) days after the installation of pumping equipment. It also requires the driller to furnish this Department a complete and accurate log of the well within thirty (30) days after completion of drilling. You should insist, and ensure, that both of these are done.

If in the course of drilling a new well, it is determined that the new well cannot be successfully completed as initially intended (dry hole, cave in, lost tools, etc.), the new well must be properly abandoned and a Well Abandonment Completion Report submitted per R12-15-816.F.

Per ARS §45-593 (C), the person to whom a well is registered shall notify this Department of a change in ownership of the well and/or information pertaining to the physical characteristics of the well in order to keep this well registration file current and accurate. We have enclosed a Change of Well Information Form should it be needed in the future.

Barbaca Simo Sincerely.

Barbara Sims Water Resource Technician Groundwater Management Support Section

ARIZONA DEPARTMENT OF WATER RESOURCES GROUNDWATER MANAGEMENT SUPPORT SECTION 500 North Third Street Phoenix, Arizona 85004-3903

THIS AUTHORIZATION SHALL BE IN POSSESSION OF THE DRILLER DURING ALL DRILL OPERATIONS

WELL REGISTRATION NO: 55-570198

AUTHORIZED DRILLER: PRESTON WELL DRILLING

LICENSE NO: 117

NOTICE OF INTENTION TO DRILL AN EXEMPT WELL HAS BEEN FILED WITH THE DEPARTMENT BY:

WELL OWNER: VICTORIA OLIVER POBOX 792 FLORENCE, AZ 85232

The well(s) is/are to be located in the:

NW 1/4 of the NW 1/4 of the SE 1/4 Section 13 Township 5 SOUTH Range 12 EAST

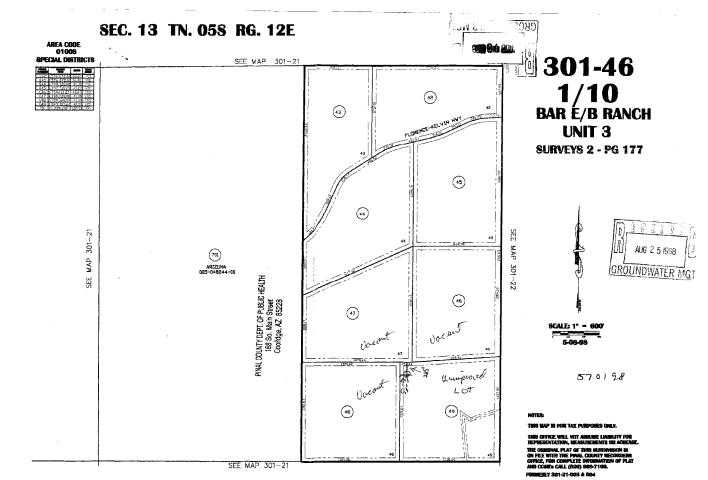
No. of wells in this project: 1

THIS AUTHORIZATION EXPIRES AT MIDNIGHT ON THE 24TH DAY OF AUGUST, 1999.

CHIEF, GROUNDWATER MANAGEMENT SUPPORT

THE DRILLER MUST FILE A LOG OF THE WELL WITHIN 30 DAYS OF COMPLETION OF DRILLING





PINAL COUNTY ASSESSORS MAP

GELVER AUG 1 0 1998 GROUNDWATER

and and the state of the filled fille

. .*****

. _

· .

ļ

100 gans ,

. .

D (5-12) 15 ACA

ARIZONA DEPARTMENT OF WATER RESOURCES 500 North Third Street Phoenix, Arizona 85004 WELL DRILLER REPORT

This report should be prepared by the <u>driller</u> in all detail and filed with the Department within 30 days following completion of the well.

1.	PRESTON WELL DRILLING 7902 EAST MCDOWELL ROAD MESA, AZ 85207-1227 RECORDS MGT
2.	Owner Name M ² Lean Jarms LLC Address: <u>Li'lbert G/.' 85234</u> City State Zip
3.	Location: <u>5 N/S</u> <u>KEW</u> <u>15</u> <u>14</u> <u>NL</u> <u>14</u> <u>NL</u> <u>14</u> <u>NL</u> Township Range Section 10-acre 40-acre 160-acre
4.	Well Registration No. 55- 565774 (Required)
	Permit No (If issued)
	DESCRIPTION OF WELL
	10.
	Total depth of holeft.
	Type of casing $\leq feel \neq \Psi O$
	Diameter and length of casing 8 in. from $18^{\prime\prime}$ to $38^{\prime\prime}$, $4^{\prime\prime}$ in from 0 to 180
	Method of sealing at reduction points Klat Coment growt
10.	Perforated from <u>140</u> to <u>180</u> , from to from to
	Size of cuts Number of cuts per foot
12.	If screen was installed: Length Well Scheen ft. Diam 4/2 in. Type 9/0
13.	Method of construction ()/illan
	(tdrilled, dug, driven, bored, jetted, etc)
14.	Date started <u>Yax</u> . <u>76k</u> <u>778</u>
15	Date completed AN . 9th 1998
15.	Date completed Yan . 9th 1798 Month Day Year
16	Depth to water/20ft. (If flowing well, so state)
	Describe point from which depth measurements were made, and give sea-level elevation if available
17.	them to be of Casin/a
18	
10.	If flowing well, state method of flow regulation:
19.	Remarks: DO NOT WRITE IN THIS SPACE OFFICE RECORD
	Registration No. 55-565774 File No. D(5-12) 15 ACA
	Received By
DWR	Entered By
	ENTERED FEB 1 8 1998

LOG OF WELL

Indicate depth at which water was first encountered, and the depth and thickness of water bearing beds. If water is artesian, indicate depth at which encountered, and depth to which it rose in well.

From (feet)	To (feet)	Description of formation material
0	30	decomposed gravites tes
30	160	decomposed gravite tes gravite, white gravite, white
100	140	gravite, white
140	145	Fractures water
145	150	araile labele
150	180	hactures gravite, water
		0
· · · · · · · · · · · · · · · · · · ·		
		· · · · · · · · · · · · · · · · · · ·

I hereby certify that this well was drilled by me(or under my supervision), and that each and all statements herein contained are true to the best of my knowledge and belief.

Driller Name: PRESTON WELL DRILLING

7902 EAST MCDOW	ELL ROAD
Street	
<u>MESA, AZ 85207-122</u>	7 (602) 984-4747
City State	Xip Phone No.
Bill Presto	D JEB. 4 1998
Signature of Driller	Date

ARIZONA DE	PARTMENT OF WATER RE	SOURCE SE B B D D DIIII
GROUNDWA	PARTMENT OF WATER RE	SECTION
	BOX 458 - PHOENIX, ARIZONA	85001-0458 SEP 1 2 1997
500 North	Third Street - Phognix, Milzon 6 10974	4-3903 UU
9/22/97 do	Phone (602) 417-2470	OR MODGEROLINEWATER MGT
PLEASE READ SPECIFIC INSTRUCTIONS, LIMIT	TIONS AND CONDITIONS ON LEAVERSES	OR MODULITO THEE COMPLETING.
PLEASE COMPLETE ALL ITEMS IN THE BOX BELOW DOW (LISTED BELOW) WILL BE USED FOR DOMESTIC PURPOS	SES ON A PARCEL OF LAND 20 OR FEWER ACRES,	THE APPLICABLE COUNTY OR LOCAL HEALTH
	S IN THE BOX BEFORE SUBMITTING TO THE DEPAP	and a stand and a stand and a stand and a stand of the st
MCLEAN FAMMS, LU Land Swiner's Nerro Current St	ullag Address Carp BLESTOLD	E GRAGERTAZ 857.34 State Ze
	COUNTY ASSESSOR'S PARCEL II	
31	ि स्ट्र	
Went Located in pINAL Course	$\frac{36}{300} - \frac{21}{30} = \frac{36}{300} + 36$	Acres OFFICIAL
Well/Land Location (must be completed as requested):		SEAL OR
NE & SW Y. NE & of section 15 19AC 40AC 180AC COUNTY	Township 55 WS Renge 12 E	EW
19AC 49AC 18BAC COUNTY Check one:	OR LOCAL AUTHORITY ENDORSEN	
Recommend Approval; Insufficient Infogration to M	ike Determination; Variance Required(Expla	anation attached)
DATEAUTHORIZED SIGNATU		TLE
GENERAL II 1. Section §46-596(D) provides that the Director shall	ISTRUCTIONS FOR FILING NOTICE WITH	
will be notified, and the drilling, deepening or mo	dification of the well may <u>not</u> proceed.	
 Section §46-598(d) provides that the Department I and mail duplicate to owner. Drill card will be ma 	has 15 days after the receipt of a <u>complete and</u> allociding the stated in Ram 3	d correct notice of intention to record the notice
3. Please mail two original notices with original signa	stures, a site plan in DUPLICATE, and a check of	or money order (no cash) in the amount of \$19.00
to P.O. Box 458, Phoenix, Arizona 85001-0458 or h 4. If the well is a replacement, deepening or modifi-	and deliver to 500 North Thind Street, Phoenix, cation of an existing well, provide the registra	tion number of the existing well in item 2.
5. Construction standards for wells, including aban		
1. Owner of well:	. Lesses of land of wellsite:	10. Place of Use (Legal Description of
MCLEAN FARMS LLC	Name 11/1	NE % SW % NE % Section 15
Name 914 N. COBBLESTONE	N/ A Current Mailing Address	10 AC 40AC 160AC Township 55 N/S Range 12 F ENV
GILBERT AZ 85234 City State Zip	City State Zip Telephone No	11. Type of Well (Check One): Exempt Hon-Exempt
Telephone No. 602-497-0522		
2. Action requested: Drill New Well	. Principal Use of Water; (be specific):	12. Check One: Residential Commercial
DeepenModifyReplace		
Maximum capacity of the original well	1. Other uses of Weter Abe specific): <u>LIVESTOCK STORED IN</u>	 Is the proposed wells the within 100 feet of a ceptic tank system, sewage
galions perminute; distance from the original well	SAGACL EXISTING TANK) B. If use includes irrigation, state to	disposal area, landfill, hazardous materials or petroleum storage/areas
taet.	nearest tenth, the number of acres to	and tanks? Yes No
Weil Registration No.55	be irrigated; <u>2.0</u>	14. Offing Firm:
3. Construction will start about: Month 9 Year 97	FOR DEPARTMENT USE ONLY	Treston West Dulling
	Mile No. D(5.12)159.00	1902 L. mª Dowell
4. Description of proposed well:	Filed 11-6-97 8950	Mailing Address MCSa AZ, 85207
Diameterinches	DUPLICATE MAILED	City Stata Zio
Depth <u>GOO</u> fast Type of Casing <u>Skely</u> <u>YU</u>	Date	(602) 984-4747 Felophone No. # 117
	Registration 55-565779 AMA/INA Ping	and the second
5. Dasign pump capacity:	W/S_128_5/B_11	DWR License Number
		ROC License Category
i State that this Notice is filed in compliance with A.R	S. 6645-595 and 45-598 and is complete and co	orract to the best of my knowledge and belief and
that i understand the limitations and conditions set		

MELEAN FARMS LLC	Å	Bill (STACY BRINHALL) Managar	9/2/97
Typed or Printed Name and Title	0	Signature [] Land Owner [] Lessee of Wellsite, Title	Date

SPECIFIC INSTRUCTIONS, LIMITATIONS AND CONDITIONS

1

- Pursuant to Section §45-596, Arizona Revised Statutes, provides: a person may not drill, deepen, or modify any well, without first filing a Notice of Intention to Drill with the Department.
- If any water from a proposed well on a parcel of land of twenty or fewer acres will be used for domestic purposes, as defined in §45-454, 2. the applicant shall submit a site plan to scale of the property with the county assessor's parcel identification number. The site plan:
 - Will be on a 8½"x11" piece of plain paper with representation of the locations of all structures, septic tank or sewer systems and а. proximity of adjacent lot lines to scale.
 - The container and attended a specific the Must show the proposed well location and the location of any septic or sewer system that is either located on the property or within ħ. one hundred feet of the proposed well site. and a set of the set o
 - Shall demonstrate to the Director's satisfaction that the well will not be drilled within one hundred feet of any septic or sewer system. Ċ.
 - Must be approved by the county health authority, or by a local health authority in areas where the county health authority has d. detegated authority to approve septic or sewer systems. Before approval, the health authority shall review the plan and determine whether the proposed well location complies with applicable state and local laws regarding the placement of wells. If so, the health authority shall endorse the site plan and the proposed well placement.
- Endorsement by the county/local authority is based on the best available judgement that this well, as shown on the site plan submitted, 3. is 100 feet or more from all known and visually identifiable sewage treatment systems. It is not a representation that a well placed at this site will be guaranteed as to quantity or quality. Information brought to light at a future date may render this determination invalid.
- If a well which was originally drilled as an exploration well, a monitor well, a piezometer well or for any use other than domestic use and 4 is later proposed to be converted to use for domestic purposes, as defined in section §45-454, the well owner shall file a notice of intention to drill and comply with the requirements prescribed pursuant to this section before the well is converted and any water from that well used for demestic purposes.
- 5 Only a well driller licensed in the State of Arizona is authorized to drill, deepen or modify a well. A well driller may commence drilling a well only if the well drilling contractor or licensee has possession of a drilling card at the well site, issued by the Director in the name of the well drilling contractor or licensee, authorizing the drilling of the specific well in the specific location.
- An exempt well means a well having a pump with a maximum capacity of not more than thirty-five (35) gallons per minute and may include 6. the application of water to less than two (2) acres of land in an Imigation Non-Expansion Area or Active Management Area to produce plants or parts of plants for sale, human consumption or for use as feed for livestock, range livestock or poultry."
- 7. The drilling, deepening, or modification of this well shall be completed within one (1) year of the date of the notice (§45-596.E.).
- 8 Within thirty (30) days after the installation of pumping equipment on this well, the registered well owner shall file the prescribed Completion Report. A form for this purpose will be furnished to the registered owner with the return of an annotated copy of this notice.
- 9. The person to whom a well is registered shall notify the Department of a change in ownership or a change in data relating to this well. The prescribed form for these purposes will be furnished to the registered owner with the raturn of an annotated copy of this Notice.

5 · 15 . . .

6.1

2

5.2

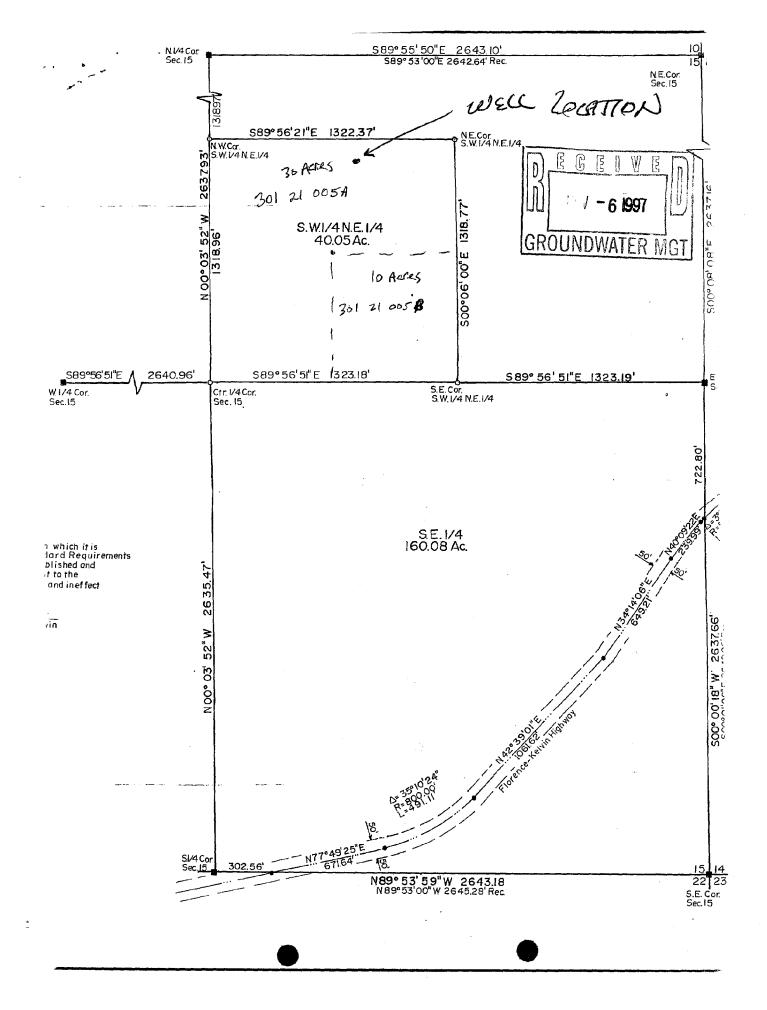
. .

1.4.1

DWR 55-40 (Rev 5/98)

10. If an individual other than the land owner or lessee signs this Notice, an original letter of authorization from the land owner/lessee, stating that the individual has permission to sign this specific Notice on their behalf, shall accompany the Notice.

A i - 6 19 , ALLIA. UNU A.S.L.IVI. IN 1992 and is puisobnowan son the date of this certification) of a Rural Survey. Troy L. Baldwin R.L.S.7334 SE 1/4 & SW 1/4. OF THE NE1/4 SEC 15 T5 S RIZE ட. 910 10 11 15 1615 14 Rock Ton SEP 1 2 1997 GROUNDWATER MGT $\frac{16}{21}$ 22 23 22 VICINITY MAP Scale l'=2000



ARIZONA DEPARTMENT OF WATER RESOURCES

500 North Third Street, Phoenix, Arizona 85004 Telephone (602) 417-2470 Fax (602) 417-2422



December 8, 1997

JANE DEE HULL Governor

RITA P. PEARSON Director

MCLEAN FARMS LLC 914 N COBBLESTONE ST GILBERT, AZ 85234

Registration No. 55-565774 File No.D(5-12) 15 ACA

Dear Well Owner:

Enclosed is a copy of the Notice of Intention (NOI) to drill a well. This NOI, which was recently filed with this Department, is being returned to you as evidence of your compliance with ARS §45-596. The enclosed Completion Report is to be submitted when pump equipment is installed. The Drilling Card and Well Drilling Report form have been sent to your driller. He may not begin drilling until he has received the Drilling Card and it must be displayed on the rig during drilling. If you change drillers, you must supply this Department with the new driller's identity. Please ensure that the driller you select is licensed to drill the type of well you require. All well drillers must pass an examination proving they understand the drilling methods for that particular license, and are familiar with the laws and regulations which govern well construction in Arizona.

If it is necessary to change the location of the proposed well, immediately contact the Department of Water Resources to obtain written permission before proceeding with the drilling. A properly signed, amended Drilling Card <u>must</u> be in the possession of the driller before drilling commences at a different location than originally authorized.

ARS §45-600 requires the registered well owner to submit a completion report within thirty (30) days after the installation of pumping equipment. It also requires the driller to furnish this Department a complete and accurate log of the well within thirty (30) days after completion of drilling. You should insist, and ensure, that both of these are done.

If in the course of drilling a new well, it is determined that the new well cannot be successfully completed as initially intended (dry hole, cave in, lost tools, etc.), the new well must be properly abandoned and a Well Abandonment Completion Report submitted per R12-15-816.F.

Per ARS §45-593 (C), the person to whom a well is registered shall notify this Department of a change in ownership of the well and/or information pertaining to the physical characteristics of the well in order to keep this well registration file current and accurate. We have enclosed a Change of Well Information Form should it be needed in the future.

Sincerely,

Sylvia Valdez Water Resource Technician Groundwater Management Support Section

ARIZONA DEPARTMENT OF WATER RESOURCES GROUNDWATER MANAGEMENT SUPPORT SECTION 500 North Third Street Phoenix, Arizona 85004-3903

THIS AUTHORIZATION SHALL BE IN POSSESSION OF THE DRILLER DURING ALL DRILL OPERATIONS

WELL REGISTRATION NO: 55-565774

AUTHORIZED DRILLER: PRESTON WELL DRILLING

LICENSE NO: 117

: 6

NOTICE OF INTENTION TO DRILL AN EXEMPT WELL HAS BEEN FILED WITH THE DEPARTMENT BY:

WELL OWNER: MCLEAN FARMS LLC 914 N COBBLESTONE ST GILBERT, AZ 85234

The well(s) is/are to be located in the:

NE 1/4 of the SW 1/4 of the NE 1/4 Section 15 Township 5 SOUTH Range 12 EAST

No. of wells in this project:

THIS AUTHORIZATION EXPIRES AT MIDNIGHT ON THE 5TH DAY OF NOVEMBER, 1998.

CHIEF, GROUNDWATER MANAGEMENT SUPPORT

1

THE DRILLER MUST FILE A LOG OF THE WELL WITHIN 30 DAYS OF COMPLETION OF DRILLING



 05-3391		
Crowder,	Τ.	Ĵ.

DEPARTMENT OF WATER RESOURCES

99 EAST VIRGINIA AVENUE Phoenix, Arizona 85004

REGISTRATION OF EXISTING WELLS

READ INSTRUCTIONS ON BACK OF THIS FORM BEFORE COMPLETING PRINT OR TYPE – FILE IN DUPLICATE

	VŠ
	FOR OFFICE USE ONLY
	REGISTRATION NO. 55- 615373
REGISTRATION FEE (CHECK ONE)	FILE NO. D (5-13) 6 ACA
EXEMPT WELL (NO CHARGE)	FILED 6/14/82 AT 4:35P
NON-EXEMPT WELL - \$10,00	
	AMA
1. Name of Registrant:	
THE STATE OF ARIZONA - STATE	LAND DEPARTMENT
1624 W. ADAMS	PHOENIX ARIZONA 85007 (City) (State) (Zip)
2. File and/or Control Number under previous gro	
(File Number)	ol Number)
3. a. The well is located within the4	<u>SW % NE %, Section 6</u> ,
	ange <u>13E</u> G & SRB & M, in the
County of Pinal	· · · · · · · · · · · · · · · · · · ·
b. If in a subdivision: Name of subdivision _	
 If for irrigation use, number of acres irrigated Owner of land on which well is located. If sar 	
NOT APPLICABLE	
(Address)	(City) (State) (Zip)
7. Well data (If data not available, write N/A)	
a. Depth of Well <u>N/A</u>	
b. Diameter of casing7	
c. Depth of casing <u>N/A</u>	
	callons per minute
e. Maximum pump capacity <u>N/A</u> f. Depth to water <u>41</u>	
g. Date well completed	
8. The place(s) of use of water. If same as item	3, check this box 😨.
	Fownship Range
¼¼¼, Section 1	
Attach additional sheet if necessary.	Q. MODA
9. DATE June 14, 1982 SIGNATURE OF REG	ISTRANT
	Alle MICROFILMED

INSTRUCTIONS FOR COMPLETING REGISTRATION FORM

General Instructions

- A person who owns an "Existing Well" shall register the well, pursuant to A.R.S. 45-593, by filing this form in <u>duplicate</u> with the Department of Water Resources not later than midnight June 14, 1982. The form must be completed and signed. Failure to do so will constitute a violation of A.R.S. 45-593, and may subject the well owner to injunction and/or civil penalties, pursuant to A.R.S. Title 45, Article 12.
- 2. An "Existing Well" means, (1) a well which was drilled on or before June 12, 1980 and which is not abandoned or sealed, or (2) a well which was not completed on or before June 12, 1980, but for which a Notice of Intention to Drill was on file with the Arizona Water Commission on or before June 12, 1980.
- 3. No registration fee is required for Exempt Wells. A \$10.00 registration fee must accompany registration forms for all Non-Exempt Wells.
- 4. An "Exempt Well" means a well having a pump with a maximum capacity of not more than 35 gallons per minute which is used to withdraw groundwater. An Exempt Well may include the non-commercial irrigation of not more than 1 acre of land.
- 5. A "Non-Exempt Well" means a well that is not an "Exempt Well".

INSTRUCTIONS FOR REGISTRATION QUESTIONS

- The Registrant must be the owner of the well and may be an individual, public or private corporation, company, partnership, firm, association, society, estate, trust, any other private organization or enterprise, the United States, any state, territory or country or a governmental entity, political subdivision or municipal corporation organized under or subject to the constitution and laws of this State.
- If you own an existing irrigation well drilled at any time, or any other type of well drilled on or after June 20, 1968, you should have an assigned control and/or file number. Write these numbers in item 2. If you do not know the number, please explain the reason on the form or on an attached sheet.
- 3. a. Fill in the Section, Township and Range in all cases if it is available.
 - b. If the well is in a subdivision and you have this information, give the subdivision name, Lot Number, and Address.
- 4. Show all purposes for which the water is used.
- 5. If the well is used for irrigation, give the number of acres irrigated in 1980 from the well.
- 6. If the owner of the land is an individual, give the last name, first name, middle initial. If the owner of the land is a corporation, partnership, firm, etc., fill in the appropriate title.
- 7. Complete the section on Well Data with the most accurate information available to you. If the data is not available, write N/A in the blanks.
- 8. Give the legal description of the place of use of the water. If place of use is in a subdivision and legal description is not available, give the subdivision name, Lot Number and/or address on the blank line.
- 9. The person in whose name a well is registered shall notify the Department of any change in ownership and shall keep all information on the registration record current and accurate. A form entitled "Change of Well Information/Ownership" is available for this purpose. A blank form will be furnished with the returned duplicate copy of the registration form.

ARIZONA DEPARTMENT OF WATER RESOURCES

Operations Division, 500 North Third Street Phoenix, Arizona 85004 Telephone (602)417-2470

FEB 2 8 1996

REQUEST FORM TO CHANGE WELL INFORMATION OWNERSHIP * DRILLER

OPERATIONS DIV.

Please complete the appropriate section of this request form and return to the above address with applicable fee. NOTE: A.R.S. §45-593.C requires that the Department be notified of change of well ownership and that the new owner is required to keep the Department's Well Registration records current and accurate. Well data and ownership changes must be submitted within thirty (30) days after changes take place.

SAVE THIS FORM TO REPORT FUTURE CHANGES IN OWNERSHIP, CHANGES IN ADDRESS, OR CHANGE IN WELL DATA SUCH AS PUMP CAPACITY, CORRECTION OF LEGAL DESCRIPTION, CHANGE OF WELL DRILLER AND AMENDING INFORMATION PREVIOUSLY FILED.

1. **CHANGE OF WELL INFORMATION**

NOTE: If the location of the proposed well changes after drilling authority has been issued, attach a \$10.00 reissue fee for each well.

Well Registration No. 55-615373	File No. <u>D(5-13)6</u>	NED ACA		(lf known)
I/We request the following well information be	e changed:	<u></u>		
Location: (DEL) "SESWNE, Sec 6 T5S R13E	E" (ADD) "NESWNI	<u>E, Sec 6 T5S R</u>	13E"	
Well Depth: (ADD) "360;" Case Depth: (A	DD) <u>"360;" Date C</u>	ompleter//AA	D) 1278111964"	
Date <u>February 22, 1996</u> Signature of Cur	rrent Well Owner_		6 COSC	egg
2. <u>STATEMENT OF CHANGE OF</u>	WELL OWNER		TERED FE \$10.00 F	8 2 9 1995 ee required
If this change consists of more than one well requires a separate \$10.00.	and the names are c	ommon: attach	a \$10.00 fee. Of	herwise, each well
Ι,	, state that I am the	Previous/New	Owner of the wel	l described below:
<u>10 acre</u> 40 acre 160 acre	Township		Range	
Well Registration No. 55	File No			(If known)
PRINT Previous Owner's Name		PRINT New	w Owner's Name	
Mailing Address		Mailing Ad	dress	
City State Zip		City	State	Zip
Telephone		Telephone		
DateSignature of Previous DWR-55-71-8/94(Rev)		and Commissi	oner	

NO FEE REOUIRED

ARIZONA DEPARTMENT OF WATER RESOURCES

Operations Division, 500 North Third Street Phoenix, Arizona 85004 Telephone (602)417-2470

3. **REQUEST TO CHANGE WELL DRILLER**


\$10.00 FEE REQUIRED FOR EACH WELL

This request must be received by this Department and the Drill Card issued to the <u>new drilling firm</u> <u>PRIOR</u> to the drilling or completion of any well.

Well Registration No. 55		File No			
Original Well D	riller		New Well Dr	iller	
Mailing Address			Mailing Addr	ess	
City	State	Zip	City	State	Zip
ADWR License Number		ADWR License Number			
R.O.C. License	Number		R.O.C. Licen	se Number	
yped or Printed N	ame of Well Own	er Signatu	re of Well Owner		– <u>– – – – – – – – – – – – – – – – – – </u>

The fee for well ownership and reissue of drill card (change of driller) is authorized by R-12-15-151, effective June 30, 1994.

DWR-55-71-8/94(Rev)



¢P D 050 130 06 ACA WR 615373 FILE TYPE DATE ISSUED:	REGISTRATION WELL TYPE: EXEMPT 06 14 982 FLANNED PUMP CAP:
NAME: AZ STATE LAND DEPT I 1616 W ADAMS	N CARE OF:
PHOENIX AZ 85007	
ACCURACY: NOT VERIFIED AREA: OUTSIDE SUB-BASIN:	WATER USES: STOCK
WATERSHED: UPPER GILA RIVER COUNTY: PINAL	WELL USES: WATER PRODUCTION
DWNER: STATE AGENCY	DRILLER:
WELL DPTH: 360 FT CASE DIAM: PUMP CAP: FINISH: DRAW DOWN: WATER LVL: DATE COMPLETED: 12 31 964	CASE DPTH: 360 FT METH DET: ACRES IRR: YIELD: LIFT: POWER:
POU #1:	POU #2:
STATUS: DATA X OWN LOG N CRT N	PQ NBR: IPQ STATUS:
ENTER - READ NEXT RECORD	CLEAR TO RETURN TO SELECTION CRITERIA

ENTERED APR 1 8 1996

PLEASE RESTORE:

1_

CASE DIAM: "> DN" WATER LEVEL: " HIFT" ARIZONA DEPARTMENT OF WATER RESOU Operations Division, 500 North Third Street Phoenix, Arizona 85004 Telephone (602)417-2470

REQUEST FORM TO CHANGE WELL INFORMATION OWNERSHIP * DRILLER

Please complete the appropriate section of this request form and return to the above address with applicable fee. <u>NOTE</u>: A.R.S.§45-593.C requires that the Department be notified of change of well ownership and that the new owner is required to keep the Department's Well Registration records current and accurate. Well data and ownership changes must be submitted within thirty (30) days after changes take place.

SAVE THIS FORM TO REPORT FUTURE CHANGES IN OWNERSHIP, <u>CHANGES IN ADDRESS</u>, OR CHANGE IN WELL DATA SUCH AS PUMP CAPACITY, CORRECTION OF LEGAL DESCRIPTION, CHANGE OF WELL DRILLER AND AMENDING INFORMATION PREVIOUSLY FILED.

1. CHANGE OF WELL INFORMATION

NOTE: If the location of the proposed well changes after drilling authority has been issued, attach a \$10.00 reissue fee for each well.

NO FEE REQUIRED

\$10.00 FEE REQUIRED

Well Registration No. 55-615373 File No. D(5-13)6 ACD (If known)

I/We request the following well information be changed:

Location: (DEL) "SESWNE, Sec 6 T5S R13E" (ADD) "NESWNE, Sec 6 T5S R13E"

Well Depth:	(ADD) "360;"	Case Depth:	(ADD) "360;"	Date Completer (ADD) / 12/21/1964"	
		•		11 420 00	

Date February 22, 1996 Signature of Current Well Owner

2. STATEMENT OF CHANGE OF WELL OWNERSHIP

If this change consists of more than one well and the names are common: attach a \$10.00 fee. Otherwise, each well requires a separate \$10.00.

I,_____, state that I am the Previous/New Owner of the well described below:

<u>4</u> <u>4</u>; Section Township Range Range

PRINT Previous Owner's Name			PRINT New		
Mailing Ad	ldress	·	Mailing Ad	dress	
City	State	Zip	City	State	Zip
Felephone			Telephone		

Run Date: 04/09/2010

AZ DEPARTMENT OF WATER RESOURCES

WELL REGISTRY REPORT - WELLS55

		Well Reg.No 55 - 616461		ANA NOT	VITHIN ANY AMA OR INA
Location D 5.0 13.0	BCC	33 * 010401		AMA NOT	
Registered AZ STATE LA Name 1616 W ADAM		Арг		le Type REGI ue Date 06/14	STERED WELL /1982
PHOENIX	AZ 85007				
Owner OWNER Driller No. 0 Driller Name				EXEMPT DONNELLY V LOWER GILA	
Driller Phone County PINAL	0.00		l Well Uses ge Method	NONE NO POWER (CODE LISTED
Intended Capacity GPM	0.00				
Well Depth0.00Pump Cap.20.00Draw Down0.00	Case	e Diam 7.00 e Depth 0.00 er Level 40.00 res Irrig 0.00		Tested Cap CRT Log Finish	
Contamination Site: N	0 - NOT IN ANY WQARF	SITE			CASING
	CHANGE OF WELL OWN TB- NO CHANGE OF OW				
Action Comment:	CHANGE IN CONTAMINA				
1/1/1952 755 Action Comment:	WELL CONSTRUCTION	COMPLETED			

Arizona Department of Water Resources Water Management Support Section P.O. Box 458 • Phoenix, Arizona 85001-0458 (602) 771-8500 • (800) 352-8488 www.azwater.gov	Request to Change Well Information
 Review instructions prior to completing form in black or You <u>must</u> include with your Notice: check or money order for any required fee(s) Authority for fee: A.A.C. R12-15-151(B)(4)(a), A.R.S. § ** PLEASE PRINT CLEARLY ** 	APR 3 - 2007 WELL REGISTRATION NUMBER
SECTION 1. REGISTRY INFORMATION Well Owner	1
FULL NAME OF COMPANY, ORGANIZATION, OR INDIVIDUAL	Location of Well WELL LOCATION ADDRESS (IF ANY)
ARIZONA STATELAND DEPT MAILING ADDRESS	$\begin{array}{c c} \hline D(5-13) & BCC \\ \hline TOWNSHIP (N/S) RANGE (E/W) & SECTION & 160 ACRE & 40 ACRE & 10 ACRE \\ \hline 55 & 13E & 7 & NW & SW & SW & SW & \\ \end{array}$
1616 W. ADAMS CITY/STATE/ZIP CODE PHOENIX AZ 85007 CONTACT PERSON NAME AND TITLE	LATITUDE 33° 0' 40 "N //1' 3' 52 "w Degrees Minutes Seconds Degrees Minutes Seconds
JIM STCARD	METHOD OF LATITUDE/LONGITUDE (CHECK ONE) Strand-Held USGS Quad Map Conventional Survey Srade *GPS: Survey-Grade *IF GPS WAS USED, GEOGRAPHIC COORDINATE DATUM (CHECK ONE)
TELEPHONE NUMBER FAX	NAD-83 Other (please specify):
542-2672 542-3507	COUNTY ASSESSOR'S PARCEL ID NUMBER COUNTY WHERE WELL BOOK MAP PARCEL DIS LOCATED PINAL
Type of Request (CHECK ONE) Change of Well Drilling Contractor (Fill out Section 2) Change of Well (Fill out Section 2)	I Ownership Change of Well Information
SECTION 2. REQUEST TO CHANGE WELL DRILLING C	ONTRACTOR (\$10 Fee Required)
SECTION 2. REQUEST TO CHANGE WELL DRILLING C If drilling or abandoning a well, the Department must receive t	his request and issue authorization to the new
	his request and issue authorization to the new
 If drilling or abandoning a well, the Department must receive a drilling firm prior to the commencement of well drilling or abar Current Well Drilling Contractor 	his request and issue authorization to the new donment.
If drilling or abandoning a well, the Department must receive t drilling firm prior to the commencement of well drilling or abar Current Well Drilling Contractor FULL NAME OF COMPANY, ORGANIZATION, OR INDIVIDUAL	his request and issue authorization to the new donment. New Well Drilling Contractor FULL NAME OF COMPANY, ORGANIZATION, OR INDIVIDUAL
If drilling or abandoning a well, the Department must receive a drilling firm prior to the commencement of well drilling or abar Current Well Drifting Contractor FULL NAME OF COMPANY, ORGANIZATION, OR INDIVIDUAL DWR LICENSE NUMBER TELEPHONE NUMBER FAX	his request and issue authorization to the new donment. New Well Drilling Contractor FULL NAME OF COMPANY, ORGANIZATION, OR INDIVIDUAL DWR LICENSE NUMBER ROC LICENSE CATEGORY TELEPHONE NUMBER FAX
If drilling or abandoning a well, the Department must receive a drilling firm prior to the commencement of well drilling or abar Current Well Drilling Contractor FULL NAME OF COMPANY, ORGANIZATION, OR INDIVIDUAL DWR LICENSE NUMBER TELEPHONE NUMBER FAX SECTION 3. STATEMENT OF CHANGE OF WELL OWNE If this change pertains to more than one well and the names a Previous Well Owner	his request and issue authorization to the new donment. New Weil Drilling Contractor FULL NAME OF COMPANY, ORGANIZATION, OR INDIVIDUAL DWR LICENSE NUMBER ROC LICENSE CATEGORY TELEPHONE NUMBER FAX RSHIP (\$10 Fee Required) It is same, only one \$10 fee is required. New Well Owner
If drilling or abandoning a well, the Department must receive a drilling firm prior to the commencement of well drilling or abar Current Well Drilling Contractor FULL NAME OF COMPANY, ORGANIZATION, OR INDIVIDUAL DWR LICENSE NUMBER TELEPHONE NUMBER FAX SECTION 3 STATEMENT OF CHANGE OF WELL OWNE If this change pertains to more than one well and the names a Previous Well Owner FULL NAME OF COMPANY, ORGANIZATION, OR INDIVIDUAL	his request and issue authorization to the new donment. New Well Drilling Contractor FULL NAME OF COMPANY, ORGANIZATION, OR INDIVIDUAL DWR LICENSE NUMBER ROC LICENSE CATEGORY TELEPHONE NUMBER FAX RSHIP (\$10 Fee Required) ITELEPHONE only one \$10 fee is required. New Woll Owner FULL NAME OF COMPANY, ORGANIZATION, OR INDIVIDUAL
If drilling or abandoning a well, the Department must receive a drilling firm prior to the commencement of well drilling or abar Current Well Drilling Contractor FULL NAME OF COMPANY, ORGANIZATION, OR INDIVIDUAL DWR LICENSE NUMBER TELEPHONE NUMBER FAX SECTION 3 STATEMENT OF CHANGE OF WELL OWNE If this change pertains to more than one well and the names a Previous Well Owner FULL NAME OF COMPANY, DRGANIZATION, OR INDIVIDUAL MAILING ADDRESS	his request and issue authorization to the new donment. New Well Drilling Contractor FULL NAME OF COMPANY, ORGANIZATION, OR INDIVIDUAL DWR LICENSE NUMBER ROC LICENSE CATEGORY TELEPHONE NUMBER FAX RSHIP (\$10 Pee Required) Te the same, only one \$10 fee is required. New Well Owner FULL NAME OF COMPANY, ORGANIZATION, OR INDIVIDUAL MAILING ADDRESS
If drilling or abandoning a well, the Department must receive a drilling firm prior to the commencement of well drilling or abar Current Well Drilling Contractor FULL NAME OF COMPANY, ORGANIZATION, OR INDIVIDUAL DWR LICENSE NUMBER TELEPHONE NUMBER FAX SECTION 3. STATEMENT OF CHANGE OF WELL OWNE If this change pertains to more than one well and the names a Previous Well Owner FULL NAME OF COMPANY, DRGANIZATION, OR INDIVIDUAL MAILING ADDRESS CITY / STATE / ZIP CODE	his request and issue authorization to the new donment. New Well Drilling Contractor FULL NAME OF COMPANY, ORGANIZATION, OR INDIVIDUAL DWR LICENSE NUMBER ROC LICENSE CATEGORY TELEPHONE NUMBER FAX RSHIP (\$10 Pee Required) Te the same, only one \$10 fee is required. New Well Owner FULL NAME OF COMPANY, ORGANIZATION, OR INDIVIDUAL MAILING ADDRESS CITY / STATE / ZIP CODE
If drilling or abandoning a well, the Department must receive a drilling firm prior to the commencement of well drilling or abar Current Well Drilling Contractor FULL NAME OF COMPANY, ORGANIZATION, OR INDIVIDUAL DWR LICENSE NUMBER TELEPHONE NUMBER FAX SECTION 3 STATEMENT OF CHANGE OF WELL OWNE If this change pertains to more than one well and the names a Previous Well Owner FULL NAME OF COMPANY, DRGANIZATION, OR INDIVIDUAL MAILING ADDRESS	his request and issue authorization to the new donment. New Well Drilling Contractor FULL NAME OF COMPANY, ORGANIZATION, OR INDIVIDUAL DWR LICENSE NUMBER ROC LICENSE CATEGORY TELEPHONE NUMBER FAX RSHIP (\$10 Pee Required) Te the same, only one \$10 fee is required. New Well Owner FULL NAME OF COMPANY, ORGANIZATION, OR INDIVIDUAL MAILING ADDRESS
If drilling or abandoning a well, the Department must receive a drilling firm prior to the commencement of well drilling or abar Current Well Drilling Contractor FULL NAME OF COMPANY, ORGANIZATION, OR INDIVIDUAL DWR LICENSE NUMBER TELEPHONE NUMBER FAX SECTION 3. STATEMENT OF CHANGE OF WELL OWNE If this change pertains to more than one well and the names a Previous Well Owner FULL NAME OF COMPANY, DRGANIZATION, OR INDIVIDUAL MAILING ADDRESS CITY / STATE / ZIP CODE	his request and issue authorization to the new donment. New Well Drilling Contractor FULL NAME OF COMPANY, ORGANIZATION, OR INDIVIDUAL DWR LICENSE NUMBER ROC LICENSE CATEGORY TELEPHONE NUMBER FAX RSHIP (\$10 Pee Required) Te the same, only one \$10 fee is required. New Well Owner FULL NAME OF COMPANY, ORGANIZATION, OR INDIVIDUAL MAILING ADDRESS CITY / STATE / ZIP CODE
If drilling or abandoning a well, the Department must receive a drilling firm prior to the commencement of well drilling or aban Current Well Drilling Contractor FULL NAME OF COMPANY, ORGANIZATION, OR INDIVIDUAL DWR LICENSE NUMBER TELEPHONE NUMBER FAX SECTION 3 STATEMENT OF CHANGE OF WELL OWNE If this change pertains to more than one well and the names a Frevious Well Owner FULL NAME OF COMPANY, DRGANIZATION, OR INDIVIDUAL MAILING ADDRESS CITY / STATE / ZIP CODE CONTACT PERSON NAME AND TITLE	his request and issue authorization to the new donment. New Well Drilling Contractor FULL NAME OF COMPANY, ORGANIZATION, OR INDIVIDUAL DWR LICENSE NUMBER TELEPHONE NUMBER ROC LICENSE CATEGORY FAX RSHIP (1 D Fee Required) ITELEPHONE NUMBER FAX S10 FEE ITE the same, only one \$10 fee is required. New Well Owner FLIL NAME OF COMPANY, ORGANIZATION, OR INDIVIDUAL MAILING ADDRESS CITY / STATE / ZIP CODE CONTACT PERSON NAME AND TITLE TELEPHONE NUMBER FAX
If drilling or abandoning a well, the Department must receive a drilling firm prior to the commencement of well drilling or aban Current Well Drilling Contractor FULL NAME OF COMPANY, ORGANIZATION, OR INDIVIDUAL DWR LICENSE NUMBER TELEPHONE NUMBER FAX SECTION 3 STATEMENT OF CHANGE OF WELL OWNE If this change pertains to more than one well and the names a Previous Well Owner FULL NAME OF COMPANY, DRIGANIZATION, OR INDIVIDUAL MAILING ADDRESS CITY / STATE / ZIP CODE CONTACT PERSON NAME AND TITLE TELEPHONE NUMBER FAX SECTION 4. CHANGE OF WELL INFORMATION (No Fee	his request and issue authorization to the new donment. New Weil Drilling Contractor FULL NAME OF COMPANY, ORGANIZATION, OR INDIVIDUAL DWR LICENSE NUMBER ROC LICENSE CATEGORY TELEPHONE NUMBER FAX RSHUP (\$10 Fee Required) It the same, only one \$10 fee is required. New Well Owner FULL NAME OF COMPANY, ORGANIZATION, OR INDIVIDUAL MAILING ADDRESS CITY / STATE / ZIP CODE CONTACT PERSON NAME AND TITLE TELEPHONE NUMBER FAX Required) NO FEE
If drilling or abandoning a well, the Department must receive a drilling firm prior to the commencement of well drilling or aban Current Well Drilling Contractor FULL NAME OF COMPANY, ORGANIZATION, OR INDIVIDUAL DWR LICENSE NUMBER TELEPHONE NUMBER FAX SECTION 3 STATEMENT OF CHANGE OF WELL OWNE If this change pertains to more than one well and the names a Previous Well Owner FULL NAME OF COMPANY, DRIGANIZATION, OR INDIVIDUAL MAILING ADDRESS CITY / STATE / ZIP CODE CONTACT PERSON NAME AND TITLE TELEPHONE NUMBER FAX SECTION 4. CHANGE OF WELL INFORMATION (No Fee	his request and issue authorization to the new donment. New Well Drilling Contractor FULL NAME OF COMPANY, ORGANIZATION, OR INDIVIDUAL DWR LICENSE NUMBER ROC LICENSE CATEGORY TELEPHONE NUMBER FAX RSHUP (\$10 Fee Required) It the same, only one \$10 fee is required. New Well Owner FULL NAME OF COMPANY, ORGANIZATION, OR INDIVIDUAL MAILING ADDRESS CITY / STATE / ZIP CODE CONTACT PERSON NAME AND TITLE TELEPHONE NUMBER FAX Required) NO FEE
If drilling or abandoning a well, the Department must receive to drilling firm prior to the commencement of well drilling or aban Current Well Drilling Contractor FULL NAME OF COMPANY, ORGANIZATION, OR INDIVIDUAL DWR LICENSE NUMBER TELEPHONE NUMBER FAX SECTION 3. STATEMENT OF CHANGE OF WELL OWNE If this change pertains to more than one well and the names a Previous Well Owner FULL NAME OF COMPANY, ORGANIZATION, OR INDIVIDUAL MAILING ADDRESS CITY / STATE / ZIP CODE CONTACT PERSON NAME AND TITLE TELEPHONE NUMBER FAX SECTION 4. CHANGE OF WELL INFORMATION (No Fee NOTE: Applies only to wells that have already been drilled. For pro EXPLAIN WATER LEVEL= 255 FTL 55-6314444 TS APPARENT DU 1 I HEREBY CERTIFY that the above statements are true to the bes TYPE OR PRINT, NAME AND TITLE	his request and issue authorization to the new domment. Image: Constractor FULL NAME OF COMPANY, ORGANIZATION, OR INDIVIDUAL DWR LICENSE NUMBER ROC LICENSE CATEGORY TELEPHONE NUMBER FAX STO Fee Required TELEPHONE NUMBER FAX RSHIP 11 O Fee Required TELEPHONE NUMBER FAX STO Fee Required ITELEPHONE NUMBER FULL NAME OF COMPANY, ORGANIZATION, OR INDIVIDUAL MAILING ADDRESS CITY / STATE / ZIP CODE CONTACT PERSON NAME AND TITLE TELEPHONE NUMBER FAX Required NO FEE CONTACT PERSON NAME AND TITLE TELEPHONE NUMBER FAX Required NO FEE posed wells, an amended Notice of Intent to Drill a Well must be filed S.D., (FROM LAND SURFACE DATUM) PLICATE OF SS - 616461.
If drilling or abandoning a well, the Department must receive to drilling firm prior to the commencement of well drilling or abar Current Well Drilling Contractor FULL NAME OF COMPANY, ORGANIZATION, OR INDIVIDUAL DWR LICENSE NUMBER TELEPHONE NUMBER TELEPHONE NUMBER FAX SECTION 3. STATEMENT OF CHANGE OF WELL OWNE If this change pertains to more than one well and the names a Previous Well Owner FULL NAME OF COMPANY, ORGANIZATION, OR INDIVIDUAL MAILING ADDRESS CITY / STATE / ZIP CODE CONTACT PERSON NAME AND TITLE TELEPHONE NUMBER FAX SECTION 4. CHANGE OF WELL INFORMATION (No Fee JOTE: Applies only to wells that have already been drilled. For pro EXPLAIN WATER LEVEL = 255 FTL 55-631444 TS APPARENT DUT I HEREBY CERTIFY that the above statements are true to the bes TYPE OR PRINT NAME AND TITLE	his request and issue authorization to the new donment. New Well Drilling Contractor FULL NAME OF COMPANY, ORGANIZATION, OR INDIVIDUAL DWR LICENSE NUMBER TELEPHONE NUMBER ROC LICENSE CATEGORY TELEPHONE NUMBER FAX RSHUP (1 0 Fee Required) FAX RSHUP (1 0 Fee Required) FAX RSHUP (1 0 Fee Required) FAX RSHUP (1 0 Fee Required) New Well Owner FULL NAME OF COMPANY, ORGANIZATION, OR INDIVIDUAL MAILING ADDRESS CITY / STATE / ZIP CODE CONTACT PERSON NAME AND TITLE TELEPHONE NUMBER FAX REQUIRED NO FEE posed wells, an amended Notice of Intent to Drill a Well must be filed .S.D., (FROM LAND SURFACE DATUM) PLICATE OF 55-616461. to fmy knowledge and belief.
If drilling or abandoning a well, the Department must receive to drilling firm prior to the commencement of well drilling or aban Current Well Drilling Contractor FULL NAME OF COMPANY, ORGANIZATION, OR INDIVIDUAL DWR LICENSE NUMBER TELEPHONE NUMBER FAX SECTION 3. STATEMENT OF CHANGE OF WELL OWNE If this change pertains to more than one well and the names a Previous Well Owner FULL NAME OF COMPANY, ORGANIZATION, OR INDIVIDUAL MAILING ADDRESS CITY / STATE / ZIP CODE CONTACT PERSON NAME AND TITLE TELEPHONE NUMBER FAX SECTION 4. CHANGE OF WELL INFORMATION (No Fee NOTE: Applies only to wells that have already been drilled. For pro EXPLAIN WATER LEVEL= 255 FTL 55-6314444 TS APPARENT DU 1 I HEREBY CERTIFY that the above statements are true to the bes TYPE OR PRINT, NAME AND TITLE	his request and issue authorization to the new donment. New Well Drilling Contractor FULL NAME OF COMPANY, ORGANIZATION, OR INDIVIDUAL DWR LICENSE NUMBER ROC LICENSE CATEGORY TELEPHONE NUMBER RSHIP (\$10 Fee Required) FAX RSHIP (\$10 Fee Required) TELEPHONE NUMBER FULL NAME OF COMPANY, ORGANIZATION, OR INDIVIDUAL MAILING ADDRESS CITY / STATE / ZIP CODE CONTACT PERSON NAME AND TITLE TELEPHONE NUMBER REQUIRED NO FEE posed wells, an amended Notice of Intent to Drill a Well must be filed .S.D., (FROM LAND SURFACE DATUM) PLTCATC OF 55-616461. to fmy knowledge and belief.

Janet Napolitano Governor

Mark Winkleman State Land Commissioner Arizona State Land Department



1616 West Adams Street Phoenix, AZ 85007 www.land.state.az.us

RECEIVED

APR 3 - 2007

April 3, 2007

WATER MGMT

Arizona Department of Water Resources Water Management Support Section 3550 North Central Avenue Phoenix, AZ 85012

Dear ADWR Staff:

Enclosed please find a "Request to Change Well Information" form for ADWR well registration number: 55-616461.

If you have any questions, please call me at (602) 542-2672.

Sincerely, ncard Jim Sicard

Water Resource Specialist Water Rights and Agriculture Section

JWS: kr

Enclosure

Cc: John Patton, Range Resource Area Manager, ASLD Lease file 07-371 Well file Read file

	Ariz	zona De	Arizona Department of Water Resources GWSI Well Report	It of V	vater ke	source	SS GW	SI Wei	II Kepor	ب			
Well Site ID	330040111035301	035301	Local ID		D-05-13 07BCC		Quad Name		GRAYBACK				Page 1
Meridian	Site Type R	Reliability	Topo Setting	Source	Map Scale	e Latitude		Longitude	Accuracy	Lat DD	Long DD	UTM East	UTM North
ڻ د	M	o	o O	ADWR	024000	33 0 40		111 3 53	۲ ۲	33.011111	-111.064722	493954,545	3652329,409
ADWR File 55- Num	Altitude	Altitude Method	Altitude Accuracy	USGS Basin	Sub Basin	n ADWR Basin		State	County	Site Uses	Water Uses	Hole Depth	Well Depth
616461	2905	W	10	rsc	NOU	NOO	z	AZ	21	M	I	0	0
Geo Unit	Date C Created 12/12/1996	Complete?	Current Index Book										
Well Lifts	Date Visited	ad Complete?	Lin	Power Me	Meter Number	Pwr Co	Hp Acco	Account Number	er Divider	Source	Method		
	11/18/1996	۲. ۱. ۱.	S	ш			0		0				
Site Inventories	Date Inventoried	Complete?		bried									
	11/18/1996	Q	A OVERBY	ВΥ									
Water Levels	Date Measured	Complete?	ste? Depth to Water		Method Sou	Source W	Water Level Elevation	Remark					
	11/18/1996	Q	256.6	(m	Λ	A	2648.4						
	3/4/1998		256.3	~		A	2648.7				-		
Measuring Points	ls Date Established	Complete?	ete? Msmt Point Height	1.	Description								
	11/18/1996	ĝ			HISP								
Water Quality	Date Collected	Complete?		Specific Conductance	Fluoride	Deg C	Чd	Alk	Alkilinity D	Disolved Oxygen	Disolved Solids		
	8/20/1996	G	830	0	0.7	24	7.1	Ň.	297	0	0		
No Well Completion Data Found	tion Data Foun	đ											
No Well Log Data Found	ta Found												
No Owner Site Name Data Found	Jame Data Four	pu											
No Well Owner Data Found	Data Found												
No Pumping Discharge Data Found	scharge Data Fo	puno											
No Remarks Data Found	ta Found												

Arizona Department of Water Resources GWSI Well Report

Report genenerated on 4/9/2010

DEPARTMENT OF WATER RESOURCES 99 EAST VIRGINIA AVENUE

PHOENIX, ARIZONA 85004

REGISTRATION OF EXISTING WELLS

READ INSTRUCTIONS ON BACK OF THIS FORM BEFORE COMPLETING PRINT OR TYPE – FILE IN DUPLICATE

		LICATE	18
		FOR OFFICE USE C	
	_	1	11.461
REGISTRATION FEE (CHECK ONE)	RE	GISTRATION NO. 55- $\frac{27}{5}$	7 lice
EXEMPT WELL (NO CHARGE)	Fi	LED 6/14/82 AT_	4:250
	FI	LED (DATE) AT	(TIME)
	и п	A	
	AM		
. Name of Registrant:			
THE STATE OF ARIZONA	- STATE LAND DEF	ARTMENT	
_1624 W. ADAMS	PHOENI (City)	X ARIZONA (State)	85007
	(city)	(State)	(Ζιμι
. File and/or Control Number under p	revious groundwater law:		
(File Number)	35- (Control Number)		
		· · · · · ·	
3. a. The well is located within the			
of Township		£, G& SR	B & M, in the
County of Pina /	·		
b. If in a subdivision: Name of su	bdivision		
Lot No, Address			
 If for irrigation use, number of acre Owner of land on which well is foce 			
NOT APPLIC	ABLE		
(Address)	(City)	(State)	(Zip)
7. Well data (If data not available, writ			
a. Depth of Well		_ feet	
b. Diameter of casing		_ inches	
c. Depth of casing	N/A	feet	
d. Type of casing	steel	·	
e. Maximum pump capacity	20	_ gallons per minute.	
f. Depth to water	40	feet_below_land_surfac	ce.
g. Date well completed <u>Prio</u>	n to 1952 (Day) (Yea		
B. The place(s) of use of water. If san		-	
¼¼¼, Section			
¼¼¼, Section	I ownship	Range	
Attach additional sheet if necessary.			
Actions additional sheet if hecessaly.			
	r	0	$\rho \rightarrow$
9. DATE June 14, 1982 SIGNATUR	E OF REGISTRANT	Gerald 2-	Smot
9. DATE <u>June 14, 1982</u> SIGNATURI	E OF REGISTRANT	Jenka-	Sm.D. ISSIONER

INSTRUCTIONS FOR COMPLETING REGISTRATION FORM

General Instructions

- 1. A person who owns an "Existing Well" shall register the well, pursuant to A.R.S. 45-593, by filing this form in <u>duplicate</u> with the Department of Water Resources not later than midnight June 14, 1982. The form must be completed and signed. Failure to do so will constitute a violation of A.R.S. 45-593, and may subject the well owner to injunction and/or civil penalties, pursuant to A.R.S. Title 45, Article 12.
- An "Existing Well" means, (1) a well which was drilled on or before June 12, 1980 and which is not abandoned or sealed, or (2) a well which was not completed on or before June 12, 1980, but for which a Notice of Intention to Drill was on file with the Arizona Water Commission on or before June 12, 1980.
- 3. No registration fee is required for Exempt Wells. A \$10.00 registration fee must accompany registration forms for all Non-Exempt Wells.
- 4. An "Exempt Well" means a well having a pump with a maximum capacity of not more than 35 gallons per minute which is used to withdraw groundwater. An Exempt Well may include the non-commercial irrigation of not more than 1 acre of land.
- 5. A "Non-Exempt Well" means a well that is not an "Exempt Well".

INSTRUCTIONS FOR REGISTRATION QUESTIONS

- The Registrant must be the owner of the well and may be an individual, public or private corporation, company, partnership, firm, association, society, estate, trust, any other private organization or enterprise, the United States, any state, territory or country or a governmental entity, political subdivision or municipal corporation organized under or subject to the constitution and laws of this State.
- If you own an existing irrigation well drilled at any time, or any other type of well drilled on or after June 20, 1968, you should have an assigned control and/or file number. Write these numbers in item 2. If you do not know the number, please explain the reason on the form or on an attached sheet.
- 3. a. Fill in the Section, Township and Range in all cases if it is available.
 - b. If the well is in a subdivision and you have this information, give the subdivision name, Lot Number, and Address.
- 4. Show all purposes for which the water is used.
- 5. If the well is used for irrigation, give the number of acres irrigated in 1980 from the well.
- 6. If the owner of the land is an individual, give the last name, first name, middle initial. If the owner of the land is a corporation, partnership, firm, etc., fill in the appropriate title.
- 7. Complete the section on Well Data with the most accurate information available to you. If the data is not available, write N/A in the blanks.
- 8. Give the legal description of the place of use of the water. If place of use is in a subdivision and legal description is not available, give the subdivision name, Lot Number and/or address on the blank line.
- 9. The person in whose name a well is registered shall notify the Department of any change in ownership and shall keep all information on the registration record current and accurate. A form entitled "Change of Well Information/Ownership" is available for this purpose. A blank form will be furnished with the returned duplicate copy of the registration form.

DEPARTMENT OF WATER RESOURCES 99 EAST VIRGINIA AVENUE

PHOENIX, ARIZONA 85004

REGISTRATION OF EXISTING WELLS

READ INSTRUCTIONS ON BACK OF THIS FORM BEFORE COMPLETING PRINT OR TYPE – FILE IN DUPLICATE

		LICATE	18
		FOR OFFICE USE C	
	_	1	11.461
REGISTRATION FEE (CHECK ONE)	RE	GISTRATION NO. 55- $\frac{27}{5}$	7 lice
EXEMPT WELL (NO CHARGE)	Fi	LED 6/14/82 AT_	4:250
	FI	LED (DATE) AT	(TIME)
	и п	A	
	AM		
. Name of Registrant:			
THE STATE OF ARIZONA	- STATE LAND DEF	ARTMENT	
_1624 W. ADAMS	PHOENI (City)	X ARIZONA (State)	85007
	(city)	(State)	(Ζιμι
. File and/or Control Number under p	revious groundwater law:		
(File Number)	35- (Control Number)		
		· · · · · ·	
3. a. The well is located within the			
of Township		£, G& SR	B & M, in the
County of Pina /	·		
b. If in a subdivision: Name of su	bdivision		
Lot No, Address			
 If for irrigation use, number of acre Owner of land on which well is foce 			
NOT APPLIC	ABLE		
(Address)	(City)	(State)	(Zip)
7. Well data (If data not available, writ			
a. Depth of Well		_ feet	
b. Diameter of casing		_ inches	
c. Depth of casing	N/A	feet	
d. Type of casing	steel	·	
e. Maximum pump capacity	20	_ gallons per minute.	
f. Depth to water	40	feet_below_land_surfac	ce.
g. Date well completed <u>Prio</u>	n to 1952 (Day) (Yea		
B. The place(s) of use of water. If san		-	
¼¼¼, Section			
¼¼¼, Section	I ownship	Range	
Attach additional sheet if necessary.			
Actions additional sheet if hecessaly.			
	r	0	$\rho \rightarrow$
9. DATE June 14, 1982 SIGNATUR	E OF REGISTRANT	Gerald 2-	Smot
9. DATE <u>June 14, 1982</u> SIGNATURI	E OF REGISTRANT	Jenka-	Sm.D. ISSIONER

INSTRUCTIONS FOR COMPLETING REGISTRATION FORM

General Instructions

- 1. A person who owns an "Existing Well" shall register the well, pursuant to A.R.S. 45-593, by filing this form in <u>duplicate</u> with the Department of Water Resources not later than midnight June 14, 1982. The form must be completed and signed. Failure to do so will constitute a violation of A.R.S. 45-593, and may subject the well owner to injunction and/or civil penalties, pursuant to A.R.S. Title 45, Article 12.
- An "Existing Well" means, (1) a well which was drilled on or before June 12, 1980 and which is not abandoned or sealed, or (2) a well which was not completed on or before June 12, 1980, but for which a Notice of Intention to Drill was on file with the Arizona Water Commission on or before June 12, 1980.
- 3. No registration fee is required for Exempt Wells. A \$10.00 registration fee must accompany registration forms for all Non-Exempt Wells.
- 4. An "Exempt Well" means a well having a pump with a maximum capacity of not more than 35 gallons per minute which is used to withdraw groundwater. An Exempt Well may include the non-commercial irrigation of not more than 1 acre of land.
- 5. A "Non-Exempt Well" means a well that is not an "Exempt Well".

INSTRUCTIONS FOR REGISTRATION QUESTIONS

- The Registrant must be the owner of the well and may be an individual, public or private corporation, company, partnership, firm, association, society, estate, trust, any other private organization or enterprise, the United States, any state, territory or country or a governmental entity, political subdivision or municipal corporation organized under or subject to the constitution and laws of this State.
- If you own an existing irrigation well drilled at any time, or any other type of well drilled on or after June 20, 1968, you should have an assigned control and/or file number. Write these numbers in item 2. If you do not know the number, please explain the reason on the form or on an attached sheet.
- 3. a. Fill in the Section, Township and Range in all cases if it is available.
 - b. If the well is in a subdivision and you have this information, give the subdivision name, Lot Number, and Address.
- 4. Show all purposes for which the water is used.
- 5. If the well is used for irrigation, give the number of acres irrigated in 1980 from the well.
- 6. If the owner of the land is an individual, give the last name, first name, middle initial. If the owner of the land is a corporation, partnership, firm, etc., fill in the appropriate title.
- 7. Complete the section on Well Data with the most accurate information available to you. If the data is not available, write N/A in the blanks.
- 8. Give the legal description of the place of use of the water. If place of use is in a subdivision and legal description is not available, give the subdivision name, Lot Number and/or address on the blank line.
- 9. The person in whose name a well is registered shall notify the Department of any change in ownership and shall keep all information on the registration record current and accurate. A form entitled "Change of Well Information/Ownership" is available for this purpose. A blank form will be furnished with the returned duplicate copy of the registration form.

AZ DEPARTMENT OF WATER RESOURCES

WELL REGISTRY REPORT - WELLS55

Location D 5	.0 13.0	7 B C C	Well Reg.No 55 - 631444	Cancelled	AMA NOT WITHIN ANY AMA OR INA
Registered Name	BADER, RIC RT 1 BOX 8	сκ.			le Type REGISTERED WELL ue Date 03/24/1982
	HIGLEY	AZ 8523	36		
Owner Driller No. Driller Name Driller Phone County	-		Regis	Watershed red Water Uses tered Well Uses	DONNELLY WASH LOWER GILA RIVER STOCK WATER PRODUCTION
Intended Ca	pacity GPM	0.00	Dis	scharge Method Power	NONE NO POWER CODE LISTED
Well Depth	0.00		Case Diam 0	.00	Tested Cap 0.00
Pump Cap. Draw Down		• w	ater Level 0	.00 .00 .00	CRT Log Finish NO CASING CODE LISTED
Contaminal	tion Site:	NO - NOT IN ANY WQAI	RF SITE		
Comments	Duplicate reg	gistration with ASLD's 55	5-616461.		
Current Acti	ion				
Actio	on Comment:				
Action Histo	-	CHANGE OF WELL LE	GAL DESCRIPTION	I	
Actio	on Comment:	OLD LEGAL DESC: D(5.0-13.0) 7 CC0		
4/9/2010		CHANGE IN CONTAM			
	on Comment:	OLD WQARF code: nu	الر		

··-- ·

(602) 771-85 WWW.azwate			Change Well Information
 You <u>must</u> include wit 	order for any required fee(s)		FILE NUMBER - 2007 WELL REGISTRATION NUMB
** PLEASE PRINT CLEARL	Y **	WATER	MGMT 55-616461
SECTION IN REGISTRY Well Owner	INFORMATION IN A SALE OF A	THE REPORT OF A DECK	
FULL NAME OF COMPANY, ORGA		Location of Well	
AKIZONA STA	TELAND DEPT	WELL LOCATION ADDRESS	S(IFANY) D(S-13) 7 BCC.
MAILING ADDRESS		TOWNSHIP (N/S) RANGE (E/W)	SECTION 160 ACRE 40 ACRE 10 ACRE
CITY/STATE/ZIP CODE	<u>1/NS</u>	55 13E	7 NW 1/2 SW 1/2 SW
PHOENIX CONTACT PERSON NAME AND TT	AZ 85007	Degrees Minuton	40 "N //1 " 3 '52 "
			IGITUDE (CHECK ONE) X *GPS: Hand Held
TELEPHONE NUMBER	FAX	IF GPS WAS USED, GEOGR	Conventional Survey
542-2672	542-3507	OUNTY ASSESSOR'S PAR	ease specify):
		BOOK MAP	PARCEI IS LOCATED
Type of Request (CHECKO	NEWS	an a	PINAL
	NE) Contractor Change of Weil		
(Fill out Section 2)	(Fill out Section		Change of Well Information ocation, use, etc.) (Fill out Section 4)
drilling firm prior to the co Current Well Drilling Con FULL NAME OF COMPANY, ORGAN	a well, the Department must receive the commencement of well drilling or aband- tractor.	New Well Drilling Co	Intractor
DWR LICENSE NUMBER			
		DWR LICENSE NUMBER	
	EAX	DWR LICENSE NUMBER	ROC LICENSE CATEGORY
	FAX	DWR LICENSE NUMBER	FAX
		TELEPHONE NUMBER	FAX
TELEPHONE NUMBER			FAX
SECTION CONTENTS OF THE SECTION OF T	OF GHANGE OF WELLOWNER more than one well and the names are	TELEPHONE NUMBER	FAX C) \$10 FEE ee is required.
TELEPHONE NUMBER	OF GHANGE OF WELLOWNER more than one well and the names are	TELEPHONE NUMBER	FAX
SECTION CONTENTS OF THE SECTION OF T	TOF GHANGE OF WELLOWNER more than one well and the names are ZATION, OR INDIVIDUAL	TELEPHONE NUMBER	FAX C) \$10 FEE ee is required.
TELEPHONE NUMBER SECTION SISTATEMENT If this change pertains to r Previous Well Owner FULL NAME OF COMPANY, ORGANI MAILING ADDRESS	COT CHAINCE OF WEEL OWNER more than one well and the names are ZATION, OR INDIVIDUAL	TELEPHONE NUMBER SHIP (1000 Require the same, only one \$10 f New Well Owner FULL NAME OF COMPANY, OF MAILING ADDRESS	FAX C) \$10 FEE ee is required.
TELEPHONE NUMBER SESTION COST ATTEMIENT If this change pertains to r Previous Well Owner FULL NAME OF COMPANY, ORGANI MAILING ADDRESS CITY / STATE / ZIP CODE	OF CHAINCE OF WERE OWNER more than one well and the names are ZATION, OR INDIVIDUAL	TELEPHONE NUMBER SHIP (1912 CC Require the same, only one \$10 f New Well Owner FULL NAME OF COMPANY, OF MAILING ADDRESS CITY / STATE / ZIP CODE	FAX C \$10 FEE RGANIZATION, OR INDIVIDUAL
TELEPHONE NUMBER SECTION CONTACT PERSON NAME AND TITLE TELEPHONE NUMBER SECTION CONTACT PERSON NAME AND TITLE	OF CHAINCE OF WERE OWNER more than one well and the names are ZATION, OR INDIVIDUAL	TELEPHONE NUMBER SHIP (1000 Require the same, only one \$10 f New Well Owner FULL NAME OF COMPANY, OF MAILING ADDRESS	FAX Comparison State St
TELEPHONE NUMBER SECTION CONTAILEMENT If this change pertains to Previous Well Owner Full NAME OF COMPANY, ORGANI	E	TELEPHONE NUMBER SHIP (1912 CC Require the same, only one \$10 f New Well Owner FULL NAME OF COMPANY, OF MAILING ADDRESS CITY / STATE / ZIP CODE	FAX Comparison State St
TELEPHONE NUMBER SECTION CONTACT PERSON NAME AND TITLE TELEPHONE NUMBER	E	TELEPHONE NUMBER SHIP (1) TELEPHONE NUMBER the same, only one \$10 f New Well Owner FULL NAME OF COMPANY, OF MAILING ADDRESS CITY / STATE / ZIP CODE CONTACT PERSON NAME AND TELEPHONE NUMBER	FAX CONTINUE REAL REAL REAL REAL PAX FAX
TELEPHONE NUMBER SECTION CONTACT PERSON NAME AND TITLE TELEPHONE NUMBER	E	TELEPHONE NUMBER SHIP (1) TELEPHONE NUMBER the same, only one \$10 f New Well Owner FULL NAME OF COMPANY, OF MAILING ADDRESS CITY / STATE / ZIP CODE CONTACT PERSON NAME AND TELEPHONE NUMBER	FAX CI EVANUE CONTINUE
TELEPHONE NUMBER SECTION CONTACT PERSON NAME AND TITLE TELEPHONE NUMBER SECTION 44 CHANCE OF A	ZATION, OR INDIVIDUAL	TELEPHONE NUMBER SHIT (SILLI LE REOUII the same, only one \$10 f New Well Owner FULL NAME OF COMPANY, OF MAILING ADDRESS CITY / STATE / ZIP CODE CONTACT PERSON NAME AND TELEPHONE NUMBER GUILTED	FAX C STITLE FAX
TELEPHONE NUMBER SECTIONS STATEMENT If this change pertains to a Previous Well Owner FULL NAME OF COMPANY, ORGANI, MAILING ADDRESS CITY / STATE / ZIP CODE CONTACT PERSON NAME AND TITLE TELEPHONE NUMBER SECTION AGE ANGE OF A OTE: Applies only to wells tha XPLAIN	E FAX WEREINFORMATION (No Free Re t have already been drilled. For propo	TELEPHONE NUMBER SHIT (SIDI LE REOUIR the same, only one \$10 f New Well Owner FULL NAME OF COMPANY, OF MAILING ADDRESS CITY / STATE / ZIP CODE CONTACT PERSON NAME AND TELEPHONE NUMBER GUILTED Sed wells, an amended N	FAX GO \$10 FEE ee is required. \$10 FEE RGANIZATION, OR INDIVIDUAL (2) (2) (2) (2) (2) (2) (2) (2) (2) (2)
TELEPHONE NUMBER SECTION CONTACT PERSON MAILING ADDRESS CITY / STATE / ZIP CODE CONTACT PERSON NAME AND TITLE TELEPHONE NUMBER SECTION (AGE/ANGEOR) OTE: Applies only to wells tha XPLAIN WATER LEV 55-631444 T	E FAX WEALINEORMATION (NO FEER thave already been drilled. For propo $\mathcal{E} L = 255$ FT LS S APPARE AUT DUAL	TELEPHONE NUMBER SHIF (SUPPORE RECOMPANY, OF NOW, WEIL OWNER FULL NAME OF COMPANY, OF MAILING ADDRESS CITY / STATE / ZIP CODE CONTACT PERSON NAME AND TELEPHONE NUMBER Sed wells, an amended N D. (FRCMLAN	FAX \$10 FEE ee is required. SGANIZATION, OR INDIVIDUAL O TITLE FAX NO FEE otice of Intent to Drill a Well must be filed. D SUR FACE DATUM
TELEPHONE NUMBER SECTION COMPANY, ORGANI MAILING ADDRESS CITY / STATE / ZIP CODE CONTACT PERSON NAME AND TITLE TELEPHONE NUMBER SECTION COMPANY to well's that EXPLAIN WATER LEV 55-6314444 I HEREBY CERTIFY that the at	E FAX WEALINEORMATION (NO FEER thave already been drilled. For propo $\mathcal{E} L = 255$ FT LS S APPARE AUT DUAL	TELEPHONE NUMBER SHIF (SUPPORE RECOMPANY, OF NOW, WEIL OWNER FULL NAME OF COMPANY, OF MAILING ADDRESS CITY / STATE / ZIP CODE CONTACT PERSON NAME AND TELEPHONE NUMBER Sed wells, an amended N D. (FRCMLAN	FAX \$10 FEE ee is required. SGANIZATION, OR INDIVIDUAL O TITLE FAX NO FEE otice of Intent to Drill a Well must be filed. D SUR FACE DATUM
TELEPHONE NUMBER SECTION GAS ATEMEN Telephone of company, organi MAILING ADDRESS CITY / STATE / ZIP CODE CONTACT PERSON NAME AND TITLE TELEPHONE NUMBER SECTION (A GEANGEOR) OTE: Applies only to wells tha XPLAIN WATER LEV 55-6314444 T	E FAX WELL INFORMATION (No factor E = 255 FTLS S APPARENT DUPL DOVE statements are true to the best of	TELEPHONE NUMBER SHIF (SUPPORE RECOMPANY, OF NOW, WEIL OWNER FULL NAME OF COMPANY, OF MAILING ADDRESS CITY / STATE / ZIP CODE CONTACT PERSON NAME AND TELEPHONE NUMBER Sed wells, an amended N D. (FRCMLAN	FAX \$10 FEE ee is required. SGANIZATION, OR INDIVIDUAL O TITLE FAX NO FEE otice of Intent to Drill a Well must be filed. D SUR FACE DATUM

Janet Napolitano Governor

Mark Winkleman State Land Commissioner Arizona State Land Department



1616 West Adams Street Phoenix, AZ 85007 www.land.state.az.us

RECEIVED

April 3, 2007 APR 3 - 2007

WATER MGMT

Arizona Department of Water Resources Water Management Support Section 3550 North Central Avenue Phoenix, AZ 85012

Dear ADWR Staff:

Enclosed please find a "Request to Change Well Information" form for ADWR well registration number: 55-616461.

If you have any questions, please call me at (602) 542-2672.

Sincerely, reard

Jim Sicard Water Resource Specialist Water Rights and Agriculture Section

JWS: kr

Enclosure

Cc: John Patton, Range Resource Area Manager, ASLD Lease file 07-371 Well file Read file

"Serving Arizona's Schools and Public Institutions Since 1915"

DEPARTMENT OF WATER RESOURCES

• · ·

.

99 EAST VIRGINIA AVENUE

PHOENIX, ARIZONA 85004

REGISTRATION OF EXISTING WELLS

READ INSTRUCTIONS ON BACK OF THIS FORM BEFORE COMPLETING	
PRINT OR TYPE – FILE IN DUPLICATE	
• · · · · · · · · · · · · · · · · · · ·	

	•	U8
	ARIZONA	FOR OFFICE USE ONLY
	DEPT. OF	REGISTRATION NO. 55- 631444
REGISTRATION FEE (CHECK ONE)	A tree to the	FILE NO. D(J-13)7CC
EXEMPT WELL (NO CHARGE)	'82 HAR 24 P1 :17	FILED MAR 24 1982 AT / 17 02
NON-EXEMPT WELL - \$10.00	MATT D	
	WATER Resources	INA
Name of Registrant:		
TEH CUP Rouch / ETCh PA	LASTERING LARP	- Kreins Fatel PRES.
STAR ROUTE	ARAM MES	-KERNET FOTCH PRES. A. A.2. 85202 (State) (Zip)
(Address)	(City)	(State) (Zip)
File and/or Control Number under p	previous groundwater la	aw:
78-115430 (File Number)	35-	
		L
		¼, Section7
of Township <u>50</u>	<u>N/S</u> , Range <u>/ 3</u>	? <i>E</i> , <u>E/W</u> , G & SRB & M, in th
County of <u>Priva</u> L	·	
b. If in a subdivision: Name of su	ubdivision	
Lot No, Address		
• • • • • • • • • • • • • • • • • • • •		ockwater - domestic - municipal - industria
	<u>کر</u>	· · · · · · · · · · · · · · · · · · ·
. If for irrigation use, number of acre . Owner of land on which well is loc		
(Address)	(City) (State) (Zip)
. Well data (If data not available, wri	ite N/A)	
a. Depth of Well	<u> </u>	feet
b. Diameter of casing/	<u> </u>	inches
c. Depth of casing		feet
d. Type of casing/_/_	-4	·
e. Maximum pump capadity		gallons per minute.
f. Depth to water		feet below land surface.
g. Date well completed(Month)	(Day)	(Уеат)
3. The place(s) of use of water. If same		
		Range
¼¼¼, Section	Township	Range
Attack additional start if your		
Attach additional sheet if necessary		1 - A
9. date <u>3-24-85</u> signatur	E OF REGISTRANT	Williamer, Then Minagen
	·	MICROFILMED

INSTRUCTIONS FOR COMPLETING REGISTRATION FORM

General Instructions

- A person who owns an "Existing Well" shall register the well, pursuant to A.R.S. 45-593, by filing this form in <u>duplicate</u> with the Department of Water Resources not later than midnight June 14, 1982. The form must be completed and signed. Failure to do so will constitute a violation of A.R.S. 45-593, and may subject the well owner to injunction and/or civil penalties, pursuant to A.R.S. Title 45, Article 12.
- An "Existing Well" means, (1) a well which was drilled on or before June 12, 1980 and which is not abandoned or sealed, or (2) a well which was not completed on or before June 12, 1980, but for which a Notice of Intention to Drill was on file with the Arizona Water Commission on or before June 12, 1980.
- 3. No registration fee is required for Exempt Wells. A \$10.00 registration fee must accompany registration forms for all Non-Exempt Wells.
- 4. An "Exempt Well" means a well having a pump with a maximum capacity of not more than 35 gallons per minute which is used to withdraw groundwater. An Exempt Well may include the non-commercial irrigation of not more than 1 acre of land.
- 5. A "Non-Exempt Well" means a well that is not an "Exempt Well".

INSTRUCTIONS FOR REGISTRATION QUESTIONS

- The Registrant must be the owner of the well and may be an individual, public or private corporation, company, partnership, firm, association, society, estate, trust, any other private organization or enterprise, the United States, any state, territory or country or a governmental entity, political subdivision or municipal corporation organized under or subject to the constitution and laws of this State.
- If you own an existing irrigation well drilled at any time, or any other type of well drilled on or after June 20, 1968, you should have an assigned control and/or file number. Write these numbers in item 2. If you do not know the number, please explain the reason on the form or on an attached sheet.
- 3. a. Fill in the Section, Township and Range in all cases if it is available.
 - b. If the well is in a subdivision and you have this information, give the subdivision name, Lot Number, and Address.
- 4. Show all purposes for which the water is keed, and a
- 5. If the well is used for irrigation, give the number of acres irrigated in 1980 from the well.
- 6. If the owner of the land is an individual, give the last name, first name, middle initial. If the owner of the land is a corporation, partnership, firm, etc., fill in the appropriate title.

49120MV

- 7. Complete the section on Well Data with the most accurate information available to you. If the data is not available, write N/A in the blanks.
- 8. Give the legal description of the place of use of the water. If place of use is in a subdivision and legal description is not available, give the subdivision name, Lot Number and/or address on the blank line.
- 9. The person in whose name a well is registered shall notify the Department of any change in ownership and shall keep all information on the registration record current and accurate. A form entitled "Change of Well Information/Ownership" is available for this purpose. A blank form will be furnished with the returned duplicate copy of the registration form.

	WATER RESOURCES rginia Avenue		
	te 100 rizona 85004		
CHANGE OF WE	LL INFORMATION		
Registration Number 55- 631444			
I request the following information be cha	nged in Well File Numbe	erD(5-	-13)7 cc
		_	
Date October 15 , 19 85	- <u>Aun linh</u> Signature of Well Own	ner	
STATEMENT OF CHA	Kent Fitch NGE OF WELL OWNERSHIP		
I, Kent Fitch	, state that	I am (no	longer) the
(mew) owner of the well described below:			
Township 58 Range 13E Section 7	, ^½ SW ½	¹ ⁄ ₄	
Registration #556314441	Tile No. <u>D(5-13)7</u> cc		
Kent_Fitch Previous Owner	Rick Bader New Owner	<u>.</u>	
The Fitch Corporation	Dobson-Bader		
514 South Drew, Suite A Address	Rt. 1, Box 8 Address		
Mesa, AZ 85202 City State Zip	<u>Higley.</u> City	AZ State	85236 Zip
City State Zip	0103	JULALG	210

NOTE: ARS \$45-593 requires that the Department be notified of change of well ownership and that the well owner is required to keep the Department's Well Registration records current and accurate. Well data and ownership changes must be submitted within <u>30 days</u> after changes take place.

101 NOTE: SAVE THIS FORM TO REPORT FUTURE ITELEN CHANGES IN OWNERSHIP OR WELL NOV 18 1985 ∞ DATA SUCH AS PUMP CAPACITY, ETC. DEPT OF WATER RESOURCE INPUT 1985 MICROFILMED

DWR-55-51-12/83

DEPARTMENT OF WATER RESOURCES

• · ·

.

99 EAST VIRGINIA AVENUE

PHOENIX, ARIZONA 85004

REGISTRATION OF EXISTING WELLS

READ INSTRUCTIONS ON BACK OF THIS FORM BEFORE COMPLETING	
PRINT OR TYPE – FILE IN DUPLICATE	
• · · · · · · · · · · · · · · · · · · ·	

	•	U8
	ARIZONA	FOR OFFICE USE ONLY
	DEPT. OF	REGISTRATION NO. 55- 631444
REGISTRATION FEE (CHECK ONE)	A transmitter	FILE NO. D(J-13)7CC
EXEMPT WELL (NO CHARGE)	'82 HAR 24 P1 :17	FILED MAR 24 1982 AT / 17 02
NON-EXEMPT WELL - \$10.00	MATT D	
	WATER Resources	INA
Name of Registrant:		
TEH CUP Rouch / ETCh PA	LASTERING LARP	- Kreins Fatel PRES.
STAR ROUTE	ARAM MES	-KERNET FOTCH PRES. A. A.2. 85202 (State) (Zip)
(Address)	(City)	(State) (Zip)
File and/or Control Number under p	previous groundwater la	aw:
78-115430 (File Number)	35-	
		L
		¼, Section7
of Township <u>50</u>	<u>N/S</u> , Range <u>/ 3</u>	? <i>E</i> , <u>E/W</u> , G & SRB & M, in th
County of <u>Priva</u> L	·	
b. If in a subdivision: Name of su	ubdivision	
Lot No, Address		
• • • • • • • • • • • • • • • • • • • •		ockwater - domestic - municipal - industria
	<u>کر</u>	· · · · · · · · · · · · · · · · · · ·
. If for irrigation use, number of acre . Owner of land on which well is loc		
(Address)	(City) (State) (Zip)
. Well data (If data not available, wri	ite N/A)	
a. Depth of Well	<u> </u>	feet
b. Diameter of casing/	<u> </u>	inches
c. Depth of casing		feet
d. Type of casing/_/_	-4	·
e. Maximum pump capadity		gallons per minute.
f. Depth to water		feet below land surface.
g. Date well completed(Month)	(Day)	(Уеат)
3. The place(s) of use of water. If same		
		Range
¼¼¼, Section	Township	Range
Attack additional start if your		
Attach additional sheet if necessary		1 - A
9. date <u>3-24-85</u> signatur	E OF REGISTRANT	Williamer, Then Minagen
	·	MICROFILMED

INSTRUCTIONS FOR COMPLETING REGISTRATION FORM

General Instructions

- A person who owns an "Existing Well" shall register the well, pursuant to A.R.S. 45-593, by filing this form in <u>duplicate</u> with the Department of Water Resources not later than midnight June 14, 1982. The form must be completed and signed. Failure to do so will constitute a violation of A.R.S. 45-593, and may subject the well owner to injunction and/or civil penalties, pursuant to A.R.S. Title 45, Article 12.
- An "Existing Well" means, (1) a well which was drilled on or before June 12, 1980 and which is not abandoned or sealed, or (2) a well which was not completed on or before June 12, 1980, but for which a Notice of Intention to Drill was on file with the Arizona Water Commission on or before June 12, 1980.
- 3. No registration fee is required for Exempt Wells. A \$10.00 registration fee must accompany registration forms for all Non-Exempt Wells.
- 4. An "Exempt Well" means a well having a pump with a maximum capacity of not more than 35 gallons per minute which is used to withdraw groundwater. An Exempt Well may include the non-commercial irrigation of not more than 1 acre of land.
- 5. A "Non-Exempt Well" means a well that is not an "Exempt Well".

INSTRUCTIONS FOR REGISTRATION QUESTIONS

- The Registrant must be the owner of the well and may be an individual, public or private corporation, company, partnership, firm, association, society, estate, trust, any other private organization or enterprise, the United States, any state, territory or country or a governmental entity, political subdivision or municipal corporation organized under or subject to the constitution and laws of this State.
- If you own an existing irrigation well drilled at any time, or any other type of well drilled on or after June 20, 1968, you should have an assigned control and/or file number. Write these numbers in item 2. If you do not know the number, please explain the reason on the form or on an attached sheet.
- 3. a. Fill in the Section, Township and Range in all cases if it is available.
 - b. If the well is in a subdivision and you have this information, give the subdivision name, Lot Number, and Address.
- 4. Show all purposes for which the water is keed, and a
- 5. If the well is used for irrigation, give the number of acres irrigated in 1980 from the well.
- 6. If the owner of the land is an individual, give the last name, first name, middle initial. If the owner of the land is a corporation, partnership, firm, etc., fill in the appropriate title.

49120MV

- 7. Complete the section on Well Data with the most accurate information available to you. If the data is not available, write N/A in the blanks.
- 8. Give the legal description of the place of use of the water. If place of use is in a subdivision and legal description is not available, give the subdivision name, Lot Number and/or address on the blank line.
- 9. The person in whose name a well is registered shall notify the Department of any change in ownership and shall keep all information on the registration record current and accurate. A form entitled "Change of Well Information/Ownership" is available for this purpose. A blank form will be furnished with the returned duplicate copy of the registration form.

	WATER RESOURCES rginia Avenue	
	te 100 rizona 85004	
CHANGE OF WE	LL INFORMATION	
Registration Number 55- 631444		
I request the following information be cha	nged in Well File Number <u>D(5-13)</u>	<u>7 cc</u>
Date October 15 , 19 85		
STATEMENT OF CHA	Kent Fitch NGE OF WELL OWNERSHIP	
I, Kent Fitch	, state that I am (no lon	ger) the
(mew) owner of the well described below:		
Township 55 Range 13E Section 7	, <u></u>	
Registration #55- <u>631444</u>	Tile No. <u>D(5-13)7</u> cc	
Kent_Fitch Previous Owner	Rick Bader New Owner	
The Fitch Corporation	Dobson-Bader	
514 South Drew, Suite A Address	<u>Rt. 1, Box 8</u> Address	
Mesa, AZ 85202 City State Zip	Higley, AZ City State	85236 Zip
	-	-1

NOTE: ARS \$45-593 requires that the Department be notified of change of well ownership and that the well owner is required to keep the Department's Well Registration records current and accurate. Well data and ownership changes must be submitted within <u>30 days</u> after changes take place.

101 NOTE: SAVE THIS FORM TO REPORT FUTURE ITELEN CHANGES IN OWNERSHIP OR WELL NOV 18 1985 ∞ DATA SUCH AS PUMP CAPACITY, ETC. DEPT OF WATER RESOURCE INPUT 1985 MICROFILMED

DWR-55-51-12/83

	SURFACE WATER A	
Information Style Myern Str BY	JEANNIE AGUILAR	DATE 6-28-05
APPLICANT the hum	npReducithan Mario Tim	4 4/4/ 16HECK NO. 77120033
3 <u>- 36</u> REGISTRY NO. <u>21</u>	18947,28948,21169 1182-21186	21179, CHECK AMT. <u>¹⁹ 260.00</u>
CREDIT CARD	2127,2128,2129	

ACTION	NUMBER	FEE	TOTAL DUE
APPLICATION FOR PERMIT TO APPROPRIATE 33 (A & R)			
PERMIT TO APPROPRIATE 33 (A & R)			
CLAIM FOR STOCKPOND APPLICATION 38			
STATEMENT OF CLAIM OF RIGHT 36			
CERTIFICATE OF WATER RIGHT 33 (A, R, & BB)			
STOCKPOND WATER RIGHT CERTIFICATE 38			
APPLICATION FOR T/S 33 (A, R, & BB), 36			
ASSIGNMENT - APPLIC FOR PERMIT 33 (A & R)			
ASSIGNMENT - PERMIT TO APPROP 33 (A & R)	3	10.00	30.00
ASSIGNMENT - CERTIFICATE OF WATER RIGHT 33 (A & R)			
ASSIGNMENT - STATEMENT OF CLAIM OF RIGHT 36	18	10.00	180.00
ASSIGNMENT - CLAIM FOR STOCKPOND WATER RIGHT 38			
ASSIGNMENT -STOCKPOND WATER RIGHT CERTIFICATE 38			

REFUND DUE: \$

ANSWERED 0 ~ 2005

AMOUNT UNDERPAID: \$

ADDITIONAL REMARKS: 5- change of well authorities

ORIGINAL DOCUMENT IS PRINTED ON CHEMICAL REACTIVE PAPER & HAS A MICROPRINTED BORDER



First American Title Insurance Company National Commercial Services 4801 E. Washington Street, S-110 Phoenix, AZ 85034 (602) 685-7560 PR. NATLAC Ofc. 771

Bank One Arizona, N.A. - Commercial Client Services 201 N Cental Avenue 21st Floor Phoenix AZ 85004 77120033



.

91-2/1221

FILE NO. NCS-154052-PHX1



Re:

DOLLARS

\$*****260.00

Escrow Trust Account Void After 180 Davs

to the Order Of

Arizona Department of Water Resources

DIG-13)8BBC

Arizona Dep				•			
Groundwater P.O. Box 458	Partment of Water Resources r Management Support Section 8 • Phoenix, Arizona 85001-0458 70 • (800) 352-8488 az.gov	Re	equest to) Chang	e Weli Iı	nformati	on
 You <u>must</u> include with > check or money of 	prior to completing form in black or b h your Notice: order for any required fee(s) A.C. R12-15-151(B)(4)(a), A.R.S. § 4				WELL 55 -	REGISTRATI	
** PLEASE PRINT CLEARL	.Y **	TV (-,			<u> </u>		
FULL NAME OF COMPANY, ORGA			TION ADDRES	S (IF ANY)			
MAILING ADDRESS		TÖWNSHIP (IVS) 5 S	RANGE (E/W)	8 8	160 ACRE NW 1/4	40 ACRE NW4	10 ACRE SW 1/4
CITY / STATE / ZIP CODE		LATITUDE ° Degrees	' Minutes	"N Seconds		, Minutes	w Seconds
CONTACT PERSON NAME AND T			SESSOR'S PAI			PARCEL	
TELEPHONE NUMBER	FAX		HERE WELL IS PINAL	LOCATED		l	
If drilling or abandoning drilling firm <u>prior to</u> the o	a well, the Department must receive the	lis request ar		horization	 Sector and the sector of the se		10 FEE
	commencement of well drilling or abancementation	NextWol		one (etc			
FULL NAME OF COMPANY, ORGA	ontractor and solar the	NextWol	OF COMPANY,	one (etc	ion, or indi		
FULL NAME OF COMPANY, ORGA	ontractor and solar the	FULL NAME	OF COMPANY,	one (etc	ion, or indi	VIDUAL	
FULL NAME OF COMPANY, ORGA DWR LICENSE NUMBER TELEPHONE NUMBER SECTION OF STATEMEN If this change pertains t PREVIOUS WOIL OWNER	FAX TOESCHANGE OF WELL OWNED to more than one well and the names an	FULL NAME FULL NAME DWR LICENS TELEPHONE SHIP (SHIP) 9 the same, Nov Wal FULL NAME	OF COMPANY, SE NUMBER NUMBER NUMBER OF COMPANY, OF COMPANY, E SEE NA	ORGANIZAT	ROC LICENS FAX FAX	VIDUAL SE CATEGORY	
FULL NAME OF COMPANY, ORGA DWR LICENSE NUMBER TELEPHONE NUMBER SECTION OF STATEMEN If this change pertains t Provide Woll Owner FULL NAME OF COMPANY, ORGA DUNN RANCHES MAILING ADDRESS 55175 DRY JUNCTION CITY / STATE / ZIP CODE	FAX FAX FAX TOF CHANGE OF WELLOW/NEI to more than one well and the names an ANIZATION, OR INDIVIDUAL	FULL NAME FULL NAME DWR LICENS TELEPHONE SHIP (1) B the same, FULL NAME FULL NAME FULL NAME FULL NAME TALEAS MAILING ADI 1818 E. CITY / STATE	OF COMPANY, SE NUMBER NUMBER ONLY ONE ST ONLY ONE ST OF COMPANY, E SEE NA DRESS . BASELL E7 ZIP CODE	ORGANIZAT ORGANIZAT O fee is rec ORGANIZAT ME BELC NE ROAD	ROC LICENS FAX UIRED.	VIDUAL SE CATEGORY	
FULL NAME OF COMPANY, ORGA DWR LICENSE NUMBER TELEPHONE NUMBER SECTION OF STATEMEN If this change pertains t POVIOUS VIEW OWNER FULL NAME OF COMPANY, ORGA DUNN RANCHES MAILING ADDRESS 55175 DRY JUNCTION	FAX FAX FAX TOF CHANGE OF WELL OWNER to more than one well and the names an ANIZATION, OR INDIVIDUAL N RD., PO BOX 302 5237	FULL NAME FULL NAME DWR LICENS TELEPHONE SHIP (50) TELEPHONE TELEASE MAILING ADI 1818 E. CITY / STATE MESA, /	OF COMPANY, SE NUMBER NUMBER NUMBER ONLY ON ST OF COMPANY, E SEE NA OF COMPANY, E SEE NA DRESS BASELI E ZIP CODE AR 1 Z ONA ERSON NAME	ORGANIZAT ORGANIZAT ORGANIZAT ME BELC NE ROAE 85024	ROC LICENS FAX UIRED.	VIDUAL SE CATEGORY	
FULL NAME OF COMPANY, ORGA DWR LICENSE NUMBER TELEPHONE NUMBER SECTION OF STATEMEN If this change pertains t PRAVIOLS VIII OWNER FULL NAME OF COMPANY, ORGA DUNN RANCHES MAILING ADDRESS 55175 DRY JUNCTION CITY/STATE/ZIP CODE KEARNY, ARIZONA 85 CONTACT PERSON NAME AND T	FAX FAX FAX TOF CHANGE OF WELL OWNER to more than one well and the names an ANIZATION, OR INDIVIDUAL N RD., PO BOX 302 5237	FULL NAME FULL NAME DWR LICENS TELEPHONE SHIP Of the same, FULL NAME *PLEASE MAILING ADI 1818 E. CITY / STATE MESA, A CONTACT P	OF COMPANY, SE NUMBER NUMBER ONLY ONE \$1 OF COMPANY, E SEE NA ORESS . BASELI E7ZIP CODE ARIZONA ERSON NAME DRRIS . NUMBER	ORGANIZAT ORGANIZAT ORGANIZAT ME BELC NE ROAE 85024	ROC LICENS FAX UIRED.	VIDUAL SE CATEGORY	
FULL NAME OF COMPANY, ORGA DWR LICENSE NUMBER TELEPHONE NUMBER If this change pertains t PREVIOUS WOLLOWIES FULL NAME OF COMPANY, ORGA DUNN RANCHES MAILING ADDRESS 55175 DRY JUNCTION CITY / STATE / ZIP CODE KEARNY, AR IZONA 85 CONTACT PERSON NAME AND T BILL DUNN TELEPHONE NUMBER 520-363-5665	FAX FAX FAX TOFACHANGE OF WELL DW/NE to more than one well and the names ar ANIZATION, OR INDIVIDUAL N RD., PO BOX 302 5237 ITLE FAX FAX	FULL NAME FULL NAME DWR LICENS TELEPHONE SHIP (C) FULL NAME * PLEASI MAILING ADI 1818 E CITY / STATE MESA, A CONTACT PI KEMP MC TELEPHONE 480-525	OF COMPANY, SE NUMBER NUMBER NUMBER OF COMPANY, E SEE NA DRESS BASELI E SEE NA DRESS BAS	ORGANIZAT ORGANIZAT O fee is rec ORGANIZAT ME BELC NE ROAD 85024 AND TITLE			10 FEE
FULL NAME OF COMPANY, ORGA DWR LICENSE NUMBER TELEPHONE NUMBER If this change pertains t Provide Woll/Owner FULL NAME OF COMPANY, ORGA DUNN RANCHES MAILING ADDRESS 55175 DRY JUNCTION CITY/STATE/ZIP CODE KEARNY, ARIZONA 85 CONTACT PERSON NAME AND T BILL DUNN TELEPHONE NUMBER 520-363-5665	FAX FAX FAX TOFECHANGE OF WELL DIWNE to more than one well and the names and ANIZATION, OR INDIVIDUAL N RD., PO BOX 302 5237 TITLE FAX	FULL NAME FULL NAME DWR LICENS TELEPHONE SHIP (C) FULL NAME * PLEASI MAILING ADI 1818 E CITY / STATE MESA, A CONTACT PI KEMP MC TELEPHONE 480-525	OF COMPANY, SE NUMBER NUMBER NUMBER OF COMPANY, E SEE NA DRESS BASELI E SEE NA DRESS BAS	ORGANIZAT ORGANIZAT O fee is rec ORGANIZAT ME BELC NE ROAD 85024 AND TITLE			10 FEE
FULL NAME OF COMPANY, ORGA DWR LICENSE NUMBER TELEPHONE NUMBER If this change pertains t Provide Woll Owner Full NAME OF COMPANY, ORGA DUNN RANCHES MAILING ADDRESS 55175 DRY JUNCTION CITY/STATE/ZIP CODE KEARNY, AR IZONA 85 CONTACT PERSON NAME AND T BILL DUNN TELEPHONE NUMBER 520-363-5665	FAX FAX FAX TOFACHANGE OF WELL DW/NE to more than one well and the names ar ANIZATION, OR INDIVIDUAL N RD., PO BOX 302 5237 ITLE FAX FAX	FULL NAME FULL NAME DWR LICENS TELEPHONE SHIP (C) FULL NAME * PLEASI MAILING ADI 1818 E CITY / STATE MESA, A CONTACT PI KEMP MC TELEPHONE 480-525	OF COMPANY, SE NUMBER NUMBER NUMBER OF COMPANY, E SEE NA DRESS BASELI E SEE NA DRESS BAS	ORGANIZAT ORGANIZAT O fee is rec ORGANIZAT ME BELC NE ROAD 85024 AND TITLE RE RE AND TITLE			TO FEE UST DE filed.

• -

•

William A. Dunn (Seller) DWR 55-71A (REVISED 03/2003) Page 1 of 1 * KEMP R. AND JUDITH ANN MORRIS TRUSTEES OF THE KEMP/R. & JUDITH ANN MORRIS FAMILY TRUST U/A/D NOVEMBER 13, 1991

.

	The line .		-1	0
,	· ·		Falls	CANYON
				1.
	DEPARTMENT OF WATER RESOUR	RCES		
`	99 EAST VIRGINIA AVENUE			· · .
	PHOENIX, ARIZONA 85004		are Car	
			Ϋ́,	11.0
	REGISTRATION OF EXISTING	WFILS	X	
			×	- مندلقا الله
	READ INSTRUCTIONS ON BACK OF THIS FORM B	EFORE CON	IPLETING	
	PRINT OR TYPE - FILE IN DUPL	.ICATE		
		N.		118
		FOR OF	FICE USE O	
		Ì		
		STRATION NO.		
FV		NO. D(5-	13) 81	DIC
	(EMPT WELL (NO CHARGE)	9-19-	<u>82 at</u>	
NU	DN-EXEMPT WELL - \$10.00	(==)		(
	Name of Registrant?			
	DUNN FANCLES	/·		
	(Address) (Cfrv)	<u> </u>	aka	<u> 85まう7</u> (Zip)
	T"	(ətatı	c/	ري الالك
•	File and/or Control Number under previous groundwater law:			
	<u></u>		_	
	(File Number) (Control Number)			
	a. The well is located within the <u>5014</u> NW4 NW	4, Section	8	
	$\frac{1}{2}$			
•				
ł.	of Township <u>755</u> N/S, Range $\mathbb{R}/3\mathbb{Z}$			
-	of Township <u>755 N/S</u> , Range <u>R13E</u> County of <u>PNR</u> .	<u>Ε/W</u> ,	G & SRI	B & M, in the
-	of Township <u>755</u> N/S, Range <u>R13E</u> County of <u>PDR</u> . b. If in a subdivision: Name of subdivision	<u>Ε/W</u> ,	G & SRI	B & M, in the
-	of Township <u>755 N/S</u> , Range <u>R13E</u> County of <u>PNR</u> .	<u>Ε/W</u> ,	G & SRI	B & M, in the
-	of Township <u>TSS</u> <u>N/S</u> , Range <u>R13E</u> County of <u>Pink</u> . b. If in a subdivision: Name of subdivision Lot No, Address	<u>Ε/W</u> ,	G & SRI	B & M, in the
-	of Township <u>TSS N/S</u> , Range <u>R13E</u> County of <u>PiNR</u> . b. If in a subdivision: Name of subdivision <u>Lot No.</u> , Address <u>International Use(s) of water</u> (Examples: irrigation - stockwater	<u>Ε/W</u> ,	G & SRI	B & M, in the
-	of Township <u>TSS</u> <u>N/S</u> , Range <u>R13E</u> County of <u>Pink</u> . b. If in a subdivision: Name of subdivision Lot No, Address	<u>Ε/W</u> ,	G & SRI	B & M, in the
-	of Township <u>T55 N/S</u> , Range <u>R13E</u> County of <u>Pive</u> b. If in a subdivision: Name of subdivision <u>Lot No.</u> , Address <u>N/S</u> , Range <u>R13E</u> The principal use(s) of water (Examples: irrigation - stockwate <i>Toecwaled</i>	E/W,	G & SRI	B & M, in the
-	of Township TSS N/S, Range R13E County of Rive/ . b. If in a subdivision: Name of subdivision	<u>E/W</u> ,	G & SRI	B & M, in the
	of Township TSS N/S, Range R13E County of Rink . b. If in a subdivision: Name of subdivision . Lot No. . , Address The principal use(s) of water (Examples: irrigation - stockwate) Stock . If for irrigation use, number of acres irrigated from well Owner of land on which well is flocated. If same as Item 1, che	<u>E/W</u> ,	G & SRI	B & M, in the
	of Township TSS N/S, Range R13E County of Rive/ . b. If in a subdivision: Name of subdivision	<u>E/W</u> ,	G & SRI	B & M, in the
	of Township TSS N/S, Range R13E County of Rink . b. If in a subdivision: Name of subdivision . Lot No. . , Address The principal use(s) of water (Examples: irrigation - stockwate) Stock . If for irrigation use, number of acres irrigated from well Owner of land on which well is flocated. If same as Item 1, che	<u>E/W</u> ,	G & SRI	B & M, in the
	of Township <u>T55 N/S</u> , Range <u>R13E</u> County of <u>Piuk</u> . b. If in a subdivision: Name of subdivision <u>Lot No.</u> , Address <u>Stockwaled</u> The principal use(s) of water (Examples: irrigation - stockwater <u>Stockwaled</u> If for irrigation use, number of acres irrigated from well <u>Stockwaled</u> If for irrigation use, number of acres irrigated from well <u>Converted</u> Owner of land on which well is located. If same as Item 1, che <u>Andes Hord FMacy L. Dunn</u>	E/W,	G & SRI	B & M, in the
•	of Township <u>T55 N/S</u> , Range <u>R13E</u> County of <u>PiNA</u> . b. If in a subdivision: Name of subdivision <u>Lot No.</u> , Address <u>Pinal</u> The principal use(s) of water (Examples: irrigation - stockwate <u>STUCKWARE</u> If for irrigation use, number of acres irrigated from well <u>Pinal</u> Owner of land on which well is located. If same as Item 1, che <u>Ances H & Macy L.</u> <u>UUN</u> <u>Construction</u> <u>Construction</u> <u>Construction</u> <u>Construction</u> <u>Construction</u> <u>Construction</u> <u>Construction</u> <u>Construction</u> <u>Construction</u> <u>Construction</u> <u>Construction</u> <u>Construction</u> <u>Construction</u> <u>Construction</u> <u>Construction</u> <u>Construction</u> <u>Construction</u> <u>Construction</u> <u>Construction</u> <u>Construction</u> <u>Construction</u> <u>Construction</u> <u>Construction</u> <u>Construction</u> <u>Construction</u> <u>Construction</u> <u>Construction</u> <u>Construction</u> <u>Construction</u> <u>Construction</u> <u>Construction</u> <u>Construction</u> <u>Construction</u> <u>Construction</u> <u>Construction</u> <u>Construction</u> <u>Construction</u> <u>Construction</u> <u>Construction</u> <u>Construction</u> <u>Construction</u> <u>Construction</u> <u>Construction</u> <u>Construction</u> <u>Construction</u> <u>Construction</u> <u>Construction</u> <u>Construction</u> <u>Construction</u> <u>Construction</u> <u>Construction</u> <u>Construction</u> <u>Construction</u> <u>Construction</u> <u>Construction</u> <u>Construction</u> <u>Construction</u> <u>Construction</u> <u>Construction</u> <u>Construction</u> <u>Construction</u> <u>Construction</u> <u>Construction</u> <u>Construction</u> <u>Construction</u> <u>Construction</u> <u>Construction</u> <u>Construction</u> <u>Construction</u> <u>Construction</u> <u>Construction</u> <u>Construction</u> <u>Construction</u> <u>Construction</u> <u>Construction</u> <u>Construction</u> <u>Construction</u> <u>Construction</u> <u>Construction</u> <u>Construction</u> <u>Construction</u> <u>Construction</u> <u>Construction</u> <u>Construction</u> <u>Construction</u> <u>Construction</u> <u>Construction</u> <u>Construction</u> <u>Construction</u> <u>Construction</u> <u>Construction</u> <u>Construction</u> <u>Construction</u> <u>Construction</u> <u>Construction</u> <u>Construction</u> <u>Construction</u> <u>Construction</u> <u>Construction</u> <u>Construction</u> <u>Construction</u> <u>Construction</u> <u>Construction</u> <u>Construction</u> <u>Construction</u> <u></u>	E/W, er - domestic eck this box	G & SRI	B & M, in the
	of Township <u>T55 N/S</u> , Range <u>R13E</u> County of <u>PiNA</u> . b. If in a subdivision: Name of subdivision <u>Lot No.</u> , Address <u>Standard</u> The principal use(s) of water (Examples: irrigation - stockwate <u>Stockwater</u> If for irrigation use, number of acres irrigated from well <u>Stockwater</u> Owner of land on which well is located. If same as Item 1, che <u>Anles H F MACH</u> <u>Lown</u> <u>Construction</u> <u>Construction</u> <u>Construction</u> <u>Construction</u> <u>Construction</u> <u>Construction</u> <u>Construction</u> <u>Construction</u> <u>Construction</u> <u>Construction</u> <u>Construction</u> <u>Construction</u> <u>Construction</u> <u>Construction</u> <u>Construction</u> <u>Construction</u> <u>Construction</u> <u>Construction</u> <u>Construction</u> <u>Construction</u> <u>Construction</u> <u>Construction</u> <u>Construction</u> <u>Construction</u> <u>Construction</u> <u>Construction</u> <u>Construction</u> <u>Construction</u> <u>Construction</u> <u>Construction</u> <u>Construction</u> <u>Construction</u> <u>Construction</u> <u>Construction</u> <u>Construction</u> <u>Construction</u> <u>Construction</u> <u>Construction</u> <u>Construction</u> <u>Construction</u> <u>Construction</u> <u>Construction</u> <u>Construction</u> <u>Construction</u> <u>Construction</u> <u>Construction</u> <u>Construction</u> <u>Construction</u> <u>Construction</u> <u>Construction</u> <u>Construction</u> <u>Construction</u> <u>Construction</u> <u>Construction</u> <u>Construction</u> <u>Construction</u> <u>Construction</u> <u>Construction</u> <u>Construction</u> <u>Construction</u> <u>Construction</u> <u>Construction</u> <u>Construction</u> <u>Construction</u> <u>Construction</u> <u>Construction</u> <u>Construction</u> <u>Construction</u> <u>Construction</u> <u>Construction</u> <u>Construction</u> <u>Construction</u> <u>Construction</u> <u>Construction</u> <u>Construction</u> <u>Construction</u> <u>Construction</u> <u>Construction</u> <u>Construction</u> <u>Construction</u> <u>Construction</u> <u>Construction</u> <u>Construction</u> <u>Construction</u> <u>Construction</u> <u>Construction</u> <u>Construction</u> <u>Construction</u> <u>Construction</u> <u>Construction</u> <u>Construction</u> <u>Construction</u> <u>Construction</u> <u>Construction</u> <u>Construction</u> <u>Construction</u> <u>Construction</u> <u>Construction</u> <u>Construction</u> <u>Construction</u> <u>Construction</u> <u>Construction</u> <u>Construction</u> <u>Construction</u> <u>Construct</u>	E/W, er - domestic eck this box	G & SRI	B & M, in the
	of Township <u>T55 N/S</u> , Range <u>R13E</u> County of <u>PiNA</u> . b. If in a subdivision: Name of subdivision <u>Lot No.</u> , Address <u>Standard</u> The principal use(s) of water (Examples: irrigation - stockwate <u>Stockwaleo</u> If for irrigation use, number of acres irrigated from well <u>Stockwaleo</u> If for irrigation use, number of acres irrigated from well <u>Stockwaleo</u> If for irrigation use, number of acres irrigated from well <u>Number</u> 0 Owner of land on which well is located. If same as Item 1, che <u>Andes Ho & Macy A. Dunn</u> <u>Co95 C. Awc 95</u> (City) Well data (If data not available, write N/A) a. Depth of Well <u>200</u>	E/W, er - domestic eck this box	G & SRI	B & M, in the
	of Township <u>T55 N/S</u> , Range <u>R13E</u> County of <u>PiNA</u> . b. If in a subdivision: Name of subdivision <u>Lot No.</u> , Address <u>Pinal</u> The principal use(s) of water (Examples: irrigation - stockwate <u>D7000 water</u> (Examples: irrigation - stockwater <u>D7000 water</u> (is difference - stockwater) <u>D7000 water</u> (City) Well data (If data not available, write N/A) a. Depth of Well <u>2000</u> f b. Diameter of casing <u>2000</u>	E/W, er - domestic	G & SRI	B & M, in the
•	of Township <u>T55</u> N/S, Range <u>R13E</u> County of <u>PiNA</u> . b. If in a subdivision: Name of subdivision <u>Lot No.</u> , Address <u>PiNA</u> . The principal use(s) of water (Examples: irrigation - stockwate \overline{DDC} (\overline{DA} (\overline{C}) If for irrigation use, number of acres irrigated from well <u>DDC</u> (\overline{DA} (\overline{C}) Owner of land on which well is located. If same as Item 1, che <u>Ances Hot FMAR</u> <u>L. DUND</u> <u>COP5</u> <u>C. How</u> 95 (Address) Well data (If data not available, write N/A) a. Depth of Well <u>200</u> b. Diameter of casing <u>R</u> ² c. Depth of casing <u>123</u> ¹	E/W, er - domestic eck this box	G & SRI	B & M, in the
•	of Township <u>T55 N/S</u> , Range <u>R13E</u> County of <u>PiNA</u> . b. If in a subdivision: Name of subdivision <u>Lot No.</u> , Address <u>County of No.</u> , Address <u>Pinal use(s) of water</u> (Examples: irrigation - stockwater <u>Stockwaleo</u> If for irrigation use, number of acres irrigated from well <u>Stockwaleo</u> If for irrigation use, number of acres irrigated from well <u>Stockwaleo</u> If for irrigation use, number of acres irrigated from well <u>Counter</u> <u>Owner of land on which well is located. If same as Item 1, che</u> <u>Anles Hoff Maley K. Durne</u> <u>Counter of Landon available, write N/A</u>) a. Depth of Well <u>200'</u> b. Diameter of casing <u>R''</u> c. Depth of casing <u>Stocepipe</u>	E/W, er - domestic	G & SRI	B & M, in the
	of Township <u>T55 N/S</u> , Range <u>R13E</u> County of <u>Piuk</u> . b. If in a subdivision: Name of subdivision <u>Lot No.</u> , Address <u>Count</u> , <u>Count</u>	E/W, er - domestic eck this box (Stat feet inches feet	G & SRI	B & M, in the
	of Township <u>T55 N/S</u> , Range <u>R13E</u> County of <u>PiNA</u>	E/W, er - domestic eck this box <u>deiz</u> (Stat feet inches feet , gallons per n	G & SRI	B & M, in the
	of Township <u>T55 N/S</u> , Range <u>R13E</u> County of <u>PiNA</u>	E/W, er - domestic eck this box <u>deiz</u> (Stat feet inches feet , gallons per n	G & SRI	B & M, in the
•	of Township <u>T55 N/S</u> , Range <u>R13E</u> County of <u>Piuk</u> . b. If in a subdivision: Name of subdivision <u>Lot No.</u> , Address <u>Count</u> , <u>Count</u>	E/W, er - domestic eck this box <u>deiz</u> (Stat feet inches feet , gallons per n	G & SRI	B & M, in the
•	of Township $\underline{T55}$ N/S, Range $\underline{R/3E}$ County of $\underline{P_{IUA}}$. b. If in a subdivision: Name of subdivision $$ Lot No. $$, Address $$ The principal use(s) of water (Examples: irrigation - stockwate $\underline{D_{UC}}$ $\underline{D_{UA}}$ \underline{C} If for irrigation use, number of acres irrigated from well $$ Owner of land on which well is located. If same as Item 1, che \underline{Anles} \underline{H} \underline{F} $\underline{M_{ACH}}$ \underline{K} . $\underline{D_{UUR}}$ $\underline{CG95}$ \underline{C} . \underline{Auc} $\underline{95}$ \underline{C} \underline{Curr} (City) Well data (If data not available, write N/A) a. Depth of Well $\underline{200'}$ b. Diameter of casing $\underline{R''}$ c. Depth of casing $\underline{J23'}$ d. Type of casing $\underline{J23'}$ f. Depth to water $\underline{C'}$ \underline{Con} \underline{C} $$	E/W, er - domestic eck this box <u>deiz</u> (Stet feet inches feet gallons per n feet below la	G & SRI	B & M, in the
•	of TownshipS SN/S, RangeR13 E County ofN/A b. If in a subdivision: Name of subdivision Lot No, Address The principal use(s) of water (Examples: irrigation - stockwate If for irrigation use, number of acres irrigated from well Owner of land on which well is located. If same as Item 1, che (Address) (Address) Well data (If data not available, write N/A) a. Depth of Well Depth of casing (City) d. Type of casing f. Depth to water g. Date well completed (Month) The place(s) of use of water. If same as Item 3, check this box	E/W, Er - domestic eck this box (Ster feet inches feet gallons per n feet below la x □.	G & SRI	B & M, in the
•	of TownshipS SN/S, RangeR_13 E County ofN/S, RangeR_13 E County ofN/S, RangeR_13 E b. If in a subdivision: Name of subdivision Lot No, Address The principal use(s) of water (Examples: irrigation - stockwater 	E/W, er - domestic eck this box eck this box <u>Acit</u> (Stat feet inches feet gallons per n feet below la x □.	G & SRI	B & M, in the
· · · · · · · · · · · · · · · · · · ·	of TownshipS SN/S, RangeR13 E County ofN/A b. If in a subdivision: Name of subdivision Lot No, Address The principal use(s) of water (Examples: irrigation - stockwate If for irrigation use, number of acres irrigated from well Owner of land on which well is located. If same as Item 1, che (Address) (Address) Well data (If data not available, write N/A) a. Depth of Well Depth of casing (City) d. Type of casing f. Depth to water g. Date well completed (Month) The place(s) of use of water. If same as Item 3, check this box	E/W, er - domestic eck this box eck this box <u>Acit</u> (Stat feet inches feet gallons per n feet below la x □.	G & SRI	B & M, in the
i.	of Township <u>T55 N/S</u> , Range <u>R13E</u> County of <u>R104</u> . b. If in a subdivision: Name of subdivision <u>Lot No.</u> , Address <u>The principal use(s) of water</u> (Examples: irrigation - stockwate The principal use(s) of water (Examples: irrigation - stockwater) If for irrigation use, number of acres irrigated from well D0060000000000000000000000000000000000	E/W, er - domestic eck this box eck this box <u>Acit</u> (Stat feet inches feet gallons per n feet below la x □.	G & SRI	B & M, in the
•	of Township <u>TSSN/S</u> , Range <u>R13 E</u> County of <u>R104</u> . b. If in a subdivision: Name of subdivision <u>Lot No.</u> , Address <u>The principal use(s) of water</u> (Examples: irrigation - stockwate The principal use(s) of water (Examples: irrigation - stockwate) If for irrigation use, number of acres irrigated from well D00000000000000000000000000000000000	E E/W, Er - domestic eck this box $Acit (Stat feet inches feet , gallons per n feet below la . x \square.$	G & SRI	B & M, in the
-	of Township <u>TSSN/S</u> , Range <u>R13 E</u> County of <u>R104</u> . b. If in a subdivision: Name of subdivision <u>Lot No.</u> , Address <u>The principal use(s) of water</u> (Examples: irrigation - stockwate The principal use(s) of water (Examples: irrigation - stockwate) If for irrigation use, number of acres irrigated from well D00000000000000000000000000000000000	E E/W, Er - domestic eck this box $Acit (Stat feet inches feet , gallons per n feet below la . x \square.$	G & SRI	B & M, in the
	of Township <u>T55 N/S</u> , Range <u>R13E</u> County of <u>R104</u> . b. If in a subdivision: Name of subdivision <u>Lot No.</u> , Address <u>The principal use(s) of water</u> (Examples: irrigation - stockwate The principal use(s) of water (Examples: irrigation - stockwater) If for irrigation use, number of acres irrigated from well D0060000000000000000000000000000000000	E E/W, Er - domestic eck this box $Acit (Stat feet inches feet , gallons per n feet below la . x \square.$	G & SRI	B & M, in the

•

INSTRUCTIONS FOR COMPLETING REGISTRATION FORM

General Instructions

- A person who owns an "Existing Well" shall register the well, pursuant to A.R.S. 45-593, by filing this form in <u>duplicate</u> with the Department of Water Resources not later than midnight June 14, 1982. The form must be completed and signed. Failure to do so will constitute a violation of A.R.S. 45-593, and may subject the well owner to injunction and/or civil penalties, pursuant to A.R.S. Title 45, Article 12.
- 2. An "Existing Well" means, (1) a well which was drilled on or before June 12, 1980 and which is not abandoned or sealed, or (2) a well which was not completed on or before June 12, 1980, but for which a Notice of Intention to Drill was on file with the Arizona Water Commission on or before June 12, 1980.
- 3. No registration fee is required for Exempt Wells. A \$10.00 registration fee must accompany registration forms for all Non-Exempt Wells.
- 4. An "Exempt Well" means a well having a pump with a maximum capacity of not more than 35 gallons per minute which is used to withdraw groundwater. An Exempt Well may include the non-commercial irrigation of not more than 1 acre of land.
- 5. A "Non-Exempt Well" means a well that is not an "Exempt Well".

INSTRUCTIONS FOR REGISTRATION QUESTIONS

- The Registrant must be the owner of the well and may be an individual, public or private corporation, company, partnership, firm, association, society, estate, trust, any other private organization or enterprise, the United States, any state, territory or country or a governmental entity, political subdivision or municipal corporation organized under or subject to the constitution and laws of this State.
- 2. If you own an existing irrigation well drilled at any time, or any other type of well drilled on or after June 20, 1968, you should have an assigned control and/or file number. Write these numbers in item 2. If you do not know the number, please explain the reason on the form or on an attached sheet.
- 3. a. Fill in the Section, Township and Range in all cases if it is available.
 - b. If the well is in a subdivision and you have this information, give the subdivision name, Lot Number, and Address.
- 4. Show all purposes for which the water is used.
- 5. If the well is used for irrigation, give the number of acres irrigated in 1980 from the well.
- 6. If the owner of the land is an individual, give the last name, first name, middle initial. In the owner of the land is a corporation, partnership, firm, etc., fill in the appropriate title.
- 7. Complete the section on Well Data with the most accurate information available to you. If the data is not available, write N/A in the blanks.
- 8. Give the legal description of the place of use of the water. If place of use is in a subdivision and legal description is not available, give the subdivision name, Lot Number and/or address on the blank line.
- 9. The person in whose name a well is registered shall notify the Department of any change in ownership and shall keep all information on the registration record current and accurate. A form entitled "Change of Well Information/Ownership" is available for this purpose. A blank form will be furnished with the returned duplicate copy of the registration form.



Appendix C

Photographs of Field-verified Springs in the Peg Leg Area



PHOTO 1. Spring at Donnelly Ranch



PHOTO 2. Close up of spring at Donnelly Ranch



PHOTO 3. Dry spring below Grayback Mountain




PHOTO 4. Close up of spring below Grayback Mountain