Forest Service Home

About the Agency

Contact the National Office

Search

Go

o Site Map

Tonto National Forest

- ▶ Home
- ▶ Special Places
- → Recreation
- Bicycling
- Camping & Cabins
- Climbing
- Fishing
- Hiking
- Horse Riding & Camping
- Hunting
- Nature Viewing
- OHV Riding & Camping
- Outdoor Learning
- Picnicking
- Scenic Driving
- Water Activities
- Other Activities
- ▶ Alerts & Notices
- Passes & Permits
- ▶ Maps & Publications
- Land & Resources Management
- **▶** Learning Center
- **▶** Working Together
- ▶ About the Forest
- News & Events

Contact Information

Tonto National Forest Supervisor's Office 2324 E. McDowell Rd. Phoenix, Arizona 85006 (602) 225-5200

Phoenix Interagency Fire Center 6335 S. Downwind Circle Suite 101 Mesa, AZ 85212 (480) 457-1551 Website

Cave Creek Ranger District 40202 N. Cave Creek Rd. Scottsdale, AZ 85262 (480) 595-3300

LOST Trail

This Legends of Superior Trail connects the historic mining town of Superior with the Arizona Trail, 6 miles to the west. Along the way it passes through the high Sonoran Desert, the remains of the abandoned town of Pinal, and the riparian forest along Queen Creek, all while under the gaze of the majestic Picketpost Mountain to the south and Apache Leap to the east. Along the way you will find numbered stations on posts where you can use this brochure to learn more about the history and environment of this uniquely beautiful area.



Fire Information

Areas & Activities

⊞ Find An Area

At a Glance

Fees	No Fees
Closest Towns:	Superior, Globe

General Information

General Notes:

Click here for LOST Trail Brochure

Parking:

Directions:

1 mile west of Superior at Airport Trailhead

click here for map

Activities

Hiking

□ HIDE

Day Hiking

Globe Ranger District 7680 S. Six Shooter Canyon Rd. Globe, Arizona 85501 (928) 402-6200

Mesa Ranger District 5140 E. Ingram St. Mesa, Arizona 85205 (480) 610-3300

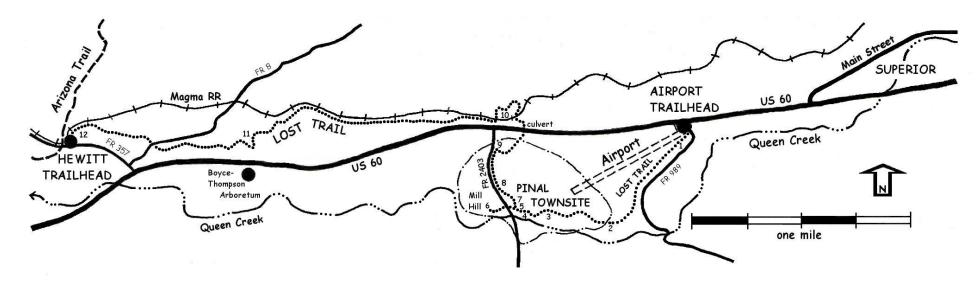
Payson Ranger District 1009 E. Hwy 260 Payson, Arizona 85541 (928) 474-7900

Pleasant Valley Ranger District P.O. Box 450, FR 63 Young, Arizona 85554 (928) 462-4300

Tonto Basin Ranger District 28079 N. Az Hwy 188 Roosevelt, Arizona 85545 (928) 467-3200

Contact Us

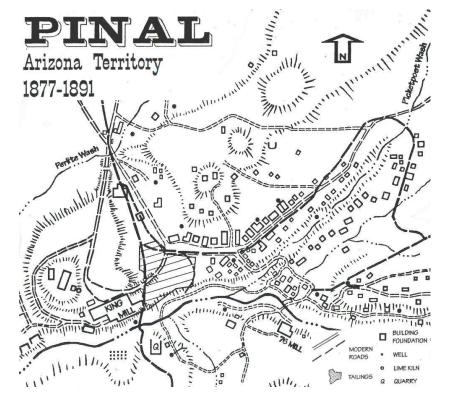
Plug-Ins | FOIA | Accessibility Statement | Privacy Policy | Important Notices | Information Quality



The Legends of Superior Trails: Pinal to the Arizona Trail

The Town of Pinal

In 1876 the Silver King mine was discovered in the mountains north of present day Superior. As the mine was developed and its production grew, a mill town called Picketpost was developed on the site of an old short-lived Army road construction camp along Queen Creek at one of the few places in the area with a reliable water supply. In 1878 its name was changed to Pinal and it began to grow. By the mid 1880s it boasted one of the largest stamp mills in the state and had an official population of over 800 people with all the attendant businesses and services needed for a town expecting to become a city - hotels, newspapers, banks, restaurants, breweries, saloons, dry goods and drug stores, shoe stores, blacksmiths, and tinsmiths. However, the silver market crashed, production at the mine plummeted, and the town was abandoned; the Post Office was closed in 1891. Some people moved over to the smaller town of Hastings a few miles away, where a larger deposit of copper allowed it to continue to develop and eventually become Superior.



This Legends of Superior Trail connects the historic mining town of Superior with the Arizona Trail, 6 miles to the west. Along the way it passes through the high Sonoran Desert, the remains of the abandoned town of Pinal, and the riparian forest along Queen Creek, all while under the gaze of the majestic Picketpost Mountain to the south and Apache Leap to the east. Along the way you will find numbered stations on posts where you can use this brochure to learn more about the history and environment of this uniquely beautiful area. Follow the signposts from the Airport or Hewitt trailheads and be sure to take plenty of water, wear sturdy shoes or boots, and watch for snakes

Interpretive Stations - East to West



- 1. Apache Leap: legends tell of a battle between the Apaches and a volunteer army unit high atop the cliffs overlooking Superior.
- 2. Queen Creek: water in the desert. Queen Creek attracted people from earliest time. Before the miners came in the 1870s, this area was home to the prehistoric Hohokam and later Apache and Yavapai Indians.
- 3. The Riparian Forest: Cottonwood and mesquite trees along Queen Creek provided food, fuel, and shade for Indians and miners alike.
- 4. Entering downtown Pinal; the trail climbs up onto the terrace through an area of melted adobe houses to emerge onto Main Street of the old town. Please do not disturb the ruins or steal the artifacts.
- 5. The Tailings Pile; center of town. This flat area was once the dump for waste material from the

silver mill. A trail to the west will take you up onto Mill Hill and Station 6. To the east are the remains of buildings from the commercial district of the Town.



6. Mill Hill. The remains of the mill are located on the terraced hillside below (these are not yet stabilized and should best be viewed from up

here). The top of the hill was where the administrative buildings were and where the 20 mule team wagons came to deliver ore from the Silver King mine.

- 7. The foundation here was the Pinal Hotel. Next to it were the mine office and the Wells Fargo. To the east along Main St. were the owner's house, the newspaper office, and several stores and saloons. The Post Office was across the street; no trace of it is left today.
- 8. Leaving downtown Pinal; the trail crosses the ore haul road here; south of the wash it climbs onto Mill Hill on a causeway. To the north it begins the long climb back to the mine.
- 9. Wagon tracks along the ore haul road cut by wagon wheels into the soft volcanic tuff.
- 10. The old Magma Railroad, built in 1923 for the mine in Superior.
- 11. Saguaros and Palo Verde trees dominate the local Sonoran Desert, home to deer, coyotes, rabbits, quail and other desert animals.




12. Picketpost Mountain, an ancient volcano and landmark for miles around.

For more information on this or the other Legends of Superior Trails, visit the Bob Jones Museum on Main St. and the Visitor Center at the Red Caboose on US 60 in Superior

LOST

The Legends Of Superior Trails



The Town of Pinal 1885

Pinal City and the Arizona Trail



A joint project of the Town of Superior, Tonto National Forest, AZ Trail Association, Superior Historical Society and Chamber of Commerce, AZ Game & Fish Department, Pinal County, Pinal Partnerships, Arizona State University, and Resolution Copper Company